

Due Diligence, Inc.

Architectural/Environmental/Seismic Consultants

CORPORATE OFFICE 4542 Ruffner Street Suite 330 San Diego, CA 92111

Phone: (858) 569-0211 dallen@aesdd.com bpresta@aesdd.com

Southern California Phone: (949) 363-0058 Fax: (949) 363-0059 swilliams@aesdd.com

Northern California Phone (707) 996-5529 Fax: (707) 996-5534 rsawyer@aesdd.com

Mountain States Phone/Fax: (303) 648-9897 Cell: (303) 506-0076 nfillmore@aesdd.com

MIDWEST REGION Phone: (847) 498-4780 Cell: (847) 284-4747 wpeden@aesdd.com

Northwest Region rdonnelly@aesdd.com Phone: (503) 296-0711 Fax: (503) 296-0712

Texas Region bmckenzie@aesdd.com Phone: (972) 754-0673 Fax: (972) 937-3096 May 4, 2021

Pacifica Investments, or their assigns c/o Mr. Oscar Graham 333 City Boulevard West, Suite 1700 Orange, CA 92688

Re: Phase I Environmental Site Assessment Raw Land Parcel SEC Cottonwood Avenue & Quincy Street Moreno Valley, California 92555 Project No. 21004025

Dear Mr. Graham:

In accordance with our accepted proposal, AES performed a walk-through survey of the above-referenced property on April 30, 2021. An electronic copy of the report is provided for your use. AES Due Diligence, Inc. is not affiliated with the client or any other parties to this transaction.

We appreciate the opportunity to provide consulting services to you. If you have any questions, please contact our Corporate Office at (858) 569-0211.

Very truly yours,

AES DUE DILIGENCE, INC.

Robert Presta, MBA, President Registered Environmental Assessor in the former EPA Program

RP:CT/lo Enclosures

PHASE I ENVIRONMENTAL SITE ASSESSMENT

Prepared for

Pacifica Investments, or their assigns



Phase I Environmental Site Assessment

Raw Land Parcel SEC Cottonwood Avenue & Quincy Street Moreno Valley, California 92555 May 4, 2021

Prepared by **AES Due Diligence, Inc.** Architectural/Environmental/Seismic Due Diligence Consultants 4542 Ruffner Street, Suite 330 San Diego, California 92111 (858) 569-0211 -Tel

AES Regional Offices

Midwest Region	Mountain States	Southern California
(847) 498-4780	(303) 648-9897	(949) 363-0058
Northwest Region	Texas Region	Northern California
(503) 296-0711	(972) 754-0673	(707) 996-5529

TABLE OF CONTENTS

EXECUTIVE SUMMARY

 II. OBJECTIVE AND SCOPE III. PROPERTY DESCRIPTION IV. SITE HISTORY	.9 12
IV. SITE HISTORY	12
V ENVIRONMENTAL SITE ASSESSMENT	15
	10
VI. DATABASE RECORDS REVIEW	18
VII. ASTM NON-SCOPE ITEMS	26
VIII. CONCLUSIONS	28
IX. INTERVIEWS	30
X. QUALIFICATIONS OF ENVIRONMENTAL PROFESSIONALS	31
ATTACHMENTS Site Plan Vicinity Map Site Photographs EDR Database Report City Directory Abstract Vapor Encroachment Screen Historic USGS Topographic Maps Aerial Photographs Assessor's Parcel Map Certificate of Insurance Letter of Engagement	

Professional Profiles

EXECUTIVE SUMMARY

Raw Land Parcel SEC Cottonwood Avenue & Quincy Street Moreno Valley, California 92555 Project No. 21004025

		ENVIRONMENTAL CONDITION IDENTIFIED			ASSESSMENT						
ISSUE	NONE	REC	BER	CREC	HREC	de mini mis	ACCEPTABLE	O&M	PHASE 2	PHASE 3	COST
Historic Use	X						X				
UST\AST	Χ						X				
Chemical Use, Storage or Disposal	X						X				
Waste Storage or Disposal	X						X				
PCBs	Χ						Χ				
Environmental Records Review	X						X				
REC on Adjoining Property	X						X				
Stains or Odors	Χ						X				
Solid Waste or Fill	X						X				
Septic Fields, Wells or Drywells	X						X				
Pits, Ponds, Lagoons	X						X				
Vapor Encroachment	X						X				
NON-SCOPE CONSIDERATIONS											
Asbestos	X						X				
Lead Based Paint	X						X				
Lead in Water	X						X				
Mold	X						X				
Wetlands	X						X				
Radon	Χ						X				

IDENTIFICATION

Subject Site:	Raw Land Parcel
Location:	SEC Cottonwood Avenue & Quincy Street Moreno Valley, California 92555
Observation Date:	April 30, 2021
Site Contact:	Mr. Oscar Graham (714)609-7257
Client:	Pacifica Investments, or their assigns
Reliance:	This Report is for the exclusive use of Pacifica Investments, or their assigns. No other party shall have the right to rely on any service provided by AES Due Diligence, Inc. without
	prior written consent.

Environmental Professional Statement

We declare that, to the best of our professional knowledge and belief, we meet the definition of Environmental Professional as defined in § 312.10 of 40 CFR 312. We have the specific qualifications based on education, training, and experience to assess a site of the nature, history, and setting of the subject site. We have developed and performed all appropriate inquiries in conformance with the standards and practices set forth in 40 CFR Part 312.

Prepared by:

Clay Tudor Environmental Professional

lung the son #

Reviewed by: Stephen J. Baker California Registered Geologist – California License # 4354

II OBJECTIVE AND SCOPE

Objective

The purpose of this Phase I Environmental Site Assessment is to identify recognized environmental conditions that may have an impact on the subject site, using readily available sources of information, interviews and field observations. It is our understanding the Client intends to acquire the site.

Procedures

This Assessment is a Phase I Environmental Site Assessment (ESA) for the improvements located at SEC Cottonwood Avenue & Quincy Street in Moreno Valley, California 92555, performed in general accordance with ASTM Designation E 1527-13, *Standard Practice for Environmental Site Assessments: Phase I Environmental Site Assessment Process* and following the Scope of Work outlined in AES Due Diligence, Inc.'s proposal. AES Due Diligence, Inc. (AES) conducted on-site observations on April 30, 2021, interviewed site operations personnel and observed adjacent properties. Environmental Data Resources, Inc. (EDR) conducted database searches following ASTM guidelines. Such searches are generally limited to a radius of one mile from the subject site. Additionally, ASTM Non-Scope items are addressed in this Assessment, including Asbestos, Lead-Based Paint, Radon Gas, Mold, Wetlands and Lead in Drinking Water. No testing was conducted for ASTM Non-Scope items.

Limitations

The purpose of the Phase I ESA of the site is to address the range of contaminants within the scope of the Comprehensive Environmental Response, Compensation and Liability Act (CERCLA) and petroleum products. If requested by the Client, certain non-scope business environmental risks are addressed in the Assessment. The Phase I ESA is intended to allow the Client to satisfy one of the requirements to qualify for the innocent landowner defense, contiguous property Owner or bonafide prospective purchaser limitations on CERCLA liability: i.e. the practice that constitutes "all appropriate inquiry into the previous ownership and uses of the property consistent with good commercial or customary practice" as defined in 42 USC § 9601(35)(B). The Phase I ESA does not address whether requirements in addition to appropriate inquiry were met in order to qualify for CERCLA's innocent landowner defense.

The objectives of the Phase I ESA are as follows:

- 1. Evaluate if recognized environmental conditions (REC), controlled recognized environmental conditions (CREC), historic recognized environmental conditions (HREC) or *de minimis* environmental conditions are present on the site.
- 2. Provide sufficient documentation of sources, records and resources utilized in conducting the Phase I ESA.

3. Prepare a professional opinion regarding the presence of RECs at the site.

Special Terms and Conditions

The Phase I ESA is intended to reduce, but not eliminate, uncertainty regarding the potential for recognized environmental conditions in connection with the site.

A Phase I ESA attempts to identify the environmental conditions of the site and vicinity. Environmental conditions and regulations are subject to change and re-interpretation. Current conditions or regulatory requirements should not be assumed to continue to represent conditions at some future time. This Assessment represents AES's professional judgments and opinions based on information presented in this Assessment and no warranty, either expressed or implied, are contained herein.

Limitations and Exceptions of Assessment

The surface conditions of the site were noted by visual observations or information obtained during interviews. No physical testing, soil/groundwater sampling or laboratory analysis was included unless otherwise noted in the Assessment.

The executive summary was prepared for the convenience of the users of this Assessment. This summary does not contain all the information presented in this Assessment and, therefore, the entire Assessment should be read to assure all pertinent information is transmitted.

AES performed the Phase I ESA of the site in substantial conformance with the scope and limitations of ASTM E 1527-13, Standard Practice for Environmental Site Assessments: *Phase I Environmental Site Assessment Process* unless otherwise noted in the Assessment. Certain environmental conditions may exist on a site that are beyond the scope of the Standard but may warrant consideration. Per the Standard, this environmental site assessment is presumed to be valid for a specific time limit as defined in ASTM Designation E-1527-13.

AES utilized the following methods to complete the reconnaissance of the site. AES observed the site and adjoining properties for indicators of existing or potential recognized environmental conditions. The site walkover consisted of walking the site boundary and several transects across the site. For a site with buildings, the accessible areas of the buildings were entered and observed. Please note that AES did not look under floors, above ceilings or inside walls. The adjoining properties were observed from the periphery of the site, if possible. The observations were documented with representative photographs.

The following limiting condition was encountered during the course of the Phase I ESA:

• The questionnaire was not returned.

However, this did not preclude AES from developing an opinion regarding the environmental condition of the site.

Documents

Our Assessment represents our professional experience and judgment, and a good faith effort to obtain all available information. Documents and data provided by the Client, its designated representatives, or other interested parties, and consulted in the preparation of this Assessment, have been reviewed and may be referenced herein, with the understanding that AES assumes no responsibility or liability for their accuracy or for the withholding by any of the involved parties of any assessments or other information that could affect the transaction.

Intended Use

AES Due Diligence, Inc. is not affiliated with the borrower or any other parties to this transaction. This Assessment is intended to be used in its entirety. No portion of it may be deleted or used out of context without the written consent of AES. The opinions and information contained in this Assessment are time sensitive and represent our evaluation of the environmental site conditions at the time the services were provided. This Assessment was prepared for a limited use involving a single transaction, as set forth herein, and may not be used for any other purpose without the written consent of AES.

Proprietary Information

Field data, field notes, and other data and documents assembled by AES to produce this Assessment represent the work product of AES's training, experience and professional skill. This information belongs to and remains the property of AES Due Diligence, Inc.

Definitions

ASTM defines a Recognized Environmental Condition (REC) as "the presence or likely presence of a hazardous substance or petroleum products in, on, or at a property: 1) due to release to the environment; 2) under conditions indicative of a release to the environment; or 3) under conditions that pose a material threat of a future release to the environment."

A Controlled Recognized Environmental Condition (CREC) is defined as "a recognized environmental condition resulting from a past release of hazardous substances or petroleum products that has been addressed to the satisfaction of the applicable regulatory authority (for example, as evidenced by the issuance of a no further action letter or equivalent, of meeting risk-based criteria established by regulatory authority), with hazardous substances or petroleum products allowed to remain in place subject to the implementation of required controls (for example, property use restrictions, activity and use limitations, institutional controls, or engineering controls)." A Historic Recognized Environmental Condition (HREC) is defined as "a past release of any hazardous substances or petroleum products that has occurred in connection with the property and has been addressed to the satisfaction of the applicable regulatory authority or meeting unrestricted use criteria established by a regulatory authority, without subjecting the property to any required controls (for example, property use restrictions, activity and use limitations, institutional controls, or engineering controls)."

A *de minimis* environmental condition "generally does not present a threat to human health or the environment and that generally would not be the subject of an enforcement action if brought to the attention of appropriate government agencies." Conditions determined to be *de minimis* are not a REC.

Business Environmental Risk (BER) is a risk, which can have a material environmental or environmentally-driven impact on the business associated with the current or planned use of the parcel of commercial real estate, not necessarily limited to those environmental issues investigated in this Phase I ESA. Business environmental risk issues may involve addressing one or more non-scope considerations.

III PROPERTY DESCRIPTION

Site Visit and Interviews

On April 30, 2021, AES visited the subject site and reviewed the fixed facility. Mr. Clay Tudor of AES visited the site unaccompanied.

AES observed the interiors and contents of representative occupied tenant spaces, common areas and maintenance areas and noted operations and activities at the subject site. AES looked for suspect asbestos-containing building materials, stored chemicals, underground and aboveground storage tanks, unusual surface appearance, wetlands and other issues that may indicate environmental conditions on the subject site. AES noted the location of on-site electrical power transformers and storm drainage structures where these were encountered. AES observed sites adjoining the subject site and areas within the immediate vicinity of the subject site.

AES photographed selected features at or near the subject site to support this written Assessment. The photographs are identified, described and appended to this Assessment.

Subject Site

The project is situated on a tract of land estimated to be approximately 18.8 acres. The site is located in an area approximately 8,000 feet southeast of the intersection of Moreno Beach Drive and California Route 60, the Pomona Freeway. The individual parcel is located approximately 40 feet east of the intersection of Cottonwood Avenue and Quincy Street. The site has no original improvements and is a raw land parcel. A line of mature date palm trees were removed within the past three years presumably for fire risk abatement as their fronds were touching high tension electrical lines.

According to the EDR Database Report the topography of the site is nearly level and slopes to the south. The site has a maximum surface elevation difference of approximately ten feet. The site has no improvements for storm water drainage. A large storm water run-off channel is found at the adjacent site to the east of the subject property running the full length of the west property line.

The site has no parking, driveway or apron areas. The zoning of the property is R-3 (Residential).

The Moreno Valley Electric Utility is the electrical supplier and is responsible for transformerrelated incidents. Natural gas service is provided by the Southern California Gas Company. The site is provided with municipal water and sanitary sewer services from buried utilities along the adjacent thoroughfares.

Building

The property has no structures or improvements. The site is occupied by no tenants. No construction plans were provided for review.

Adjoining Properties

Properties immediately adjoining the subject site are listed in the following table. The adjoining properties are located in Moreno Valley, California 92555.

Adjoining Properties						
Name	Operation	Direction from Site	Concerns			
Cottonwood Equestrian Station	Horse exercise area	North	None			
Single-Family Homes Celebrity Court & Prancer Lane	Single-Family Residential	North	None			
Cottonwood Equestrian Stop 28530-28592 Cottonwood Avenue	Single-Family Residential	North	None			
Single-Family Homes Meadowlands Court & Clemson Court	Single-Family Residential	East	None			
Single-Family Homes 28611 Bay Avenue	Single-Family Residential	South	None			
Raw Land No address	Vacant Land	South	None			
Single-Family Homes 13730-13690 Oakley Drive, 28482 & 28485 Crispin Drive and 13512-13592 Duncan Drive	Single-Family Residential	West	None			

Because of the controlled surface drainage and the predominantly non-hazardous uses on the adjoining properties, they do not, in our opinion, pose a significant environmental risk to the subject site.

Vicinity

AES observed other properties located near the subject site for current uses or conditions that might be environmentally significant. The local area properties observed by AES did not appear to be engaged in environmentally significant activities.

Topography and Hydrogeology

AES reviewed the United States Geological Survey (USGS) Topographic Map, which indicates that the subject site is approximately 1,652 feet above mean sea level. AES observed that the general drainage flows in a southerly direction across the surface of the site. No substantial grade changes appear to have been made to the subject site when compared to the topography of surrounding sites. A copy of the USGS topographic map that covers the subject site is appended.

AES did not observe site grading activities at the site.

Geology and Surficial Soils

According to the EDR Database Report, the subject site is located above Mesozoic era plutonic and intrusive bedrock. The depth to bedrock is unknown.

According to the information obtained through the EDR Database Report, the subject site is located in an area of loamy soils. These soil types have moderate permeability and would be expected to have moderate susceptibility as a result of surface spreading of wastes, depending upon local soil conditions.

Surface and Ground Water Flow

The regional surface water flows in a southerly direction according to the EDR Database Report. The ground water flow in the area is assumed to be to the south. The depth to ground water is unknown.

IV SITE HISTORY

No prior Environmental Reports were provided to AES for review. AES conducted a limited historical review regarding the subject site. The following summarizes AES's review of readily available historical records and maps gathered from government agencies and commercial enterprises regarding the subject site history and use. This should not be considered a listing of all available information.

Interviews

Mr. Graham was not aware of the use of the site prior to the current site situation.

Building Department Records Review

No building permit or Certificate of Occupancy research could be conducted due to city office closures and/or AES policy during the Covid outbreak.

Regulatory Agency File Review

AES filed Freedom of Information Act requests with the following agencies: None

Aerial Photograph and Historical Map Review

Aerial photographs are reviewed to identify past site use and areas of environmental concern on the subject site. AES has reviewed aerial photographs of the subject site. The photographs were obtained from Environmental Data Resources. Copies of the aerial photographs that were obtained and reviewed by AES are appended. Please see chart below for the specific dates and description summary.

Beginning in the 1860s, the Sanborn Fire Insurance Company, and others, prepared maps that depict site improvements and commercial activities in many metropolitan areas in the United States. AES attempted to obtain fire insurance maps, specific to the site, to review as part of this Phase I Environmental Site Assessment. According to EDR, no Sanborn Maps were produced for this site.

Historical maps provide information concerning historical site boundaries and improvements. Historic Topographic Maps were reviewed for the site; please see the chart below for enumeration of years and findings.

The historical maps reviewed were obtained from EDR and are appended.

Site History Summary					
Date	Record Type	Land Use			
1901	Historical Topographic Map	Undeveloped land			
1938	Aerial Photograph	Agricultural uses			
1942	Historical Topographic Map	Undeveloped land			
1943	Historical Topographic Map	Undeveloped land			
1949	Aerial Photograph	Agricultural uses			
1953	Aerial Photograph	Agricultural uses			
1953	Historical Topographic Map	Undeveloped land			
1967	Aerial Photograph	Agricultural uses			
1967	Historical Topographic Map	Undeveloped land			
1973	Historical Topographic Map	Undeveloped land			
1978	Aerial Photograph	Undeveloped land			
1980	Historical Topographic Map	Undeveloped land			
1985	Aerial Photograph	Vacant building pad			
1996	Aerial Photograph	Vacant building pad			
1997	Aerial Photograph	Vacant building pad			
2002	Aerial Photograph	Vacant building pad			
2006	Aerial Photograph	Vacant building pad			
2009	Aerial Photograph	Vacant building pad			
2012	Aerial Photograph	Vacant building pad			
2012	Historical Topographic Map	EDR Reference map			
2016	Aerial Photograph	Vacant building pad			

Based on AES's interpretation of the available documentation noted above the first developed and historic site use was primarily undeveloped land. No evidence of long-term fill activity, surface scarring, staining or other issues of environmental concern were visible in the aerial photographs during the review process.

Directories

City directories often provide information concerning historical site ownership and use. City Directories were reviewed for the years 1971 through 2017, in roughly five-year intervals. Listings were found for the target street from 1976 through 2017 with the exception of no years. The directory information is appended hereto.

Title Records Review

A title records review, or chain-of-title, can be used to identify prior ownership of a property and to evaluate previous activities or operations in terms of environmental significance. Significant easements, covenants, restrictions and environmental liens may be indicated in title records. A chain-of-title regarding the subject site was not provided to AES for review as part of this Phase I Environmental Site Assessment.

Document Review

No documents were provided for review.

Data Gaps

The history and land use of the subject site has been determined by review of available historical aerial photographs, city directories, old topographic maps, personal interviews, public agency records, and other available resources. This history has been extended back as far as "it can be shown that the property contained structures or from the time the property was first used for residential, agricultural, commercial, industrial or governmental purposes." Necessary and available historical resources (aerial photographs, fire insurance maps, USGS topographic maps, historical city directories, building department records, zoning/land use records, interviews, etc.) were reviewed to establish a thorough land use history in order to identify historical environmental conditions. The following is a list of data gaps (insufficient data) and associated potential environmental significance:

No Data Gaps (insufficient data) were identified by AES.

V ENVIRONMENTAL SITE ASSESSMENT

Fixed Facilities Review

The improvements observed by AES on April 30, 2021, were reported to have been completed in Raw Land. Minor repair activities to meet maintenance requirements and tenant needs are ongoing. Recent improvements have included No recent improvements, according to Mr. Graham.

Mr. Graham indicated that no asbestos containing materials or lead-based paint were utilized in the above noted improvements.

Mr. Graham stated that landscape maintenance services are performed by outside contractors. No landscape equipment is stored on the subject site. Neither automotive nor landscape equipment is maintained at the subject site.

Site Tenant Activities

AES reviewed the current tenant for operations that may use regulated materials or generate waste products. AES observed the accessible interior and exterior common areas and maintenance areas. The site vacant land and is not occupied by tenants. The AES site visit indicated that this land area is currently 0% occupied.

AES confirmed the nature activities in the area, which primarily consist of vacant raw land uses. AES entered and observed sample areas of the raw land.

Upon review of the activities at the above locations, AES found no specific environmental concerns regarding these operations.

On-Site Chemical and Petroleum Product Storage

AES looked for chemicals, hazardous substances, petroleum-based fuels and lubricants, and no chemicals or other supplies were found on the vacant land.

Waste Disposal Practices

AES identified the current wastes generated at the subject site. According to Mr. Graham and AES's observations, general and recycled wastes are disposed of from the subject site. Areas of waste storage appeared to be well kept and free of debris.

General wastes are collected, placed in a dumpster, removed from the subject site on an asneeded basis, and disposed of by Moreno Valley Purchasing & Waste Management.

Underground and Aboveground Storage Tanks

Owners and operators of certain USTs are required to register those USTs with the state agency responsible for administering the federally mandated UST program. A search of the list of registered USTs in California, prepared by EDR, showed that there are no registered USTs located on the subject site.

AES visually observed the subject site for surficial evidence of USTs and ASTs. AES did not observe evidence of USTs or ASTs at the subject site.

Polychlorinated Biphenyls (PCBs)

Federal regulations put into effect following the Toxic Substances Control Act (TSCA) require that electrical transformers be labeled to identify their PCB content. Manufacture and distribution of PCBs was banned in 1979. Transformer owners are responsible for compliance with all applicable regulations governing those transformers, including maintenance of the transformer and any remediation work resulting from a transformer-related incident.

The site had no evidence of electrical transformers.

Based on utility ownership and no observed leaks, AES recommends no further action with regard to PCBs in transformers.

Exterior Surface Condition

AES observed the exterior surface of the subject site. It is estimated that 0% of the subject site surface was covered by improvements and pavement. AES's observation of the site soil surfaces was therefore limited to the landscaped areas.

None of the historical documentation reviewed, indicated that the subject site was previously utilized as a quarry and/or solid waste disposal facility.

No pits, ponds or lagoons were observed at the subject site during the site visit. No areas of distressed or dead vegetation, surface depressions or surface stains attributed to chronic leaks or spills were observed during the site visit.

A storm water run-off channel at the adjacent parcel to the west of the subject site runs the entire length of the western property line. Its walls are not lined with concrete and appear at a few points to encroach into the subject site.

Interior Surface Condition

AES observed portions of the vacant land parcel for evidence of unusual conditions. We found no evidence of unusual conditions in the areas we observed.

Vapor Encroachment Condition (VEC)

A Vapor Encroachment Screening was performed for the subject site following the guidelines of ASTM E2600-15, Tier 1 Vapor Encroachment Screening. The screening consists of an initial search of all standard government record databases and EDR's proprietary historical records related to former dry cleaners, gas stations and manufactured gas plants within the 1/3 mile radius (default Area of Concern-AOC). Based on local ground water flow direction knowledge, AES reduced the AOC by the Buonicore Method. Individual facilities within the remaining AOC were evaluated.

Based on this evaluation, a VEC can be ruled out because a VEC does not exist or is not likely to exist.

VI DATABASE RECORDS REVIEW

Environmental Records Review

An environmental records database search report dated April 29, 2021, was provided by Environmental Data Resources (EDR). A copy of EDR's report is appended. The following discussion excerpts specific items from the report that deserve additional description.

In addition to the mapped sites in the EDR report, there may also be a list of unmapped sites. These are reported database sites that, due to incomplete addressing information, could not be accurately plotted by EDR. In an attempt to locate all unmappable sites, AES compared each address provided on the unmappable site list to known addresses of the site and vicinity and attempted to locate unmappable sites during reconnaissance of the vicinity. AES concludes that no unmappable sites were identified that meet the search radius criteria of the scope of work and are considered to be environmentally significant to the subject site.

Superfund Enterprise Management System (SEMS) – Formerly Comprehensive Environmental Response, Compensation and Liability Information System (CERCLIS)

Since 1982, the U.S. EPA has maintained lists of contaminated sites under the federal Superfund Program in accord with the Comprehensive Environmental Response, Compensation and Liability Act of 1980 (CERCLA). The U.S. EPA discovers these sites from citizen reports, routine inspection of hazardous waste generators, treatment, storage and disposal facilities, and reporting requirements.

Superfund Enterprise Management System (SEMS) tracks hazardous waste sites, potentially hazardous waste sites, and remedial activities performed in support of EPA's Superfund Program across the United States. The list was formerly known as CERCLIS, renamed to SEMS by the EPA in 2015. The list contains data on potentially hazardous waste sites that have been reported to the USEPA by states, municipalities, private companies and private persons, pursuant to Section 103 of the Comprehensive Environmental Response, Compensation, and Liability Act (CERCLA). This dataset also contains sites which are either proposed to or on the National Priorities List (NPL) and the sites which are in the screening and assessment phase for possible inclusion on the NPL.

Review of the SEMS list provided by EDR identifies no SEMS sites within the approximate minimum search distance of one-half mile from the subject site.

Federal CERCLIS-NFRAP List (SEMS Archive)

CERCLA sites designated No Further Remedial Action Planned (NFRAP) have been removed from CERCLIS. CERC-NFRAP sites may be where, following an initial investigation, no contamination was found, contamination was removed quickly without the need for the site to be placed on the National Priorities List (NPL), or the contamination was not serious enough to require Federal Superfund action or NPL consideration. CERCLIS-NFRAP sites, however, may continue to represent a concern to local or state regulators. CERCLIS-NFRAP was renamed to SEMS Archive by the EPA in 2015.

Review of the SEMS Archive list provided by EDR identifies no SEMS Archive sites within the approximate minimum search distance of one-half mile from the subject site.

National Priorities List

The U.S. EPA maintains this list as a subset of CERCLIS, identifying over 1,200 CERCLA sites for priority cleanup under the Superfund Program. Once sites have been designated on the CERCLIS list, the U.S. EPA uses its Hazard Ranking System to determine the potential risks of those sites to human health and the environment. Only the sites that present the greatest risk are added to the NPL, which qualifies the sites to receive CERCLA remedial funding.

Review of the NPL list provided by EDR identifies no NPL sites within the approximate minimum search distance of one mile from the subject site.

RCRA – Generators

The U.S. EPA's RCRA (Resource Conservation and Recovery Act, 42 U.S.C. '6991 *et seq.*) Program identifies and tracks hazardous waste from the point of generation to the point of disposal. Generators are also listed in the FINDS database.

Review of the RCRA LQ-Generator list provided by EDR identifies no RCRA LQ-Generator sites adjacent to or at the subject site.

Review of the RCRA SQ-Generator list provided by EDR identifies no RCRA SQ-Generator sites adjacent to or at the subject site.

RCRA - Treatment, Storage, Disposal Facilities (TSD)

The Resource Conservation and Recovery Act Information System (RCRIS) is a compilation of selective information on facilities that generate, store, transport, treat or dispose of hazardous waste. Inclusion of a facility on the RCRIS database is not necessarily an indication of an environmental problem.

Review of the RCRIS-TSD list provided by EDR identifies no RCRIS-TSD sites within the approximate minimum search distance of one mile from the subject site.

Emergency Response Notification System (ERNS)

The ERNS is a compilation of reported releases of hazardous substances into the environment. The database contains information from Spill reports made to federal authorities, including the U.S. EPA, the U.S. Coast Guard, the National Response Center, and the U.S. Department of Transportation.

Review of the ERNS list provided by EDR identifies no ERNS listings adjacent to or at the subject site.

Underground Storage Tanks (USTs)

Certain USTs are regulated under the RCRA Act and must be registered with the state agency responsible for administering the UST program. USTs are also listed in the CA FID database. Inclusion of a facility on the UST database is not necessarily an indication of an environmental problem.

Review of the list provided by EDR identifies no listings adjacent to or at the subject site. Leaking tanks are discussed in the following section.

Leaking Underground Storage Tanks (LUSTs)

LUST records contain an inventory of reported leaking underground storage tank incidents. Not all states maintain these records, and the information stored varies by state. LUSTs are also listed in the CORTESE database.

Review of the list provided by EDR identifies only one site. There is one facility within the ASTM standard minimum search distance of one-half mile from the subject site. There are no facilities on the subject site and there are no facilities on adjoining properties.

The one LUST database site listed in the EDR report is the Easter Market at 29010 Alessandro Boulevard. This site's LUST database Case Status is listed as, "Completed-Case Closed."

The above referenced facility was evaluated based on the following criteria: violator status, area geology, gradient relationship, and separation distance. Based on this evaluation, and due to their regulated nature, it is believed that this does not represent an environmental concern to the subject site.

Solid Waste Facilities/Landfills (SWF/LS)

Solid waste records typically contain an inventory of solid waste disposal facilities or landfills in a particular state. Depending on the state, these may be active or inactive facilities or open dumps that failed to meet RCRA Section 2004 criteria for solid waste landfills or disposal sites.

Review of the list provided by EDR identifies no sites within the approximate minimum search distance of one-half mile from the subject site.

EnviroStor

The Department of Toxic Substances Control's (DTSC's) Site Mitigation and Brownfields Reuse Program's (SMBRP's) EnviroStor database identifies sites that have known contamination or sites for which there may be reasons to investigate further. The database includes the following site types: Federal Superfund sites (National Priorities List (NPL)); State Response, including Military Facilities and State Superfund; Voluntary Cleanup; and School sites. EnviroStor provides similar information to the information that was available in CalSites, and provides additional site information, including, but not limited to, identification of formerly-contaminated properties that have been released for reuse, properties where environmental deed restrictions have been recorded to prevent inappropriate land uses, and risk characterization information that is used to assess potential impacts to public health and the environment at contaminated sites.

Review of the list provided by EDR identifies a total of three sites. There are three sites within the ASTM standard minimum search distance of one mile from the subject site. There are no facilities on the subject site and there are no facilities on adjoining properties.

The nearest EnviroStor database site to the subject site is the Proposed Bay Avenue-Wilmot Street School Site at the southwest corner of Bay Avenue and Wilmot Street. This site's EnviroStor case Status is listed in the EDR report as, "No Further Action." This site is listed as being over 475 feet from the subject site and it is also located at a lower elevation than the subject site. All remaining EnviroStor database sites are located at over 3,300 feet from the subject site.

The above referenced facilities were evaluated based on the following criteria: violator status, area geology, gradient relationship and separation distance. Based on this evaluation, and due to their regulated nature, it is believed that this does not represent an environmental concern to the subject site.

DEED (Institutional Controls)

Site Mitigation and Brownfield's Reuse Program Facility Sites with Deed Restrictions & Hazardous Waste Management Program Facility Sites with Deed / Land Use Restriction. The DTSC Site Mitigation and Brownfield's Reuse Program (SMBRP) list includes sites cleaned up under the program's oversight and generally does not include current or former hazardous waste facilities that required a hazardous waste facility permit. The list represents deed restrictions that are active. Some sites have multiple deed restrictions. The DTSC Hazardous Waste Management Program (HWMP) has developed a list of current or former hazardous waste facilities that have a recorded land use restriction at the local county recorder's office. The land use restrictions on this list were required by the DTSC HWMP as a result of the presence of hazardous substances that remain on site after the facility (or part of the facility) has been closed or cleaned up.

The types of land use restriction include deed notice, deed restriction, or a land use restriction that binds current and future owners.

Review of the list provided by EDR identifies no sites within the approximate minimum search distance of one mile from the subject site.

California Hazardous Material Incident Reporting System (CHMIRS)

The California Office of Emergency Services database contains reported information on incidents involving accidental releases or spills of hazardous materials.

Review of the list provided by EDR identifies no listings adjacent to or at the subject site.

Hazardous Waste and Substances Sites List (CORTESE)

The Cal-EPA publishes a listing of potential and confirmed hazardous waste sites throughout the State of California. Under California Government Code Section 65962.5, these sites are submitted to the Cal-EPA by the State Department of Health Services, State Water Resources Control Board, the Integrated Waste Management Board and the Department of Toxic Substances Control.

The database identifies public drinking water wells with detectable levels of contamination, hazardous substance sites selected for remedial action, sites with known toxic material identified through the abandoned site assessment program, sites with USTs having a reportable release, and all solid waste disposal facilities from which there is a known migration.

Review of the list provided by EDR identifies only one site. There is one site within the ASTM standard minimum search distance of one-half mile from the subject site. There are no facilities on the subject site and there are no facilities on adjoining properties.

The one Cortese database site listed in the EDR report is the Easter Market at 29010 Alessandro Boulevard. This site's LUST database Case Status is listed as, "Completed-Case Closed."

The above referenced facility was evaluated based on the following criteria: violator status, area geology, gradient relationship and separation distance. Based on this evaluation, and due to their regulated nature, it is believed that this does not represent an environmental concern to the subject site.

VCP (Voluntary Cleanup Program)

Contains low threat level properties with either confirmed or unconfirmed releases and the project proponents have requested that DTSC oversee investigation and/or cleanup activities and have agreed to provide coverage for DTSC's costs.

Review of the list provided by EDR identifies no listings adjacent to or at the subject site.

Hazardous Waste Information System (HAZNET)

The California Department of Health Services, Toxic Substances Control Division, has developed and maintained lists of hazardous waste generators and hazardous waste treatment, storage and disposal facilities in the State of California, in accordance with the Hazardous Waste Control Law (California Health and Safety Code Section 25100 *et seq.*) And the Hazardous Waste Management Act of 1976 (California Health and Safety Code Section 25179.1 *et seq.*). Inclusion of a facility in the HAZNET list is not necessarily an indication of an environmental problem.

Additionally, the California Health and Safety Code requires all counties to prepare and submit hazardous waste management plans. To assist the counties, the Toxic Substances Control Division maintains lists containing hazardous waste generation and disposal data within each county. The Toxic Substances Control Division has assembled this information from manifest reports required from hazardous waste generators. This database currently lists over 20,000 facilities in the State of California.

Review of the list provided by EDR identifies no listings adjacent to or at the subject site.

Historic USTs

The Hazardous Substance Storage Container Database is a historical listing of former UST sites that are closed and typically not listed with the current UST sites.

Review of the list provided by EDR identifies no listings adjacent to or at the subject site.

EDR Historical Auto Service Stations

EDR Historical Auto Stations: EDR has searched selected national collections of business directories and has collected listings of potential gas station/filling station/service station sites that were available to EDR researchers. EDR's review was limited to those categories of sources that might, in EDR's opinion, include gas station/filling station/service station establishments. The categories reviewed included, but were not limited to gas, gas station, gasoline station, filling station, auto, automobile repair, auto service station, service station, etc.

Review of the list provided by EDR identifies no listings adjacent to or at the subject site.

Dry Cleaners and EDR Historical Dry Cleaners

This database provides a list of drycleaner facilities that have EPA ID numbers. These facilities have certain SIC codes including: power laundries, family and commercial; garment pressing and cleaner's agents; linen supply; coin-operated laundries and cleaning; dry cleaning plants, except rugs; carpet and upholstery cleaning; industrial launderers and laundry and garment services.

Review of the list provided by EDR identifies no listings adjacent to or at the subject site.

EDR Historical Cleaners: EDR has searched selected national collections of business directories and has collected listings of potential dry cleaner sites that were available to EDR researchers. EDR's review was limited to those categories of sources that might, in EDR's opinion, include dry cleaning establishments. The categories reviewed included, but were not limited to dry cleaners, cleaners, laundry, Laundromat, cleaning/laundry, wash & dry etc.

Review of the list provided by EDR identifies no Historical Dry Cleaner listings adjacent to or at the subject site.

Waste Management Unit Database System (WMUDS/SWAT)

The California Integrated Waste Management Board maintains an inventory list of both open as well as closed and inactive solid waste disposal facilities and transfer stations in accordance with the Solid Waste Management and Resource Recovery Act of 1972, California Government Code Section 2.66790(b). Generally, the California Integrated Waste Management Board learns of locations of disposal facilities through permit applications and from local enforcement agencies. The Waste Management Unit Database System is used by the California Water Resources Control Board and the Regional Water Quality Control Boards for program tracking and inventory of waste management units.

Review of the latest WMUDS/SWAT listing identifies no WMUDS/SWAT facilities within the approximate minimum search distance of one-half mile from the subject site.

Manufactured Gas Plants (MGP)

Manufactured Gas Plants produced combustible gas for urban use prior to the widespread use and pipeline distribution of natural gas in the 1950s. The main fuels used in production of this gas were coke, coal and oil; the by-products of this manufacturing process include a variety of tars, sludge and other chemicals. MGP sites tend to have subsurface contamination due to the common practice of disposing of the waste products on site.

Review of the MGP list provided by EDR identifies no MGP sites within the approximate minimum search distance of one mile from the subject site.

US Brownfields

Included in the listing are brownfields properties addresses by Cooperative Agreement Recipients and brownfields properties addressed by Targeted Brownfields Assessments. Targeted Brownfields Assessments-EPA's Targeted Brownfields Assessments (TBA) program is designed to help states, tribes, and municipalities minimize the uncertainties of contamination often associated with brownfields. Under the TBA program, EPA provides funding and/or technical assistance for environmental assessments at brownfields sites throughout the country. Targeted Brownfields Assessments supplement and work with other efforts under EPA's Brownfields Initiative to promote cleanup and redevelopment of brownfields.

Review of the list provided by EDR identifies no sites within the approximate minimum search distance of one-half mile from the subject site.

Federal Superfund Lien Searches

Federal Superfund Liens. Under the authority granted the USEPA by CERCLA of 1980, the USEPA has the authority to file liens against real property in order to recover remedial action expenditures or when the property owner received notification of potential liability. USEPA compiles a listing of filed notices of Superfund Liens.

Review of the list provided by EDR identifies no listings at the subject site.

In, addition, there are no Federal, State or non-priority liens on the subject property listed in the EDR Database Report or Activity and Use Limitations (AULs) associated with the subject site.

VII ASTM NON-SCOPE ITEMS

Asbestos

In 1977, the U.S. EPA acted to eliminate friable asbestos from building materials. Friable materials are defined as those that can be crushed or reduced to powder by hand pressure. Materials do not have to be damaged to be identified as friable. Additionally, the United States Occupational Safety and Health Administration (OSHA) now requires certain untested materials to be presumed to contain asbestos for buildings constructed prior to 1981.

During the site visit, AES observed reasonably accessible interior areas of the vacant land for the existence and condition of suspect ACM. There were no structures on the site and no debris on the raw land that would contain asbestos containing materials.

No sampling or analytical testing of ASTM Non-Scope items was conducted.

Lead-Based Paint

In 1978, the Consumer Product Safety Commission banned the use of lead as an additive in paint. During the site visit, there was no debris on the site and no construction on the vacant land parcel. There was no evidence of lead-based paint on the subject site.

Potable Water Supply

The subject site is serviced by a municipally operated, public water system, which is regulated by the Safe Drinking Water Act of 1974. This Act requires that public water supplies be tested for the presence of lead in water. AES contacted the local water utility company, the Eastern Municipal Water District, regarding the results of water tests. The utility company reports that the lead content of the water is below the U.S. EPA action level of 0.015 milligrams per liter.

Radon Gas

Radon gas is a naturally occurring, colorless, odorless gas that is the by-product of the decay of radioactive materials found within bedrock and soil. Radon gas enters buildings through cracks, structural joints, and plumbing openings in floor levels that are in direct contact with the soil. Radon gas, when inhaled, has been found to be carcinogenic in some humans. The U.S. EPA recommended action level for radon gas is 4.0 pCi/L (picoCuries per liter).

The State of California, in conjunction with the U.S. EPA, has conducted residential screening tests in Riverside County. The results of that screening indicate that Riverside County is predicted to have an average indoor radon screening level of 1.7 pCi/L, with 100% of tests less than 4.0 pCi/L.

AES reviewed the U.S. EPA's Map of Radon Zones for California, which identifies Riverside County as being within radon zone 3. Counties within radon zone 3 have a predicted average indoor radon gas screening level of less than 2 pCi/L.

Based on the literature reviewed, it is our opinion that the risk of radon gas accumulation is not a significant environmental concern at the subject site.

No sampling or analytical testing of ASTM Non-Scope items was conducted.

Wetlands

AES did not observe ponded water, flowing water, saturated soils or hydrophytic vegetation at the subject site.

Mold

AES observed portions of surfaces of the raw land for signs of mold and/or mildew and none was observed. Based on the condition of these surfaces, observed in the vacant land without the assistance of specialized testing equipment, mold and/or mildew were not an environmental concern to the subject property at the time of our site visit. There were no signs of water ponding or mold on the raw land parcel.

VIII CONCLUSIONS

Findings and Opinion

AES completed a Phase I ESA for the site in substantial conformance with the scope and limitations of the Standard. Any exceptions to, or deletions from, the Standard are described in the Assessment.

Historical Recognized Environmental Conditions (HRECs)

Based on site observations, interviews and review of available documents and the database records search, AES concludes that no HRECs were identified at the subject site. AES recommends no additional investigation at this time.

Current Recognized Environmental Conditions (RECs)

Based on site observations, interviews and review of available documents and the database records search, AES concludes that no RECs were identified at the subject site. AES recommends no additional investigation at this time.

Business Environmental Risk (BER)

Based on site observations, interviews and review of available documents and the database records search, AES concludes that no *BER's* were identified at the subject site. AES recommends no additional investigation at this time.

Controlled Recognized Environmental Conditions (CREC)

Based on site observations, interviews and review of available documents and the database records search, AES concludes that no CRECs were identified at the subject site. AES recommends no additional investigation at this time.

de minimis Environmental Conditions

Based on site observations, interviews and review of available documents and the database records search, AES concludes that no *de minimis* conditions were identified at the subject site. AES recommends no additional investigation at this time.

Conclusions

We have performed a *Phase I Environmental Site Assessment* in conformance with the scope and limitations ASTM Practice E 1527-13 of Raw Land Parcel at the SEC Cottonwood Avenue & Quincy Street Moreno Valley, California 92555, the *property*. Any exceptions to or deletions from, this practice are described in Section II of this *report*. This assessment has revealed no evidence of *Recognized Environmental Conditions*, *Controlled Recognized Environmental Conditions*, *Business Environmental Risks or Historical Recognized Environmental Conditions* with the *property*. AES recommends no additional investigation at this time.

IX INTERVIEWS

Name	<u>Title/Affiliation</u>	Phone
Mr. Oscar Graham	Principal Pacifica Investments	(714)609-7257
Websites	State Water Resources Control Boar http://geotracker.waterboards.ca.gov	
	Moreno Valley Zoning Map	
	https://www.google.com/url?sa=t&r	ct=j&q=&esrc=s&source=
	web&cd=&ved=2ahUKEwji2M2n-	
	a_wAhWzMn0KHUnNBegQFjACe	gQIAxAD&url=http%3A
	%2F%2Fwww.moreno-	
	valley.ca.us%2Fcdd%2Fpdfs%2FZc	oningMap.pdf&usg=AOvV
	<u>aw2-Sff7UjL1VonTCrDBrvBQ</u>	

X QUALIFICATIONS OF ENVIRONMENTAL PROFESSIONALS

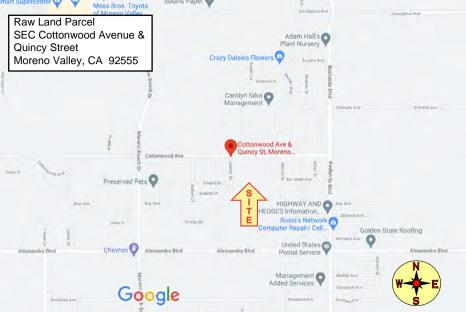
Clay Tudor - Mr. Tudor has over 25 years of experience in architecture and real estate related matters. He has personally completed over 400 environmental site assessments and over 1,200 property condition assessments in the United States since 1997. He is a licensed architect in California and holds a B.A. in Design from Southern Illinois University and a professional Masters in Architecture from University of California at Los Angeles (UCLA).

Stephen J. Baker – Mr. Baker is a California and Washington Registered Geologist and Certified Hydrogeologist. He has conducted cursory environmental surveys, Phase I Evaluations, site characterization of sediment and groundwater, remedial design and implementation, post monitoring and achievement of "No Further Action" status by the lead regulating agencies. Mr. Baker holds a degree in geology from Ohio State University and a California Registered Geologist License number 4354.



SITE PLAN

Raw Land Parcel Moreno Valley, California






Environmental Site Assessment Raw Land Moreno Valley, California Photos taken April 30, 2021 AES Project No. 21004025 Page 1



1) Subject property, raw land, SEC Cottonwood Avenue and Quincy Street. North side, looking east.



2) North side, looking south.



Photos taken April 30, 2021 AES Project No. 21004025 Page 2



3) View east along Cottonwood Avenue.



4) View west along Cottonwood Avenue.



Photos taken April 30, 2021 AES Project No. 21004025 Page 3




5) Sign at horsepath along west side stormwater drainage channel



6) Horsepath looking south.



Photos taken April 30, 2021 AES Project No. 21004025 Page 4



7) Concrete drainage culvert at adjacent stormwater channel.



8) Drainage channel looking north.



Photos taken April 30, 2021 AES Project No. 21004025 Page 5



9) Looking east.



10) Looking southeast.



Photos taken April 30, 2021 AES Project No. 21004025 Page 6



11) Stormwater drainage channel looking north.



12) Stormwater drainage channel looking south.



Photos taken April 30, 2021 AES Project No. 21004025 Page 7



13) Remnants of concrete structures near drainage channel.



14) Looking north.



Photos taken April 30, 2021 AES Project No. 21004025 Page 8



15) Southeast corner looking west.



16) Southeast corner looking north.



Photos taken April 30, 2021 AES Project No. 21004025 Page 9



17) Typical chipmunk burrows.



18) Stump of a removed palm tree near the south property line.



Photos taken April 30, 2021 AES Project No. 21004025 Page 10



19) Looking southeast.




20) Looking south.



Photos taken April 30, 2021 AES Project No. 21004025 Page 11



21) Palm trees at adjacent property to the south.



22) Adjacent property to the north, Cottonwood Equestrian Station.



Photos taken April 30, 2021 AES Project No. 21004025 Page 12



23) Adjacent property to the north, single-family homes, 13477 Prancer Lane.

24) Adjacent property to the north single-family homes, 13478 Prancer Lane





Photos taken April 30, 2021 AES Project No. 21004025 Page 13



25) Adjacent property to the east, Meadowlands Court & Clemson Court.



26) Adjacent property to the south, single-family homes, Bay Avenue.



Photos taken April 30, 2021 AES Project No. 21004025 Page 14



27) Adjacent property to the south, vacant land.



28) Adjacent property to the single-family homes, Oakley Drive, Crispin Drive and Duncan Drive.

Raw Land Parcel

Cottonwood Ave & Quincy St Moreno Valley, CA 92555

Inquiry Number: 6472033.2s April 29, 2021

The EDR Radius Map[™] Report with GeoCheck[®]



6 Armstrong Road, 4th floor Shelton, CT 06484 Toll Free: 800.352.0050 www.edrnet.com

TABLE OF CONTENTS

SECTION

PAGE

Executive Summary	ES1
Overview Map	2
Detail Map	3
Map Findings Summary	4
Map Findings	8
Orphan Summary	22
Government Records Searched/Data Currency Tracking	GR-1

GEOCHECK ADDENDUM

Physical Setting Source Addendum	A-1
Physical Setting Source Summary	A-2
Physical Setting SSURGO Soil Map	A-5
Physical Setting Source Map	A-13
Physical Setting Source Map Findings	A-15
Physical Setting Source Records Searched	PSGR-1

Thank you for your business. Please contact EDR at 1-800-352-0050 with any questions or comments.

Disclaimer - Copyright and Trademark Notice

This Report contains certain information obtained from a variety of public and other sources reasonably available to Environmental Data Resources, Inc. It cannot be concluded from this Report that coverage information for the target and surrounding properties does not exist from other sources. NO WARRANTY EXPRESSED OR IMPLIED, IS MADE WHATSOEVER IN CONNECTION WITH THIS REPORT. ENVIRONMENTAL DATA RESOURCES, INC. SPECIFICALLY DISCLAIMS THE MAKING OF ANY SUCH WARRANTIES, INCLUDING WITHOUT LIMITATION, MERCHANTABILITY OR FITNESS FOR A PARTICULAR USE OR PURPOSE. ALL RISK IS ASSUMED BY THE USER. IN NO EVENT SHALL ENVIRONMENTAL DATA RESOURCES, INC. BE LIABLE TO ANYONE, WHETHER ARISING OUT OF ERRORS OR OMISSIONS, NEGLIGENCE, ACCIDENT OR ANY OTHER CAUSE, FOR ANY LOSS OF DAMAGE, INCLUDING, WITHOUT LIMITATION, SPECIAL, INCIDENTAL, CONSEQUENTIAL, OR EXEMPLARY DAMAGES. ANY LIABILITY ON THE PART OF ENVIRONMENTAL DATA RESOURCES, INC. IS STRICTLY LIMITED TO A REFUND OF THE AMOUNT PAID FOR THIS REPORT. Purchaser accepts this Report "AS IS". Any analyses, estimates, ratings, environmental risk levels or risk codes provided in this Report are provided for illustrative purposes only, and are not intended to provide, nor should they be interpreted as providing any facts regarding, or prediction or forecast of, any environmental risk for any property. Only a Phase I Environmental St Assessment performed by an environmental professional can provide information regarding the environmental risk for any property. Additionally, the information provided in this Report is not to be construed as legal advice.

Copyright 2020 by Environmental Data Resources, Inc. All rights reserved. Reproduction in any media or format, in whole or in part, of any report or map of Environmental Data Resources, Inc., or its affiliates, is prohibited without prior written permission.

EDR and its logos (including Sanborn and Sanborn Map) are trademarks of Environmental Data Resources, Inc. or its affiliates. All other trademarks used herein are the property of their respective owners.

A search of available environmental records was conducted by Environmental Data Resources, Inc (EDR). The report was designed to assist parties seeking to meet the search requirements of EPA's Standards and Practices for All Appropriate Inquiries (40 CFR Part 312), the ASTM Standard Practice for Environmental Site Assessments (E 1527-13), the ASTM Standard Practice for Environmental Site Assessments for Forestland or Rural Property (E 2247-16), the ASTM Standard Practice for Limited Environmental Due Diligence: Transaction Screen Process (E 1528-14) or custom requirements developed for the evaluation of environmental risk associated with a parcel of real estate.

TARGET PROPERTY INFORMATION

ADDRESS

COTTONWOOD AVE & QUINCY ST MORENO VALLEY, CA 92555

COORDINATES

Latitude (North):	33.9228030 - 33° 55' 22.09''
Longitude (West):	117.1642690 - 117° 9' 51.36"
Universal Tranverse Mercator:	Zone 11
UTM X (Meters):	484816.1
UTM Y (Meters):	3753414.5
Elevation:	1652 ft. above sea level

USGS TOPOGRAPHIC MAP ASSOCIATED WITH TARGET PROPERTY

Target Property Map: Version Date: 5641326 SUNNYMEAD, CA 2012

AERIAL PHOTOGRAPHY IN THIS REPORT

Portions of Photo from: Source:

20140530, 20140603 USDA

Target Property Address: COTTONWOOD AVE & QUINCY ST MORENO VALLEY, CA 92555

Click on Map ID to see full detail.

ΜΔΡ

MAP ID	SITE NAME	ADDRESS	DATABASE ACRONYMS	RELATIVE ELEVATION	DIST (ft. & mi.) DIRECTION
1	PROPOSED BAY AVENUE	SW CORNER BAY AVENUE	ENVIROSTOR, SCH	Lower	493, 0.093, SE
2	NATALIE HADDAD	28790 STEVENS AVE	RCRA NonGen / NLR	Lower	951, 0.180, SE
3	EASTER MARKET	29010 ALESSANDRO BLV	LUST, UST, SWEEPS UST, Cortese	Lower	2408, 0.456, SE
4	EUCALYPTUS HIGH SCHO	REDLANDS BOULEVARD/E	ENVIROSTOR, SCH	Higher	3315, 0.628, NE
5	PROPOSED CACTUS AVEN	WILMOT/CACTUS	ENVIROSTOR, SCH	Lower	3882, 0.735, South

TARGET PROPERTY SEARCH RESULTS

The target property was not listed in any of the databases searched by EDR.

DATABASES WITH NO MAPPED SITES

No mapped sites were found in EDR's search of available ("reasonably ascertainable ") government records either on the target property or within the search radius around the target property for the following databases:

STANDARD ENVIRONMENTAL RECORDS

Federal NPL site list

NPL	National Priority List
	Proposed National Priority List Sites
NPL LIENS	- Federal Superfund Liens

Federal Delisted NPL site list

Delisted NPL_____ National Priority List Deletions

Federal CERCLIS list

FEDERAL FACILITY______ Federal Facility Site Information listing SEMS______ Superfund Enterprise Management System

Federal CERCLIS NFRAP site list

SEMS-ARCHIVE...... Superfund Enterprise Management System Archive

Federal RCRA CORRACTS facilities list

CORRACTS..... Corrective Action Report

Federal RCRA non-CORRACTS TSD facilities list

RCRA-TSDF..... RCRA - Treatment, Storage and Disposal

Federal RCRA generators list

RCRA-LQG	RCRA - Large Quantity Generators
RCRA-SQG	RCRA - Small Quantity Generators
RCRA-VSQG	RCRA - Very Small Quantity Generators (Formerly Conditionally Exempt Small Quantity
	Generators)

Federal institutional controls / engineering controls registries

LUCIS...... Land Use Control Information System

US ENG CONTROLS	Engineering Controls Sites List
US INST CONTROLS	Institutional Controls Sites List

Federal ERNS list

ERNS_____ Emergency Response Notification System

State- and tribal - equivalent NPL

RESPONSE..... State Response Sites

State and tribal landfill and/or solid waste disposal site lists

SWF/LF..... Solid Waste Information System

State and tribal leaking storage tank lists

INDIAN LUST..... Leaking Underground Storage Tanks on Indian Land CPS-SLIC..... Statewide SLIC Cases

State and tribal registered storage tank lists

FEMA UST	Underground Storage Tank Listing
UST	
AST	Aboveground Petroleum Storage Tank Facilities
	. Underground Storage Tanks on Indian Land

State and tribal voluntary cleanup sites

VCP......Voluntary Cleanup Program Properties INDIAN VCP.....Voluntary Cleanup Priority Listing

State and tribal Brownfields sites

BROWNFIELDS..... Considered Brownfieds Sites Listing

ADDITIONAL ENVIRONMENTAL RECORDS

Local Brownfield lists

US BROWNFIELDS A Listing of Brownfields Sites

Local Lists of Landfill / Solid Waste Disposal Sites

WMUDS/SWAT	Waste Management Unit Database
SWRCY	Recycler Database
HAULERS	Registered Waste Tire Haulers Listing
INDIAN ODI	Report on the Status of Open Dumps on Indian Lands
DEBRIS REGION 9	Torres Martinez Reservation Illegal Dump Site Locations
ODI	Open Dump Inventory
IHS OPEN DUMPS	Open Dumps on Indian Land

Local Lists of Hazardous waste / Contaminated Sites

US HIST CDL..... Delisted National Clandestine Laboratory Register

HIST Cal-Sites	Historical Calsites Database
CDL	Clandestine Drug Labs
Toxic Pits	Toxic Pits Cleanup Act Sites
CERS HAZ WASTE	CERS HAZ WASTE
US CDL	National Clandestine Laboratory Register
PFAS	PFAS Contamination Site Location Listing

Local Lists of Registered Storage Tanks

SWEEPS UST	. SWEEPS UST Listing
HIST UST	Hazardous Substance Storage Container Database
CA FID UST	- Facility Inventory Database
CERS TANKS	California Environmental Reporting System (CERS) Tanks

Local Land Records

LIENS	Environmental Liens Listing
LIENS 2	CERCLA Lien Information
DEED	Deed Restriction Listing

Records of Emergency Release Reports

HMIRS	- Hazardous Materials Information Reporting System
	California Hazardous Material Incident Report System
LDS	Land Disposal Sites Listing
MCS	Military Cleanup Sites Listing
	SPILLS 90 data from FirstSearch

Other Ascertainable Records

DOD. SCRD DRYCLEANERS. US FIN ASSUR. EPA WATCH LIST. 2020 COR ACTION. TSCA. TRIS. SSTS. ROD. RMP. RAATS. PRP. PADS. ICIS.	2020 Corrective Action Program List Toxic Substances Control Act Toxic Chemical Release Inventory System Section 7 Tracking Systems Records Of Decision
COAL ASH DOE	Aterial Licensing Tracking System
COAL ASH EPA	Steam-Electric Plant Operation Data
PCB TRANSFORMER	Coal Combustion Residues Surface Impoundments List
RADINFO	PCB Transformer Registration Database
HIST FTTS	Radiation Information Database
DOT OPS	FIFRA/TSCA Tracking System Administrative Case Listing

INDIAN RESERV	Indian Reservations
	Formerly Utilized Sites Remedial Action Program
UMTRA	
LEAD SMELTERS	
	Aerometric Information Retrieval System Facility Subsystem
US MINES	. Mines Master Index File
ABANDONED MINES	Abandoned Mines
	Facility Index System/Facility Registry System
	Enforcement & Compliance History Information
	- Hazardous Waste Compliance Docket Listing
	Unexploded Ordnance Sites
	EPA Fuels Program Registered Listing
CA BOND EXP. PLAN	Bond Expenditure Plan
CUPA Listings	CUPA Resources List
DRYCLEANERS	_ Cleaner Facilities
EMI	
ENF.	
	- Financial Assurance Information Listing
HAZNET	
	ICE
	EnviroStor Permitted Facilities Listing Registered Hazardous Waste Transporter Database
MINES	
	_ Medical Waste Management Program Listing
NPDES	
	Pesticide Regulation Licenses Listing
	Certified Processors Database
Notify 65	
UIC	
	UIC GEO (GEOTRACKER)
WASTEWATER PITS	
WDS	_ Waste Discharge System
WIP	Well Investigation Program Case List
MILITARY PRIV SITES	_ MILITARY PRIV SITES (GEOTRACKER)
PROJECT	PROJECT (GEOTRACKER)
	_ Waste Discharge Requirements Listing
	California Integrated Water Quality System
CERS	
	NON-CASE INFO (GEOTRACKER)
OTHER OIL GAS	
	PROD WATER PONDS (GEOTRACKER)
	SAMPLING POINT (GEOTRACKER)
	Well Stimulation Project (GEOTRACKER)
	Hazardous Waste Tracking System
	_ Mineral Resources Data System

EDR HIGH RISK HISTORICAL RECORDS

EDR Exclusive Records

EDR MGP	EDR Proprietary Manufactured Gas Plants
	EDR Exclusive Historical Auto Stations
EDR Hist Cleaner	EDR Exclusive Historical Cleaners

SURROUNDING SITES: SEARCH RESULTS

Surrounding sites were identified in the following databases.

Elevations have been determined from the USGS Digital Elevation Model and should be evaluated on a relative (not an absolute) basis. Relative elevation information between sites of close proximity should be field verified. Sites with an elevation equal to or higher than the target property have been differentiated below from sites with an elevation lower than the target property. Page numbers and map identification numbers refer to the EDR Radius Map report where detailed

data on individual sites can be reviewed.

Sites listed in *bold italics* are in multiple databases.

Unmappable (orphan) sites are not considered in the foregoing analysis.

STANDARD ENVIRONMENTAL RECORDS

State- and tribal - equivalent CERCLIS

ENVIROSTOR: The Department of Toxic Substances Control's (DTSC's) Site Mitigation and Brownfields Reuse Program's (SMBRP's) EnviroStor database identifes sites that have known contamination or sites for which there may be reasons to investigate further. The database includes the following site types: Federal Superfund sites (National Priorities List (NPL)); State Response, including Military Facilities and State Superfund; Voluntary Cleanup; and School sites. EnviroStor provides similar information to the information that was available in CalSites, and provides additional site information, including, but not limited to, identification of formerly-contaminated properties that have been released for reuse, properties where environmental deed restrictions have been recorded to prevent inappropriate land uses, and risk characterization information that is used to assess potential impacts to public health and the environment at contaminated sites.

A review of the ENVIROSTOR list, as provided by EDR, and dated 01/25/2021 has revealed that there are 3 ENVIROSTOR sites within approximately 1 mile of the target property.

Equal/Higher Elevation	Address	Direction / Distance	Map ID	Page	
EUCALYPTUS HIGH SCHO Facility Id: 60000326 Status: No Further Action	REDLANDS BOULEVARD/E	NE 1/2 - 1 (0.628 mi.)	4	16	
Lower Elevation	Address	Direction / Distance	Map ID	Page	
PROPOSED BAY AVENUE Facility Id: 60000523 Status: No Further Action	SW CORNER BAY AVENUE	SE 0 - 1/8 (0.093 mi.)	1	8	
PROPOSED CACTUS AVEN Facility Id: 60000476 Status: No Action Required	WILMOT/CACTUS	S 1/2 - 1 (0.735 mi.)	5	19	

State and tribal leaking storage tank lists

LUST: Leaking Underground Storage Tank (LUST) Sites included in GeoTracker. GeoTracker is the Water Boards data management system for sites that impact, or have the potential to impact, water quality in California, with emphasis on groundwater.

A review of the LUST list, as provided by EDR, has revealed that there is 1 LUST site within

approximately 0.5 miles of the target property.

Lower Elevation	Address	Direction / Distance	Map ID	Page
EASTER MARKET	29010 ALESSANDRO BLV	OBLV SE 1/4 - 1/2 (0.456 mi.)		13
Database: RIVERSIDE CO. LUS	T, Date of Government Version: 01/13/20)21		
Database: LUST, Date of Govern	ment Version: 03/08/2021			
Status: Completed - Case Closed	l			
Facility Id: 200521354				
Global Id: T0606584544				
Facility Status: 9				

ADDITIONAL ENVIRONMENTAL RECORDS

Local Lists of Hazardous waste / Contaminated Sites

SCH: This category contains proposed and existing school sites that are being evaluated by DTSC for possible hazardous materials contamination. In some cases, these properties may be listed in the CalSites category. depending on the level of threat to public health and safety or the. environment they pose.

A review of the SCH list, as provided by EDR, and dated 01/25/2021 has revealed that there is 1 SCH site within approximately 0.25 miles of the target property.

Lower Elevation	Address	Direction / Distance	Map ID	Page
PROPOSED BAY AVENUE Facility Id: 60000523	SW CORNER BAY AVENUE	SE 0 - 1/8 (0.093 mi.)	1	8
Status: No Further Action				

Other Ascertainable Records

RCRA NonGen / NLR: RCRAInfo is EPA's comprehensive information system, providing access to data supporting the Resource Conservation and Recovery Act (RCRA) of 1976 and the Hazardous and Solid Waste Amendments (HSWA) of 1984. The database includes selective information on sites which generate, transport, store, treat and/or dispose of hazardous waste as defined by the Resource Conservation and Recovery Act (RCRA). Non-Generators do not presently generate hazardous waste.

A review of the RCRA NonGen / NLR list, as provided by EDR, and dated 12/14/2020 has revealed that there is 1 RCRA NonGen / NLR site within approximately 0.25 miles of the target property.

Lower Elevation	Address	Direction / Distance	Map ID	Page
NATALIE HADDAD	28790 STEVENS AVE	SE 1/8 - 1/4 (0.180 mi.)	2	10

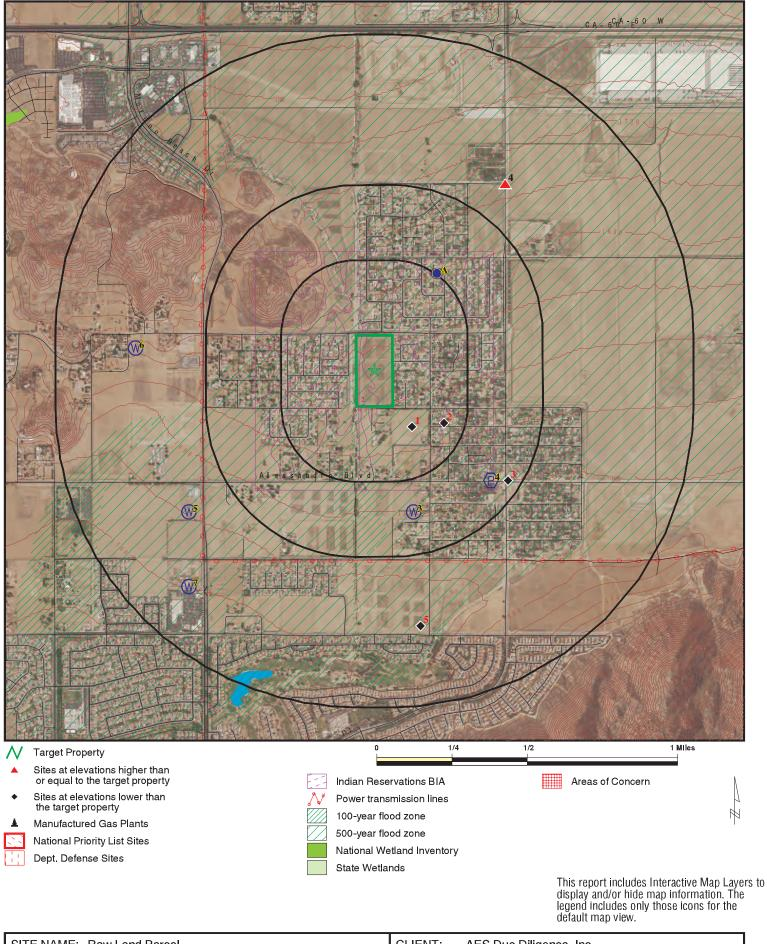
Cortese: The sites for the list are designated by the State Water Resource Control Board (LUST), the Integrated Waste Board (SWF/LS), and the Department of Toxic Substances Control (Cal-Sites).

A review of the Cortese list, as provided by EDR, and dated 12/17/2020 has revealed that there is 1 Cortese site within approximately 0.5 miles of the target property.

Lower Elevation	Address	Direction / Distance	Map ID	Page	
EASTER MARKET	IARKET 29010 ALESSANDRO BLV		3	13	
Cleanup Status: COMPLETED -	CASE CLOSED	. ,			

There were no unmapped sites in this report.

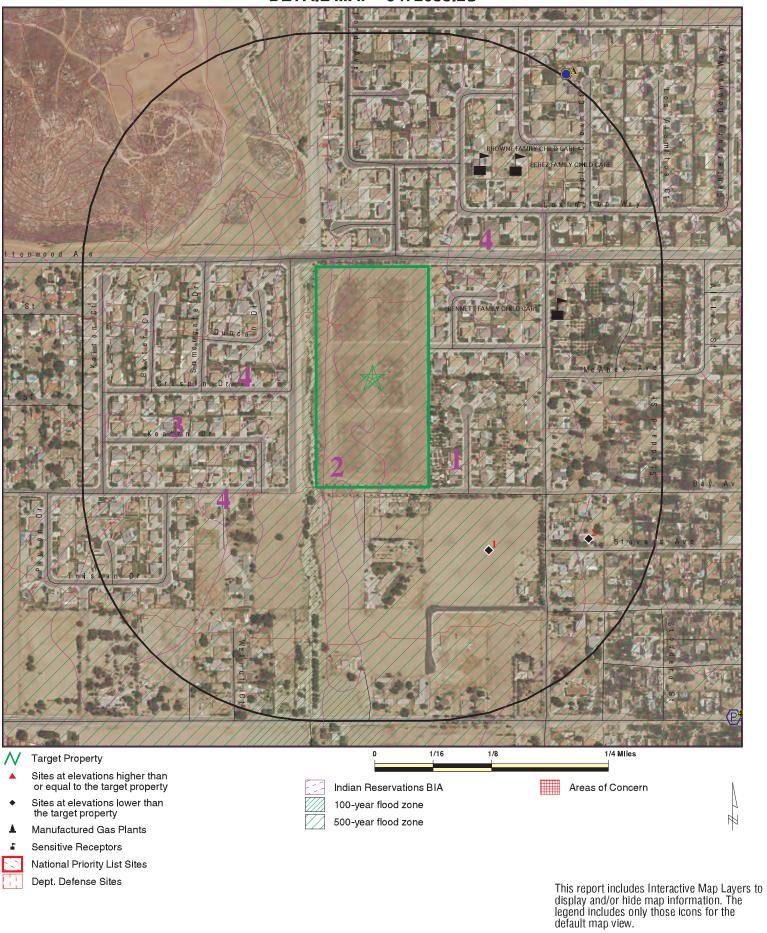
OVERVIEW MAP - 6472033.2S



SITE NAME: Raw Land Parcel ADDRESS: Cottonwood Ave & Quincy St Moreno Valley CA 92555 LAT/LONG: 33.922803 / 117.164269 CLIENT: AES Due Diligence, Inc CONTACT: Sylvia Oesterwinter INQUIRY #: 6472033.2s DATE: April 29, 2021 3:20 pm

Copyright © 2021 EDR, Inc. © 2015 TomTom Rel. 2015.

DETAIL MAP - 6472033.2S



ADDRESS: Cottonwood Ave & Quincy St Moreno Valley CA 92555	CLIENT:AES Due Diligence, IncCONTACT:Sylvia OesterwinterINQUIRY #:6472033.2sDATE:April 29, 2021 3:24 pm
	Copyright © 2021 EDR, Inc. © 2015 TomTom Rel. 2015.

Database	Search Distance (Miles)	Target Property	< 1/8	1/8 - 1/4	1/4 - 1/2	1/2 - 1	> 1	Total Plotted
STANDARD ENVIRONMEN	TAL RECORDS							
Federal NPL site list								
NPL Proposed NPL NPL LIENS	1.000 1.000 TP		0 0 NR	0 0 NR	0 0 NR	0 0 NR	NR NR NR	0 0 0
Federal Delisted NPL sit	te list							
Delisted NPL	1.000		0	0	0	0	NR	0
Federal CERCLIS list								
FEDERAL FACILITY SEMS	0.500 0.500		0 0	0 0	0 0	NR NR	NR NR	0 0
Federal CERCLIS NFRA	P site list							
SEMS-ARCHIVE	0.500		0	0	0	NR	NR	0
Federal RCRA CORRAC	TS facilities li	st						
CORRACTS	1.000		0	0	0	0	NR	0
Federal RCRA non-COR	RACTS TSD f	acilities list						
RCRA-TSDF	0.500		0	0	0	NR	NR	0
Federal RCRA generato	rs list							
RCRA-LQG RCRA-SQG RCRA-VSQG	0.250 0.250 0.250		0 0 0	0 0 0	NR NR NR	NR NR NR	NR NR NR	0 0 0
Federal institutional con engineering controls reg								
LUCIS	0.500		0	0	0	NR	NR	0
US ENG CONTROLS US INST CONTROLS	0.500 0.500		0 0	0 0	0 0	NR NR	NR NR	0 0
Federal ERNS list								
ERNS	TP		NR	NR	NR	NR	NR	0
State- and tribal - equiva	alent NPL							
RESPONSE	1.000		0	0	0	0	NR	0
State- and tribal - equiva	alent CERCLIS	5						
ENVIROSTOR	1.000		1	0	0	2	NR	3
State and tribal landfill a solid waste disposal site								
SWF/LF	0.500		0	0	0	NR	NR	0
State and tribal leaking	storage tank l	ists						
LUST	0.500		0	0	1	NR	NR	1

Database	Search Distance (Miles)	Target Property	< 1/8	1/8 - 1/4	1/4 - 1/2	1/2 - 1	> 1	Total Plotted
INDIAN LUST CPS-SLIC	0.500 0.500		0 0	0 0	0 0	NR NR	NR NR	0 0
State and tribal register	red storage tai	nk lists						
FEMA UST UST AST INDIAN UST	0.250 0.250 0.250 0.250		0 0 0 0	0 0 0 0	NR NR NR NR	NR NR NR NR	NR NR NR NR	0 0 0 0
State and tribal volunta	ary cleanup site	es						
VCP INDIAN VCP	0.500 0.500		0 0	0 0	0 0	NR NR	NR NR	0 0
State and tribal Brownf	ields sites							
BROWNFIELDS	0.500		0	0	0	NR	NR	0
ADDITIONAL ENVIRONME	NTAL RECORD	<u>s</u>						
Local Brownfield lists								
US BROWNFIELDS	0.500		0	0	0	NR	NR	0
Local Lists of Landfill / Waste Disposal Sites	' Solid							
WMUDS/SWAT SWRCY HAULERS INDIAN ODI DEBRIS REGION 9 ODI IHS OPEN DUMPS	0.500 0.500 TP 0.500 0.500 0.500 0.500		0 0 NR 0 0 0	0 0 NR 0 0 0 0	0 0 NR 0 0 0 0	NR NR NR NR NR NR	NR NR NR NR NR NR	0 0 0 0 0 0 0
Local Lists of Hazardou Contaminated Sites	us waste /							
US HIST CDL HIST Cal-Sites SCH CDL Toxic Pits CERS HAZ WASTE US CDL PFAS	TP 1.000 0.250 TP 1.000 0.250 TP 0.500		NR 0 1 NR 0 0 NR 0	NR 0 0 NR 0 0 NR 0	NR 0 NR 0 NR NR 0	NR 0 NR 0 NR NR NR	NR NR NR NR NR NR	0 0 1 0 0 0 0 0
Local Lists of Registere	ed Storage Tai	nks						
SWEEPS UST HIST UST CA FID UST CERS TANKS	0.250 0.250 0.250 0.250		0 0 0	0 0 0 0	NR NR NR NR	NR NR NR NR	NR NR NR NR	0 0 0 0
Local Land Records								
LIENS	TP		NR	NR	NR	NR	NR	0

Database	Search Distance (Miles)	Target Property	< 1/8	1/8 - 1/4	1/4 - 1/2	1/2 - 1	> 1	Total Plotted
LIENS 2 DEED	TP 0.500		NR 0	NR 0	NR 0	NR NR	NR NR	0 0
Records of Emergency I	Release Repo	orts						
HMIRS CHMIRS LDS MCS SPILLS 90	TP TP TP TP TP		NR NR NR NR NR	NR NR NR NR NR	NR NR NR NR NR	NR NR NR NR NR	NR NR NR NR NR	0 0 0 0
Other Ascertainable Rec	ords							
RCRA NonGen / NLR FUDS DOD SCRD DRYCLEANERS US FIN ASSUR EPA WATCH LIST 2020 COR ACTION TSCA TRIS SSTS ROD RMP RAATS PRP PADS ICIS FTTS MLTS COAL ASH DOE COAL ASH DOE COAL ASH EPA PCB TRANSFORMER RADINFO HIST FTTS DOT OPS CONSENT INDIAN RESERV FUSRAP UMTRA LEAD SMELTERS US AIRS US MINES ABANDONED MINES	0.250 1.000 1.000 0.500 TP TP 0.250 TP TP 1.000 TP TP TP TP TP TP TP TP TP TP		0 0 0 0 0 0 0 0 0 0 0 0 0 0 0 0 0 0 0	1 0 0 0 RR 0 RR 0 R RR RR RR RR NR NR NR NR 0 0 0 0	NR 0 0 0 RR RR NR 0 RR RR RR RR NR 0 R NR N	NR 0 0 NR NR NR 0 NR NR N	NR N	$ \begin{array}{c} 1 \\ 0 \\ 0 \\ 0 \\ 0 \\ 0 \\ 0 \\ 0 \\ 0 \\ 0 \\ 0 \\ 0 \\ 0 \\ 0 \\ 0 \\ 0 \\ 0 \\ 0 \\ 0 \\ 0 \\ 0 \\ 0 \\ 0 \\ 0 \\ 0 \\ 0 \\ 0 \\ 0 \\ 0 \\ 0 \\ 0 \\ 0 \\ 0 \\ 0 \\ 0 \\ 0 \\ 0 \\ 0 \\ 0 \\ 0 \\ 0 \\ 0 \\ 0 \\ 0 \\ 0 \\ 0 \\ 0 \\ 0 \\ 0 \\ 0 \\ 0 \\ 0 \\ 0 \\ 0 \\ 0 \\ 0 \\ 0 \\ 0 \\ 0 \\ 0 \\ 0 \\ 0 \\ 0 \\ 0 \\ 0 \\ 0 \\ 0 \\ 0 \\ 0 \\ 0 \\ 0 \\ 0 \\ 0 \\ 0 \\ 0 \\ 0 \\ 0 \\ 0 \\ 0 \\ 0 \\ 0 \\ 0 \\ 0 \\ 0 \\ 0 \\ 0 \\ 0 \\ 0 \\ 0 \\ 0 \\ 0 \\ 0 \\ 0 \\ 0 \\ 0 \\ 0 \\ 0 \\ 0 \\ 0 \\ 0 \\ 0 \\ 0 \\ 0 \\ 0 \\ 0 \\ 0 \\ 0 \\ 0 \\ 0 \\ 0 \\ 0 \\ 0 \\ 0 \\ 0 \\ 0 \\ 0 \\ 0 \\ 0 \\ 0 \\ 0 \\ 0 \\ 0 \\ 0 \\ 0 \\ 0 \\ 0 \\ 0 \\ 0 \\ 0 \\ 0 \\ 0 \\ 0 \\ 0 \\ 0 \\ 0 \\ 0 \\ 0 \\ 0 \\ 0 \\ 0 \\ 0 \\ 0 \\ 0 \\ 0 \\ 0 \\ 0 \\ 0 \\ 0 \\ 0 \\ 0 \\ 0 \\ 0 \\ 0 \\ 0 \\ 0 \\ 0 \\ 0 \\ 0 \\ 0 \\ 0 \\ 0 \\ 0 \\ 0 \\ 0 \\ 0 \\ 0 \\ 0 \\ 0 \\ 0 \\ 0 \\ 0 \\ 0 \\ 0 \\ 0 \\ 0 \\ 0 \\ 0 \\ 0 \\ 0 \\ 0 \\ 0 \\ 0 \\ 0 \\ 0 \\ 0 \\ 0 \\ 0 \\ 0 \\ 0 \\ 0 \\ 0 \\ 0 \\ 0 \\ 0 \\ 0 \\ 0 \\ 0 \\ 0 \\ 0 \\ 0 \\ 0 \\ 0 \\ 0 \\ $
FINDS ECHO DOCKET HWC UXO FUELS PROGRAM CA BOND EXP. PLAN Cortese CUPA Listings	TP TP 1.000 0.250 1.000 0.500 0.250		NR NR 0 0 0 0 0	NR NR 0 0 0 0 0	NR NR 0 NR 0 1 NR	NR NR 0 NR 0 NR NR	NR NR NR NR NR NR NR	0 0 0 0 0 1 0

	Search Distance (Miles)	Target Property	< 1/8 0	<u>1/8 - 1/4</u> 0	<u>1/4 - 1/2</u> NR	<u>1/2 - 1</u>	> 1	Total Plotted
DRYCLEANERS EMI	0.250 TP		NR	NR	NR	NR NR	NR NR	0 0
ENF	TP		NR	NR	NR	NR	NR	õ
Financial Assurance	TP		NR	NR	NR	NR	NR	0
HAZNET	TP		NR	NR	NR	NR	NR	0
ICE	TP		NR	NR	NR	NR	NR	0
HIST CORTESE	0.500		0	0	0	NR	NR	0
HWP	1.000		0	0	0	0	NR	0
HWT	0.250		0	0	NR	NR	NR	0
MINES	TP		NR	NR	NR	NR	NR	0
MWMP NPDES	0.250 TP		0 NR	0 NR	NR NR	NR NR	NR NR	0 0
PEST LIC	TP		NR	NR	NR	NR	NR	0
PROC	0.500		0	0	0	NR	NR	0
Notify 65	1.000		0	Ő	Ő	0	NR	Õ
UIC	TP		NR	NR	NR	NR	NR	0
UIC GEO	TP		NR	NR	NR	NR	NR	0
WASTEWATER PITS	0.500		0	0	0	NR	NR	0
WDS	TP		NR	NR	NR	NR	NR	0
WIP	0.250		0	0	NR	NR	NR	0
MILITARY PRIV SITES	TP		NR	NR	NR	NR	NR	0
PROJECT	TP TP		NR	NR	NR	NR	NR	0
WDR CIWQS	TP		NR NR	NR NR	NR NR	NR NR	NR NR	0 0
CERS	TP		NR	NR	NR	NR	NR	0
NON-CASE INFO	TP		NR	NR	NR	NR	NR	0
OTHER OIL GAS	TP		NR	NR	NR	NR	NR	Õ
PROD WATER PONDS	TP		NR	NR	NR	NR	NR	Õ
SAMPLING POINT	TP		NR	NR	NR	NR	NR	0
WELL STIM PROJ	TP		NR	NR	NR	NR	NR	0
HWTS	TP		NR	NR	NR	NR	NR	0
MINES MRDS	TP		NR	NR	NR	NR	NR	0
EDR HIGH RISK HISTORICA	L RECORDS							
EDR Exclusive Records								
EDR MGP	1.000		0	0	0	0	NR	0
EDR Hist Auto	0.250		0	0	NR	NR	NR	0
EDR Hist Cleaner	0.250		0	0	NR	NR	NR	0
- Totals		0	2	1	2	2	0	7

NOTES:

TP = Target Property

NR = Not Requested at this Search Distance

Sites may be listed in more than one database

Map ID	
Direction	
Distance	
Elevation	Site

MAP FINDINGS

Database(s) EPA

EDR ID Number EPA ID Number

1 SE < 1/8 0.093 mi. 493 ft.	PROPOSED BAY AVENUE - WI SW CORNER BAY AVENUE AN MORENO VALLEY, CA 92553		ENVIROSTOR SCH	S108407567 N/A
	Address:SiCity,State,Zip:MFacility ID:60Status:NStatus Date:07Site Code:40Site Type:SiSite Type Detailed:SiAcres:9NPL:NRegulatory Agencies:SiLead Agency:SiDivision Branch:SiSpecial Program:NRestricted Use:NSite Mgmt Req:NFunding:SiLatitude:33Longitude:-1APN:NPast Use:APotential COC:CConfirmed COC:30	O MBRP MBRP slam Shareef hahir Haddad outhern California Schools & Brownfields Outreach 1 1 ot reported O ONE SPECIFIED chool District 3.92011 17.1621 ONE SPECIFIED GRICULTURAL - LIVESTOCK, AGRICULTURAL - ORCH hlordane DDD DDE DDT D004-NO 30006-NO 30007-NO 30008-NO OIL 404733 Project Code (Site Code) 60000523 Envirostor ID Number PROJECT WIDE : Not reported : Environmental Oversight Agreement 01/30/2007 Not reported PROJECT WIDE		
	Completed Document Type: Completed Date: Comments:			
	Completed Area Name: Completed Sub Area Name Completed Document Type Completed Date: Comments:			

Map ID Direction Distance Elevation Site

Database(s)

EDR ID Number EPA ID Number

PROPOSED BAY AVENUE - WILMOT STREET SCHOOL SITE (Continued)

Completed Area Name:	PROJECT WIDE
Completed Sub Area Name:	Not reported
Completed Document Type:	Preliminary Endangerment Assessment Report
Completed Date:	07/25/2007
Comments:	Approval of PEA Report
Future Area Name:	Not reported

MAP FINDINGS

Future Sub Area Name:	Not reported
Future Document Type:	Not reported
Future Due Date:	Not reported
Schedule Area Name:	Not reported
Schedule Sub Area Name:	Not reported
Schedule Document Type:	Not reported
Schedule Due Date:	Not reported
Schedule Revised Date:	Not reported

SCH:

Name: Address: City,State,Zip: Facility ID: Site Type: Site Type Detail: Site Mgmt. Req.: Acres: National Priorities List: Cleanup Oversight Agencies: Lead Agency: Lead Agency Description: Project Manager: Supervisor: Division Branch: Site Code: Assembly: Senate: Special Program Status: Status Date: Restricted Use: Funding: Latitude: Longitude: APN: Past Use: Potential COC: Confirmed COC: Potential Description: Alias Name: Alias Type: Alias Name:	PROPOSED BAY AVENUE - WILMOT STREET SCHOOL SITE SW CORNER BAY AVENUE AND WILMOT STREET MORENO VALLEY, CA 92553 60000523 School Investigation School NONE SPECIFIED 9.1 NO SMBRP SMBRP DTSC - Site Cleanup Program Aslam Shareef Shahir Haddad Southern California Schools & Brownfields Outreach 404733 61 31 Not reported No Further Action 07/27/2007 NO School District 33.92011 -117.1621 NONE SPECIFIED AGRICULTURAL - LIVESTOCK, AGRICULTURAL - ORCHARD Chlordane, DDD, DDE, DDT 30004-NO, 30006-NO, 30007-NO, 30008-NO SOIL 404733 Project Code (Site Code) 60000523
	60000523
Alias Type:	Envirostor ID Number
Completed Info: Completed Area Name: Completed Sub Area Name: Completed Document Type:	PROJECT WIDE Not reported Environmental Oversight Agreement

MAP FINDINGS

Database(s)

EDR ID Number EPA ID Number

	PROPOSED BAY AVENUE - WIL		S108407567	
	Completed Date: Comments:	01/30/2007 Not reported		
	Completed Area Name: Completed Sub Area Name: Completed Document Type: Completed Date: Comments:	PROJECT WIDE Not reported Cost Recovery Closeout Memo 08/09/2007 CRU Memo		
	Completed Area Name: Completed Sub Area Name: Completed Document Type: Completed Date: Comments:	PROJECT WIDE Not reported Preliminary Endangerment Assessment Report 03/16/2007 TM approved originally approved 03/16/2007.		
	Completed Area Name: Completed Sub Area Name: Completed Document Type: Completed Date: Comments:	PROJECT WIDE Not reported Preliminary Endangerment Assessment Report 07/25/2007 Approval of PEA Report		
	Future Area Name: Future Sub Area Name: Future Document Type: Future Due Date: Schedule Area Name: Schedule Sub Area Name: Schedule Document Type: Schedule Due Date: Schedule Revised Date:	Not reported Not reported Not reported Not reported Not reported Not reported Not reported Not reported Not reported		
2 SE 1/8-1/4 0.180 mi. 951 ft.	NATALIE HADDAD 28790 STEVENS AVE MORENO VALLEY, CA 92555		RCRA NonGen / NLR	1026162104 CAC003062089
Soft ft. Relative: Lower Actual: 1627 ft.	RCRA NonGen / NLR: Date Form Received by Ager Handler Name: Handler Address: Handler City,State,Zip: EPA ID: Contact Name: Contact Address: Contact City,State,Zip: Contact Telephone: Contact Telephone: Contact Fax: Contact Fax: Contact Email: Contact Title: EPA Region: Land Type: Federal Waste Generator De Non-Notifier: Biennial Report Cycle: Accessibility: Active Site Indicator: State District Owner:	NATALIE HADDAD 28790 ST MORENC CAC0030 NATALIE 28790 ST MORENC 951-315- Not repor SHAY@J Not repor 09 Not repor	HADDAD EVENS AVE VALLEY, CA 92555-8222 5867 ted ICENVIRONMENTALINC.(ted ted ted ted ted ted ted ted	2

MAP FINDINGS

EDR ID Number EPA ID Number Database(s)

NATALIE HADDAD (Continued)

ALIE HADDAD (Continued)	
State District:	Not reported
Mailing Address:	28790 STEVENS AVE
Mailing City,State,Zip:	MORENO VALLEY, CA 92555-8222
Owner Name:	NATALIE HADDAD
Owner Type:	Other
Operator Name:	NATALIE HADDAD
Operator Type:	Other
Short-Term Generator Activity:	No
Importer Activity:	No
Mixed Waste Generator:	No
Transporter Activity:	No
Transfer Facility Activity:	No
Recycler Activity with Storage:	No
Small Quantity On-Site Burner Exemption:	No
Smelting Melting and Refining Furnace Exemption:	No
Underground Injection Control:	No
Off-Site Waste Receipt:	No
Universal Waste Indicator:	No
Universal Waste Destination Facility:	No
Federal Universal Waste:	No
Active Site Fed-Reg Treatment Storage and Disposal Facility:	Not reported
Active Site Converter Treatment storage and Disposal Facility:	Not reported
Active Site State-Reg Treatment Storage and Disposal Facility:	Not reported
Active Site State-Reg Handler:	
Federal Facility Indicator:	Not reported
Hazardous Secondary Material Indicator:	N
Sub-Part K Indicator:	Not reported
Commercial TSD Indicator:	No
Treatment Storage and Disposal Type:	Not reported
2018 GPRA Permit Baseline:	Not on the Baseline
2018 GPRA Renewals Baseline:	Not on the Baseline
Permit Renewals Workload Universe:	Not reported
Permit Workload Universe:	Not reported
Permit Progress Universe:	Not reported
Post-Closure Workload Universe:	Not reported
Closure Workload Universe:	Not reported
202 GPRA Corrective Action Baseline:	No
Corrective Action Workload Universe:	No
Subject to Corrective Action Universe:	No
Non-TSDFs Where RCRA CA has Been Imposed Universe:	No
TSDFs Potentially Subject to CA Under 3004 (u)/(v) Universe:	No
TSDFs Only Subject to CA under Discretionary Auth Universe:	No
Corrective Action Priority Ranking:	No NCAPS ranking
Environmental Control Indicator:	No
Institutional Control Indicator: Human Exposure Controls Indicator:	No
•	N/A N/A
Groundwater Controls Indicator:	
Operating TSDF Universe: Full Enforcement Universe:	Not reported
	Not reported
Significant Non-Complier Universe:	No
Unaddressed Significant Non-Complier Universe: Addressed Significant Non-Complier Universe:	No No
-	No
Significant Non-Complier With a Compliance Schedule Universe: Financial Assurance Required:	Not reported
Handler Date of Last Change:	2020-04-08 18:59:28.0
Recognized Trader-Importer:	No
Recognized Trader-Exporter:	No
Rooginzou Hauer Exponen.	110

1026162104

N

MAP FINDINGS

Database(s)

EDR ID Number EPA ID Number

1026162104

NATALIE HADDAD	(Continued)
----------------	-------------

Importer of Spent Lead Acid Batteries:	No
Exporter of Spent Lead Acid Batteries:	No
Recycler Activity Without Storage:	No
Manifest Broker:	No
Sub-Part P Indicator:	No

Handler - Owner Operator: Owner/Operator Indicator: Owner/Operator Name: Legal Status: Date Became Current: Date Ended Current: Owner/Operator Address: Owner/Operator City,State,Zip: Owner/Operator Telephone: Owner/Operator Telephone Ext: Owner/Operator Fax: Owner/Operator Email:

Owner/Operator Indicator: Owner/Operator Name: Legal Status: Date Became Current: Date Ended Current: Owner/Operator Address: Owner/Operator City,State,Zip: Owner/Operator Telephone: Owner/Operator Telephone Ext: Owner/Operator Fax: Owner/Operator Email:

Historic Generators: Receive Date:	
Handler Name: NATALIE HADD	AD
Federal Waste Generator Description:	
State District Owner:	
Large Quantity Handler of Universal Was	ste:
Recognized Trader Importer:	
Recognized Trader Exporter:	
Spent Lead Acid Battery Importer:	
Spent Lead Acid Battery Exporter:	
Current Record:	
Non Storage Recycler Activity:	
Electronic Manifest Broker:	

Owner NATALIE HADDAD Other Not reported 28790 STEVENS AVE MORENO VALLEY, CA 92555-8222 951-315-5867 Not reported Not reported Not reported

Operator NATALIE HADDAD Other Not reported 28790 STEVENS AVE MORENO VALLEY, CA 92555-8222 951-315-5867 Not reported Not reported Not reported

2020-04-01 00:00:00.0

Not a generator, verified Not reported No No No No Yes Not reported Not reported

List of NAICS Codes and Descriptions: NAICS Code: 56299 NAICS Description: ALL O

ALL OTHER WASTE MANAGEMENT SERVICES

Facility Has Received Notices of Violations: Violations:

No Violations Found

Evaluation Action Summary: Evaluations:

No Evaluations Found

Database(s)

EDR ID Number EPA ID Number

3 SE 1/4-1/2 0.456 mi. 2408 ft.	EASTER MARKET 29010 ALESSANDRO BLVD MORENO VALLEY, CA 92555	LUST U003802464 UST N/A SWEEPS UST Cortese
Relative: Lower Actual: 1600 ft.	RIVERSIDE CO. LUST: Name: Address: City,State,Zip: Region: Facility ID: Employee: Site Closed: Case Type: Facility Status: Casetype Decode: Fstatus Decode:	EASTER MARKET 29010 ALESSANDRO BLVD MORENO VALLEY, CA RIVERSIDE 200521354 Boltinghous-LOP Yes Soil only closed/action completed Soil only is impacted Closed/Action completed
	LUST: Name: Address: City,State,Zip: Lead Agency: Case Type: Geo Track: Global Id: Latitude: Longitude: Status: Status Date: Case Worker: RB Case Number: Local Agency: File Location: Local Case Number: Potential Media Affect: Potential Contaminants of Consiste History:	EASTER MARKET 29010 ALESSANDRO BLVD MORENO VALLEY, CA 92555 RIVERSIDE COUNTY LOP LUST Cleanup Site http://geotracker.waterboards.ca.gov/profile_report.asp?global_id=T0606584544 70606584544 33.917416 -117.156507 Completed - Case Closed 10/05/2005 SCB Not reported RIVERSIDE COUNTY LOP Not reported 200521354 Soil oncern: Gasoline Not reported
	LUST: Global Id: Contact Type: Contact Name: Organization Name: Address: City: Email: Phone Number: Global Id: Contact Type: Contact Name: Organization Name: Address: City: Email: Phone Number:	T0606584544 Regional Board Caseworker ROSE SCOTT SANTA ANA RWQCB (REGION 8) 3737 MAIN STREET, SUITE 500 RIVERSIDE rose.scott@waterboards.ca.gov 9513206375 T0606584544 Local Agency Caseworker SHARON BOLTINGHOUSE RIVERSIDE COUNTY LOP 3880 LEMON ST SUITE 200 RIVERSIDE sbolting@rivco.org 9519558980

Database(s)

EDR ID Number EPA ID Number

EASTER MARKET (Continued)

LUST: T0606584544 Global Id: ENFORCEMENT Action Type: Date: 10/05/2005 Action: File review Global Id: T0606584544 Other Action Type: Date: 03/30/2005 Action: Leak Discovery Global Id: T0606584544 Action Type: Other 03/30/2005 Date: Action: Leak Reported Global Id: T0606584544 Action Type: REMEDIATION Date: 03/30/2005 Other (Use Description Field) Action: LUST: T0606584544 Global Id: Open - Case Begin Date Status: 03/30/2005 Status Date: Global Id: T0606584544 Completed - Case Closed Status: 10/05/2005 Status Date: **RIVERSIDE CO. UST:** EASTER MARKET Name: 29010 ALESSANDRO BLVD Address: MORENO VALLEY, CA 92555 City,State,Zip: Region: RIVERSIDE Total Tanks: 2 UST: EASTER MARKET Name: Address: 29010 ALESSANDRO BLVD City,State,Zip: MORENO VALLEY, CA 92555 Facility ID: FA0014186 Permitting Agency: Riverside County Department of Environmental Health Latitude: 33.9175 Longitude: -117.15637 Name: EASTER MARKET 29010 ALESSANDRO BLVD Address: City,State,Zip: MORENO VALLEY, CA 92555 Facility ID: FA0052535 Permitting Agency: Riverside County Department of Environmental Health Latitude: 33.9175 Longitude: -117.15637

U003802464

Database(s)

EDR ID Number EPA ID Number

EASTER MARKET (Continued)

SWEEPS UST: Name: Address: City: Status: Comp Number: Number: Board Of Equalization: Referral Date: Action Date: Created Date: Owner Tank Id: SWRCB Tank Id: Tank Status: Capacity: Active Date: Tank Use: STG: Content: Number Of Tanks:	EASTER MARKET 29010 ALESSANDRO BLVD MORENO VALLEY Active 88 2 Not reported 10-29-92 10-29-92 12-15-88 001166 33-000-000088-000001 A 10000 10-29-92 M.V. FUEL P REG UNLEADED 2
Name: Address: City: Status: Comp Number: Number: Board Of Equalization: Referral Date: Action Date: Created Date: Owner Tank Id: SWRCB Tank Id: Tank Status: Capacity: Active Date: Tank Use: STG: Content: Number Of Tanks:	EASTER MARKET 29010 ALESSANDRO BLVD MORENO VALLEY Active 88 2 Not reported 10-29-92 10-29-92 12-15-88 001166 33-000-000088-000002 A 10000 10-29-92 M.V. FUEL P LEADED Not reported
CORTESE: Name: Address: City,State,Zip: Region: Envirostor Id: Global ID: Site/Facility Type: Cleanup Status: Status Date: Site Code: Latitude: Longitude: Owner: Enf Type:	EASTER MARKET 29010 ALESSANDRO BLVD MORENO VALLEY, CA 92555 CORTESE Not reported T0606584544 LUST CLEANUP SITE COMPLETED - CASE CLOSED Not reported Not reported Not reported Not reported Not reported Not reported Not reported Not reported Not reported

U003802464

Database(s)

EDR ID Number EPA ID Number

	EASTER MARKET (Continu	ued)	U003802464
	Swat R: Flag: Order No: Waste Discharge Syste Effective Date: Region 2: WID Id: Solid Waste Id No: Waste Management Uit File Name:	Not reported active Not reported m No: Not reported Not reported Not reported Not reported Not reported Not reported Not reported	
4 NE 1/2-1 0.628 mi. 3315 ft.	EUCALYPTUS HIGH SCHOO REDLANDS BOULEVARD/E MORENO VALLEY, CA 925	EUCALYPTUS AVENUE SCH	S107770253 N/A
Relative:	ENVIROSTOR:		
Higher Actual:	Name: Address:	EUCALYPTUS HIGH SCHOOL #5 SITE REDLANDS BOULEVARD/EUCALYPTUS AVENUE	
1707 ft.	City,State,Zip: Facility ID: Status: Status Date: Site Code: Site Type: Site Type Detailed: Acres:	MORENO VALLEY, CA 92553 60000326 No Further Action 02/06/2007 404711 School Investigation School 70	
	NPL: Regulatory Agencies:	NO SMBRP	
	Lead Agency:	SMBRP	
	Program Manager:	Not reported	
	Supervisor: Division Branch:	Yolanda Garza Southern California Schools & Brownfields Outreach	
	Assembly:	75	
	Senate:	28	
	Special Program:	Not reported	
	Restricted Use: Site Mgmt Req:	NO NONE SPECIFIED	
	Funding:	School District	
	Latitude:	33.5603	
	Longitude: APN:	-117.0939 NONE SPECIFIED	
	Past Use:	AGRICULTURAL - ORCHARD, AGRICULTURAL - ROW CROPS, RESIDEN	FIAL AREA
	Potential COC:	Arsenic Chlordane DDD DDE DDT Endrin Lead Mercury (elemental Silver Toxaphene Aldrin Antimony and compounds Barium and compounds Beryllium and compounds Cadmium and compounds Chromium III Chromium VI Cobalt Copper and compounds Dieldrin Endosulfan Heptachlor Lead,	
	Confirmed COC:	Organic (tetraethyl lead Methoxychlor Molybdenum Nickel Selenium Thallium and compounds Vanadium and compounds Zinc 30515-NO 30542-NO 30021-NO 30023-NO 30043-NO 30058-NO 30067-NO 30080-NO 30108-NO 30152-NO 30153-NO 30154-NO 30156-NO 30207-NO 30261-NO 30308-NO 30343-NO 30367-NO 30402-NO 30407-NO 30001-NO 30004-NO 30006-NO 30007-NO 30008-NO 30010-NO 30013-NO 30014-NO Contaminants found 30587-NO 30594-NO	No
	Potential Description:	SOIL 404744	
	Alias Name: Alias Type:	404711 Project Code (Site Code)	

Database(s)

EDR ID Number EPA ID Number

EUCALYPTUS HIGH SCHOOL #5 SITE (Continued) Alias Name: 60000326 Alias Type: Envirostor ID Number Completed Info: Completed Area Name: PROJECT WIDE PROJECT WIDE

Completed Sub Area Name: Not reported Completed Document Type: Preliminary Endangerment Assessment Workplan Completed Date: 08/15/2006 Comments: PEA Tech Memo approved. Completed Area Name: PROJECT WIDE Completed Sub Area Name: Not reported Completed Document Type: Preliminary Endangerment Assessment Report Completed Date: 02/05/2007 Comments: Revised Draft PEA approved 02/05/07. Completed Area Name: PROJECT WIDE Completed Sub Area Name: Not reported Completed Document Type: **Environmental Oversight Agreement** Completed Date: 06/15/2006 Comments: Not reported PROJECT WIDE Completed Area Name: Completed Sub Area Name: Not reported

Completed Area Name: PROJECT WIDE Completed Sub Area Name: Not reported Completed Document Type: Cost Recovery Closeout Memo Completed Date: 02/06/2007 Comments: CRU memo prepared and submitted to Cost Recovery Unit 02/06/07. Future Area Name: Not reported

Future Sub Area Name: Not reported Not reported Future Document Type: Future Due Date: Not reported Schedule Area Name: Not reported Schedule Sub Area Name: Not reported Schedule Document Type: Not reported Not reported Schedule Due Date: Not reported Schedule Revised Date:

SCH:

Name: Address:	EUCALYPTUS HIGH SCHOOL #5 SITE REDLANDS BOULEVARD/EUCALYPTUS AVENUE
City,State,Zip:	MORENO VALLEY, CA 92553
Facility ID:	60000326
Site Type:	School Investigation
Site Type Detail:	School
Site Mgmt. Req.:	NONE SPECIFIED
Acres:	70
National Priorities List:	NO
Cleanup Oversight Agencies:	SMBRP
Lead Agency:	SMBRP
Lead Agency Description:	DTSC - Site Cleanup Program
Project Manager:	Not reported
Supervisor:	Yolanda Garza
Division Branch:	Southern California Schools & Brownfields Outreach
Site Code:	404711
Assembly:	75

S107770253

Database(s)

EDR ID Number EPA ID Number

S107770253

EUCALYPTUS HIGH SCHOOL #5	SITE (Continued)	S107770253
Senate:	28	
••••••		
Special Program Status:	Not reported	
Status:	No Further Action	
Status Date:	02/06/2007	
Restricted Use:	NO	
Funding:	School District	
Latitude:	33.5603	
Longitude:	-117.0939	
APN:	NONE SPECIFIED	
Past Use:	AGRICULTURAL - ORCHARD, AGRICULTURAL - ROW CROPS	
Potential COC:	Arsenic, Arsenic, Chlordane, DDD, DDE, DDT, Endrin, Lead, Mer	
	(elemental, Silver, Toxaphene, Aldrin, Antimony and compounds,	
	and compounds, Beryllium and compounds, Cadmium and compo	
	Chromium III, Chromium VI, Cobalt, Copper and compounds, Die	
	Endosulfan, Heptachlor, Lead, Organic (tetraethyl lead, Methoxyc	
	Molybdenum, Nickel, Selenium, Thallium and compounds, Vanad	lium and
	compounds, Zinc	
Confirmed COC:	30515-NO, 30542-NO, 30021-NO, 30023-NO, 30043-NO, 30058-	-NO,
	30067-NO, 30080-NO, 30108-NO, 30152-NO, 30153-NO, 30154-	-NO, 30156-NO,
	30207-NO, 30261-NO, 30308-NO, 30343-NO, 30367-NO, 30402-	-NO, 30407-NO,
	30001-NO, 30004-NO, 30006-NO, 30007-NO, 30008-NO, 30010-	-NO, 30013-NO,
	30014-NO, No Contaminants found, 30587-NO, 30594-NO	
Potential Description:	SOIL	
Alias Name:	404711	
Alias Type:	Project Code (Site Code)	
Alias Name:	60000326	
Alias Type:	Envirostor ID Number	
Completed Info		
Completed Info: Completed Area Name:	PROJECT WIDE	
•		
Completed Sub Area Name:	Not reported	
Completed Document Type:	Preliminary Endangerment Assessment Workplan	
Completed Date:	08/15/2006	
Comments:	PEA Tech Memo approved.	
Completed Area Name:	PROJECT WIDE	
Completed Sub Area Name:	Not reported	
Completed Document Type:	Preliminary Endangerment Assessment Report	
Completed Date:	02/05/2007	
Comments:	Revised Draft PEA approved 02/05/07.	
Completed Area Name:	PROJECT WIDE	
Completed Sub Area Name:	Not reported	
Completed Document Type:	Environmental Oversight Agreement	
Completed Date:	06/15/2006	
Comments:	Not reported	
Completed Area Name:	PROJECT WIDE	
Completed Sub Area Name:		
•	Not reported	
Completed Document Type:	Cost Recovery Closeout Memo	
Completed Date:	02/06/2007	107
Comments:	CRU memo prepared and submitted to Cost Recovery Unit 02/06	WU7.
Future Area Name:	Not reported	
Future Sub Area Name:	Not reported	
Future Document Type:	Not reported	
Future Due Date:	Not reported	
Schedule Area Name:	Not reported	
Concourte Area Name.		

Map ID Direction	ĺ	MAP FINDINGS		
Distance Elevation	Site		Database(s)	EDR ID Number EPA ID Number
	EUCALYPTUS HIGH SCHOOI Schedule Sub Area Name Schedule Document Type Schedule Due Date: Schedule Revised Date:	: Not reported		S107770253
5 South 1/2-1 0.735 mi. 3882 ft.	PROPOSED CACTUS AVENU WILMOT/CACTUS MORENO VALLEY, CA 92555	E & WILMOT STREET ELEMENTARY	ENVIROSTOR SCH	S118757123 N/A
Sooz II. Relative: Lower Actual: 1570 ft.	Facility ID: Status: Status Date: Site Code: Site Type: Site Type Detailed: Acres: NPL: Regulatory Agencies: Lead Agency: Program Manager: Supervisor: Division Branch: Assembly: Senate: Special Program: Restricted Use: Site Mgmt Req: Funding: Latitude: Longitude: APN: Past Use: Potential COC: Confirmed COC:	 Cost Recovery Closeout Memo 11/29/2006 Not reported PROJECT WIDE Not reported 	LEMENTARY SCHOO	

Map ID Direction		MAP FINDINGS	
Distance Elevation	Site		Database(s)
	PROPOSED CACTUS AVENUE	& WILMOT STREET ELEMENTARY SCHOOL (Continued)
	Future Area Name:	Not reported	
	Future Sub Area Name:	Not reported	
	Future Document Type:	Not reported	
	Future Due Date:	Not reported	
	Schedule Area Name:	Not reported	
	Schedule Sub Area Name:	Not reported	
	Schedule Document Type:	Not reported	
		•••	

Not reported

Not reported

SCH:

Schedule Due Date:

Schedule Revised Date:

	Name: Address: City,State,Zip: Facility ID: Site Type: Site Type Detail: Site Mgmt. Req.: Acres:	PROPOSED CACTUS AVENUE & WILMOT STREET ELEMENTARY SCHOOL WILMOT/CACTUS MORENO VALLEY, CA 92555 60000476 School Investigation School NONE SPECIFIED 10
	National Priorities List:	NO
	Cleanup Oversight Agencies: Lead Agency:	SMBRP SMBRP
	Lead Agency Description:	DTSC - Site Cleanup Program
	Project Manager:	Aslam Shareef
	Supervisor:	Shahir Haddad
	Division Branch:	Southern California Schools & Brownfields Outreach
	Site Code:	404726
	Assembly:	61
	Senate:	31
	Special Program Status:	Not reported
	Status:	No Action Required
	Status Date:	11/28/2006
	Restricted Use:	NO Sekael District
	Funding:	School District
	Latitude:	33.9105
	Longitude: APN:	-117.1616 NONE SPECIFIED
	Past Use:	NONE
	Potential COC:	NONE SPECIFIED, No Contaminants found
	Confirmed COC:	No Contaminants found
	Potential Description:	NMA
	Alias Name:	404726
	Alias Type:	Project Code (Site Code)
	Alias Name:	60000476
	Alias Type:	Envirostor ID Number
<u> </u>	ampleted info:	
Co	Completed Info: Completed Area Name:	PROJECT WIDE
	Completed Sub Area Name:	Not reported
	Completed Document Type:	Cost Recovery Closeout Memo
	Completed Date:	11/29/2006
	Comments:	Not reported
	Completed Area Name:	PROJECT WIDE
	Completed Sub Area Name:	Not reported
	Completed Document Type:	Phase 1
	,	

EDR ID Number

EPA ID Number

S118757123

EDR ID Number Database(s) EPA ID Number

PROPOSED CACTUS AVENUE & WILMOT STREET ELEMENTARY SCHOOL (Continued)

11/28/2006

S118757123

e empiete a Bater	, _0, _000
Comments:	Not reported
Future Area Name:	Not reported
Future Sub Area Name:	Not reported
Future Document Type:	Not reported
Future Due Date:	Not reported
Schedule Area Name:	Not reported
Schedule Sub Area Name:	Not reported
Schedule Document Type:	Not reported
Schedule Due Date:	Not reported
Schedule Revised Date:	Not reported

Completed Date:

Count: 0 records.

ORPHAN SUMMARY

City	EDR ID	Site Name	Site Address	Zip	Database(s)

NO SITES FOUND

To maintain currency of the following federal and state databases, EDR contacts the appropriate governmental agency on a monthly or quarterly basis, as required.

Number of Days to Update: Provides confirmation that EDR is reporting records that have been updated within 90 days from the date the government agency made the information available to the public.

STANDARD ENVIRONMENTAL RECORDS

Federal NPL site list

NPL: National Priority List

National Priorities List (Superfund). The NPL is a subset of CERCLIS and identifies over 1,200 sites for priority cleanup under the Superfund Program. NPL sites may encompass relatively large areas. As such, EDR provides polygon coverage for over 1,000 NPL site boundaries produced by EPA's Environmental Photographic Interpretation Center (EPIC) and regional EPA offices.

Date of Government Version: 12/30/2020 Date Data Arrived at EDR: 01/14/2021 Date Made Active in Reports: 02/09/2021 Number of Days to Update: 26 Source: EPA Telephone: N/A Last EDR Contact: 04/01/2021 Next Scheduled EDR Contact: 07/12/2021 Data Release Frequency: Quarterly

NPL Site Boundaries

Sources:

EPA's Environmental Photographic Interpretation Center (EPIC) Telephone: 202-564-7333

EPA Region 1 Telephone 617-918-1143

EPA Region 3 Telephone 215-814-5418

EPA Region 4 Telephone 404-562-8033

EPA Region 5 Telephone 312-886-6686

EPA Region 10 Telephone 206-553-8665 EPA Region 6 Telephone: 214-655-6659

EPA Region 7 Telephone: 913-551-7247

EPA Region 8 Telephone: 303-312-6774

EPA Region 9 Telephone: 415-947-4246

Proposed NPL: Proposed National Priority List Sites

A site that has been proposed for listing on the National Priorities List through the issuance of a proposed rule in the Federal Register. EPA then accepts public comments on the site, responds to the comments, and places on the NPL those sites that continue to meet the requirements for listing.

Date of Government Version: 12/30/2020 Date Data Arrived at EDR: 01/14/2021 Date Made Active in Reports: 02/09/2021 Number of Days to Update: 26 Source: EPA Telephone: N/A Last EDR Contact: 04/01/2021 Next Scheduled EDR Contact: 07/12/2021 Data Release Frequency: Quarterly

NPL LIENS: Federal Superfund Liens

Federal Superfund Liens. Under the authority granted the USEPA by CERCLA of 1980, the USEPA has the authority to file liens against real property in order to recover remedial action expenditures or when the property owner received notification of potential liability. USEPA compiles a listing of filed notices of Superfund Liens.

Date of Government Version: 10/15/1991 Date Data Arrived at EDR: 02/02/1994 Date Made Active in Reports: 03/30/1994 Number of Days to Update: 56 Source: EPA Telephone: 202-564-4267 Last EDR Contact: 08/15/2011 Next Scheduled EDR Contact: 11/28/2011 Data Release Frequency: No Update Planned

Federal Delisted NPL site list

Delisted NPL: National Priority List Deletions

The National Oil and Hazardous Substances Pollution Contingency Plan (NCP) establishes the criteria that the EPA uses to delete sites from the NPL. In accordance with 40 CFR 300.425.(e), sites may be deleted from the NPL where no further response is appropriate.

Date of Government Version: 12/30/2020 Date Data Arrived at EDR: 01/14/2021 Date Made Active in Reports: 02/09/2021 Number of Days to Update: 26 Source: EPA Telephone: N/A Last EDR Contact: 04/01/2021 Next Scheduled EDR Contact: 07/12/2021 Data Release Frequency: Quarterly

Federal CERCLIS list

FEDERAL FACILITY: Federal Facility Site Information listing

A listing of National Priority List (NPL) and Base Realignment and Closure (BRAC) sites found in the Comprehensive Environmental Response, Compensation and Liability Information System (CERCLIS) Database where EPA Federal Facilities Restoration and Reuse Office is involved in cleanup activities.

Date of Government Version: 04/03/2019 Date Data Arrived at EDR: 04/05/2019 Date Made Active in Reports: 05/14/2019 Number of Days to Update: 39 Source: Environmental Protection Agency Telephone: 703-603-8704 Last EDR Contact: 03/30/2021 Next Scheduled EDR Contact: 07/12/2021 Data Release Frequency: Varies

SEMS: Superfund Enterprise Management System

SEMS (Superfund Enterprise Management System) tracks hazardous waste sites, potentially hazardous waste sites, and remedial activities performed in support of EPA's Superfund Program across the United States. The list was formerly know as CERCLIS, renamed to SEMS by the EPA in 2015. The list contains data on potentially hazardous waste sites that have been reported to the USEPA by states, municipalities, private companies and private persons, pursuant to Section 103 of the Comprehensive Environmental Response, Compensation, and Liability Act (CERCLA). This dataset also contains sites which are either proposed to or on the National Priorities List (NPL) and the sites which are in the screening and assessment phase for possible inclusion on the NPL.

Date of Government Version: 12/30/2020 Date Data Arrived at EDR: 01/14/2021 Date Made Active in Reports: 02/18/2021 Number of Days to Update: 35 Source: EPA Telephone: 800-424-9346 Last EDR Contact: 04/01/2021 Next Scheduled EDR Contact: 07/26/2021 Data Release Frequency: Quarterly

Federal CERCLIS NFRAP site list

SEMS-ARCHIVE: Superfund Enterprise Management System Archive

SEMS-ARCHIVE (Superfund Enterprise Management System Archive) tracks sites that have no further interest under the Federal Superfund Program based on available information. The list was formerly known as the CERCLIS-NFRAP, renamed to SEMS ARCHIVE by the EPA in 2015. EPA may perform a minimal level of assessment work at a site while it is archived if site conditions change and/or new information becomes available. Archived sites have been removed and archived from the inventory of SEMS sites. Archived status indicates that, to the best of EPA's knowledge, assessment at a site has been completed and that EPA has determined no further steps will be taken to list the site on the National Priorities List (NPL), unless information indicates this decision was not appropriate or other considerations require a recommendation for listing at a later time. The decision does not necessarily mean that there is no hazard associated with a given site; it only means that. based upon available information, the location is not judged to be potential NPL site.

Date of Government Version: 12/30/2020 Date Data Arrived at EDR: 01/14/2021 Date Made Active in Reports: 02/18/2021 Number of Days to Update: 35 Source: EPA Telephone: 800-424-9346 Last EDR Contact: 04/01/2021 Next Scheduled EDR Contact: 07/26/2021 Data Release Frequency: Quarterly

Federal RCRA CORRACTS facilities list

CORRACTS: Corrective Action Report

CORRACTS identifies hazardous waste handlers with RCRA corrective action activity.

Date of Government Version: 12/14/2020	Source: EPA
Date Data Arrived at EDR: 12/17/2020	Telephone: 800-424-9346
Date Made Active in Reports: 12/22/2020	Last EDR Contact: 03/23/2021
Number of Days to Update: 5	Next Scheduled EDR Contact: 07/05/2021
	Data Release Frequency: Quarterly

Federal RCRA non-CORRACTS TSD facilities list

RCRA-TSDF: RCRA - Treatment, Storage and Disposal

RCRAInfo is EPA's comprehensive information system, providing access to data supporting the Resource Conservation and Recovery Act (RCRA) of 1976 and the Hazardous and Solid Waste Amendments (HSWA) of 1984. The database includes selective information on sites which generate, transport, store, treat and/or dispose of hazardous waste as defined by the Resource Conservation and Recovery Act (RCRA). Transporters are individuals or entities that move hazardous waste from the generator offsite to a facility that can recycle, treat, store, or dispose of the waste. TSDFs treat, store, or dispose of the waste.

Date of Government Version: 12/14/2020 Date Data Arrived at EDR: 12/17/2020 Date Made Active in Reports: 12/22/2020 Number of Days to Update: 5 Source: Environmental Protection Agency Telephone: (415) 495-8895 Last EDR Contact: 03/23/2021 Next Scheduled EDR Contact: 07/05/2021 Data Release Frequency: Quarterly

Federal RCRA generators list

RCRA-LQG: RCRA - Large Quantity Generators

RCRAInfo is EPA's comprehensive information system, providing access to data supporting the Resource Conservation and Recovery Act (RCRA) of 1976 and the Hazardous and Solid Waste Amendments (HSWA) of 1984. The database includes selective information on sites which generate, transport, store, treat and/or dispose of hazardous waste as defined by the Resource Conservation and Recovery Act (RCRA). Large quantity generators (LQGs) generate over 1,000 kilograms (kg) of hazardous waste, or over 1 kg of acutely hazardous waste per month.

Date of Government Version: 12/14/2020 Date Data Arrived at EDR: 12/17/2020 Date Made Active in Reports: 12/22/2020 Number of Days to Update: 5 Source: Environmental Protection Agency Telephone: (415) 495-8895 Last EDR Contact: 03/23/2021 Next Scheduled EDR Contact: 07/05/2021 Data Release Frequency: Quarterly

RCRA-SQG: RCRA - Small Quantity Generators

RCRAInfo is EPA's comprehensive information system, providing access to data supporting the Resource Conservation and Recovery Act (RCRA) of 1976 and the Hazardous and Solid Waste Amendments (HSWA) of 1984. The database includes selective information on sites which generate, transport, store, treat and/or dispose of hazardous waste as defined by the Resource Conservation and Recovery Act (RCRA). Small quantity generators (SQGs) generate between 100 kg and 1,000 kg of hazardous waste per month.

Date of Government Version: 12/14/2020 Date Data Arrived at EDR: 12/17/2020 Date Made Active in Reports: 12/22/2020 Number of Days to Update: 5 Source: Environmental Protection Agency Telephone: (415) 495-8895 Last EDR Contact: 03/23/2021 Next Scheduled EDR Contact: 07/05/2021 Data Release Frequency: Quarterly

RCRA-VSQG: RCRA - Very Small Quantity Generators (Formerly Conditionally Exempt Small Quantity Generators) RCRAInfo is EPA's comprehensive information system, providing access to data supporting the Resource Conservation and Recovery Act (RCRA) of 1976 and the Hazardous and Solid Waste Amendments (HSWA) of 1984. The database includes selective information on sites which generate, transport, store, treat and/or dispose of hazardous waste as defined by the Resource Conservation and Recovery Act (RCRA). Very small quantity generators (VSQGs) generate less than 100 kg of hazardous waste, or less than 1 kg of acutely hazardous waste per month.

Date of Government Version: 12/14/2020 Date Data Arrived at EDR: 12/17/2020 Date Made Active in Reports: 12/22/2020 Number of Days to Update: 5 Source: Environmental Protection Agency Telephone: (415) 495-8895 Last EDR Contact: 03/23/2021 Next Scheduled EDR Contact: 07/05/2021 Data Release Frequency: Quarterly

Federal institutional controls / engineering controls registries

LUCIS: Land Use Control Information System

LUCIS contains records of land use control information pertaining to the former Navy Base Realignment and Closure properties.

Date of Government Version: 02/09/2021Source: DepDate Data Arrived at EDR: 02/11/2021Telephone:Date Made Active in Reports: 03/22/2021Last EDR CoNumber of Days to Update: 39Next ScheduDate Data ColumnationDescription

Source: Department of the Navy Telephone: 843-820-7326 Last EDR Contact: 02/08/2021 Next Scheduled EDR Contact: 05/24/2021 Data Release Frequency: Varies

US ENG CONTROLS: Engineering Controls Sites List

A listing of sites with engineering controls in place. Engineering controls include various forms of caps, building foundations, liners, and treatment methods to create pathway elimination for regulated substances to enter environmental media or effect human health.

Date of Government Version: 10/28/2020	Source: Environmental Protection Agency
Date Data Arrived at EDR: 11/05/2020	Telephone: 703-603-0695
Date Made Active in Reports: 11/18/2020	Last EDR Contact: 02/23/2021
Number of Days to Update: 13	Next Scheduled EDR Contact: 06/06/2021
	Data Release Frequency: Varies

US INST CONTROLS: Institutional Controls Sites List

A listing of sites with institutional controls in place. Institutional controls include administrative measures, such as groundwater use restrictions, construction restrictions, property use restrictions, and post remediation care requirements intended to prevent exposure to contaminants remaining on site. Deed restrictions are generally required as part of the institutional controls.

Date of Government Version: 10/28/2020 Date Data Arrived at EDR: 11/05/2020 Date Made Active in Reports: 11/18/2020 Number of Days to Update: 13 Source: Environmental Protection Agency Telephone: 703-603-0695 Last EDR Contact: 02/23/2021 Next Scheduled EDR Contact: 06/06/2021 Data Release Frequency: Varies

Federal ERNS list

ERNS: Emergency Response Notification System

Emergency Response Notification System. ERNS records and stores information on reported releases of oil and hazardous substances.

Date of Government Version: 12/14/2020 Date Data Arrived at EDR: 12/15/2020 Date Made Active in Reports: 12/22/2020 Number of Days to Update: 7 Source: National Response Center, United States Coast Guard Telephone: 202-267-2180 Last EDR Contact: 12/15/2020 Next Scheduled EDR Contact: 07/05/2021 Data Release Frequency: Quarterly

State- and tribal - equivalent NPL

RESPONSE: State Response Sites

Identifies confirmed release sites where DTSC is involved in remediation, either in a lead or oversight capacity. These confirmed release sites are generally high-priority and high potential risk.

Date of Government Version: 01/25/2021Source: Department of Toxic Substances ControlDate Data Arrived at EDR: 01/26/2021Telephone: 916-323-3400Date Made Active in Reports: 04/13/2021Last EDR Contact: 04/23/2021Number of Days to Update: 77Next Scheduled EDR Contact: 08/09/2021Data Release Frequency: Quarterly

State- and tribal - equivalent CERCLIS

ENVIROSTOR: EnviroStor Database

The Department of Toxic Substances Control's (DTSC's) Site Mitigation and Brownfields Reuse Program's (SMBRP's) EnviroStor database identifes sites that have known contamination or sites for which there may be reasons to investigate further. The database includes the following site types: Federal Superfund sites (National Priorities List (NPL)); State Response, including Military Facilities and State Superfund; Voluntary Cleanup; and School sites. EnviroStor provides similar information to the information that was available in CalSites, and provides additional site information, including, but not limited to, identification of formerly-contaminated properties that have been released for reuse, properties where environmental deed restrictions have been recorded to prevent inappropriate land uses, and risk characterization information that is used to assess potential impacts to public health and the environment at contaminated sites.

Date of Government Version: 01/25/2021 Date Data Arrived at EDR: 01/26/2021 Date Made Active in Reports: 04/13/2021 Number of Days to Update: 77 Source: Department of Toxic Substances Control Telephone: 916-323-3400 Last EDR Contact: 04/23/2021 Next Scheduled EDR Contact: 08/09/2021 Data Release Frequency: Quarterly

State and tribal landfill and/or solid waste disposal site lists

SWF/LF (SWIS): Solid Waste Information System

Active, Closed and Inactive Landfills. SWF/LF records typically contain an inventory of solid waste disposal facilities or landfills. These may be active or i nactive facilities or open dumps that failed to meet RCRA Section 4004 criteria for solid waste landfills or disposal sites.

Date of Government Version: 11/09/2020 Date Data Arrived at EDR: 11/10/2020 Date Made Active in Reports: 01/14/2021 Number of Days to Update: 65 Source: Department of Resources Recycling and Recovery Telephone: 916-341-6320 Last EDR Contact: 02/09/2021 Next Scheduled EDR Contact: 05/24/2021 Data Release Frequency: Quarterly

State and tribal leaking storage tank lists

	LUST: Leaking Underground Fuel Tank Report (GEOTRACKER) Leaking Underground Storage Tank (LUST) Sites included in GeoTracker. GeoTracker is the Water Boards data management system for sites that impact, or have the potential to impact, water quality in California, with emphasis on groundwater.		
	Date of Government Version: 03/08/2021 Date Data Arrived at EDR: 03/09/2021 Date Made Active in Reports: 03/30/2021 Number of Days to Update: 21	Source: State Water Resources Control Board Telephone: see region list Last EDR Contact: 03/09/2021 Next Scheduled EDR Contact: 06/21/2021 Data Release Frequency: Quarterly	
LUST REG 4: Underground Storage Tank Leak List Los Angeles, Ventura counties. For more current information, please refer to the State Water Resources Control Board's LUST database.			
	Date of Government Version: 09/07/2004 Date Data Arrived at EDR: 09/07/2004 Date Made Active in Reports: 10/12/2004 Number of Days to Update: 35	Source: California Regional Water Quality Control Board Los Angeles Region (4) Telephone: 213-576-6710 Last EDR Contact: 09/06/2011 Next Scheduled EDR Contact: 12/19/2011 Data Release Frequency: No Update Planned	
LUST REG 3: Leaking Underground Storage Tank Database Leaking Underground Storage Tank locations. Monterey, San Benito, San Luis Obispo, Santa Barbara, Santa Cruz counties.			
	Date of Government Version: 05/19/2003 Date Data Arrived at EDR: 05/19/2003 Date Made Active in Reports: 06/02/2003 Number of Days to Update: 14	Source: California Regional Water Quality Control Board Central Coast Region (3) Telephone: 805-542-4786 Last EDR Contact: 07/18/2011 Next Scheduled EDR Contact: 10/31/2011 Data Release Frequency: No Update Planned	
	LUST REG 2: Fuel Leak List Leaking Underground Storage Tank locations Clara, Solano, Sonoma counties.	s. Alameda, Contra Costa, Marin, Napa, San Francisco, San Mateo, Santa	
	Date of Government Version: 09/30/2004 Date Data Arrived at EDR: 10/20/2004 Date Made Active in Reports: 11/19/2004 Number of Days to Update: 30	Source: California Regional Water Quality Control Board San Francisco Bay Region (2) Telephone: 510-622-2433 Last EDR Contact: 09/19/2011 Next Scheduled EDR Contact: 01/02/2012 Data Release Frequency: No Update Planned	
LUST REG 1: Active Toxic Site Investigation Del Norte, Humboldt, Lake, Mendocino, Modoc, Siskiyou, Sonoma, Trinity counties. For more current information, please refer to the State Water Resources Control Board's LUST database.			
	Date of Government Version: 02/01/2001 Date Data Arrived at EDR: 02/28/2001 Date Made Active in Reports: 03/29/2001 Number of Days to Update: 29	Source: California Regional Water Quality Control Board North Coast (1) Telephone: 707-570-3769 Last EDR Contact: 08/01/2011 Next Scheduled EDR Contact: 11/14/2011 Data Release Frequency: No Update Planned	
	LUST REG 6V: Leaking Underground Storage Tar Leaking Underground Storage Tank locations	nk Case Listing s. Inyo, Kern, Los Angeles, Mono, San Bernardino counties.	
	Date of Government Version: 06/07/2005 Date Data Arrived at EDR: 06/07/2005 Date Made Active in Reports: 06/29/2005 Number of Days to Update: 22	Source: California Regional Water Quality Control Board Victorville Branch Office (6) Telephone: 760-241-7365 Last EDR Contact: 09/12/2011 Next Scheduled EDR Contact: 12/26/2011 Data Release Frequency: No Update Planned	
	LUST REG 6L: Leaking Underground Storage Tar	k Case Listing	

LUST REG 6L: Leaking Underground Storage Tank Case Listing

For more current information, please refer to the State Water Resources Control Board's LUST database.

Date of Government Version: 09/09/2003 Date Data Arrived at EDR: 09/10/2003 Date Made Active in Reports: 10/07/2003 Number of Days to Update: 27	Source: California Regional Water Quality Control Board Lahontan Region (6) Telephone: 530-542-5572 Last EDR Contact: 09/12/2011 Next Scheduled EDR Contact: 12/26/2011 Data Release Frequency: No Update Planned
LUST REG 7: Leaking Underground Storage Tank Case Listing Leaking Underground Storage Tank locations. Imperial, Riverside, San Diego, Santa Barbara counties.	
Date of Government Version: 02/26/2004 Date Data Arrived at EDR: 02/26/2004 Date Made Active in Reports: 03/24/2004 Number of Days to Update: 27	Source: California Regional Water Quality Control Board Colorado River Basin Region (7) Telephone: 760-776-8943 Last EDR Contact: 08/01/2011 Next Scheduled EDR Contact: 11/14/2011 Data Release Frequency: No Update Planned
LUST REG 8: Leaking Underground Storage Tanks California Regional Water Quality Control Board Santa Ana Region (8). For more current information, please refer to the State Water Resources Control Board's LUST database.	
Date of Government Version: 02/14/2005 Date Data Arrived at EDR: 02/15/2005 Date Made Active in Reports: 03/28/2005 Number of Days to Update: 41	Source: California Regional Water Quality Control Board Santa Ana Region (8) Telephone: 909-782-4496 Last EDR Contact: 08/15/2011 Next Scheduled EDR Contact: 11/28/2011 Data Release Frequency: No Update Planned
LUST REG 9: Leaking Underground Storage Tank Report Orange, Riverside, San Diego counties. For more current information, please refer to the State Water Resources Control Board's LUST database.	
Date of Government Version: 03/01/2001 Date Data Arrived at EDR: 04/23/2001 Date Made Active in Reports: 05/21/2001 Number of Days to Update: 28	Source: California Regional Water Quality Control Board San Diego Region (9) Telephone: 858-637-5595 Last EDR Contact: 09/26/2011 Next Scheduled EDR Contact: 01/09/2012 Data Release Frequency: No Update Planned
Dorado, Fresno, Glenn, Kern, Kings, Lake, La	Database . Alameda, Alpine, Amador, Butte, Colusa, Contra Costa, Calveras, El assen, Madera, Mariposa, Merced, Modoc, Napa, Nevada, Placer, Plumas, tanislaus, Sutter, Tehama, Tulare, Tuolumne, Yolo, Yuba counties.
Date of Government Version: 07/01/2008 Date Data Arrived at EDR: 07/22/2008 Date Made Active in Reports: 07/31/2008 Number of Days to Update: 9	Source: California Regional Water Quality Control Board Central Valley Region (5) Telephone: 916-464-4834 Last EDR Contact: 07/01/2011 Next Scheduled EDR Contact: 10/17/2011 Data Release Frequency: No Update Planned
INDIAN LUST R10: Leaking Underground Storage Tanks on Indian Land LUSTs on Indian land in Alaska, Idaho, Oregon and Washington.	
Date of Government Version: 11/12/2020 Date Data Arrived at EDR: 12/16/2020 Date Made Active in Reports: 03/12/2021 Number of Days to Update: 86	Source: EPA Region 10 Telephone: 206-553-2857 Last EDR Contact: 04/23/2021 Next Scheduled EDR Contact: 08/02/2021 Data Release Frequency: Varies
INDIAN LUST R5: Leaking Underground Storage T Leaking underground storage tanks located o	Fanks on Indian Land n Indian Land in Michigan, Minnesota and Wisconsin.
Date of Government Version: 10/07/2020 Date Data Arrived at EDR: 12/16/2020 Date Made Active in Reports: 03/12/2021 Number of Days to Update: 86	Source: EPA, Region 5 Telephone: 312-886-7439 Last EDR Contact: 04/23/2021 Next Scheduled EDR Contact: 08/02/2021 Data Release Frequency: Varies

INDIAN LUST R9: Leaking Underground Storage Tanks on Indian Land LUSTs on Indian land in Arizona, California, New Mexico and Nevada			
Date of Government Version: 10/01/2020 Date Data Arrived at EDR: 12/16/2020 Date Made Active in Reports: 03/12/2021 Number of Days to Update: 86	Source: Environmental Protection Agency Telephone: 415-972-3372 Last EDR Contact: 04/23/2021 Next Scheduled EDR Contact: 08/02/2021 Data Release Frequency: Varies		
INDIAN LUST R8: Leaking Underground Storage Tanks on Indian Land LUSTs on Indian land in Colorado, Montana, North Dakota, South Dakota, Utah and Wyoming.			
Date of Government Version: 10/09/2020 Date Data Arrived at EDR: 12/16/2020 Date Made Active in Reports: 03/12/2021 Number of Days to Update: 86	Source: EPA Region 8 Telephone: 303-312-6271 Last EDR Contact: 04/23/2021 Next Scheduled EDR Contact: 08/02/2021 Data Release Frequency: Varies		
INDIAN LUST R7: Leaking Underground Storage Tanks on Indian Land LUSTs on Indian land in Iowa, Kansas, and Nebraska			
Date of Government Version: 09/30/2020 Date Data Arrived at EDR: 12/22/2020 Date Made Active in Reports: 03/12/2021 Number of Days to Update: 80	Source: EPA Region 7 Telephone: 913-551-7003 Last EDR Contact: 04/23/2021 Next Scheduled EDR Contact: 08/02/2021 Data Release Frequency: Varies		
INDIAN LUST R4: Leaking Underground Storage Tanks on Indian Land LUSTs on Indian land in Florida, Mississippi and North Carolina.			
Date of Government Version: 10/02/2020 Date Data Arrived at EDR: 12/18/2020 Date Made Active in Reports: 03/12/2021 Number of Days to Update: 84	Source: EPA Region 4 Telephone: 404-562-8677 Last EDR Contact: 04/23/2021 Next Scheduled EDR Contact: 08/02/2021 Data Release Frequency: Varies		
INDIAN LUST R1: Leaking Underground Storage Tanks on Indian Land A listing of leaking underground storage tank locations on Indian Land.			
Date of Government Version: 10/01/2020 Date Data Arrived at EDR: 12/16/2020 Date Made Active in Reports: 03/12/2021 Number of Days to Update: 86	Source: EPA Region 1 Telephone: 617-918-1313 Last EDR Contact: 04/23/2021 Next Scheduled EDR Contact: 08/02/2021 Data Release Frequency: Varies		
INDIAN LUST R6: Leaking Underground Storage Tanks on Indian Land LUSTs on Indian land in New Mexico and Oklahoma.			
Date of Government Version: 04/08/2020 Date Data Arrived at EDR: 05/20/2020 Date Made Active in Reports: 08/12/2020 Number of Days to Update: 84	Source: EPA Region 6 Telephone: 214-665-6597 Last EDR Contact: 04/23/2021 Next Scheduled EDR Contact: 08/02/2021 Data Release Frequency: Varies		
CPS-SLIC: Statewide SLIC Cases (GEOTRACKER) Cleanup Program Sites (CPS; also known as Site Cleanups [SC] and formerly known as Spills, Leaks, Investigat and Cleanups [SLIC] sites) included in GeoTracker. GeoTracker is the Water Boards data management system f sites that impact, or have the potential to impact, water quality in California, with emphasis on groundwater.			
Date of Government Version: 03/08/2021 Date Data Arrived at EDR: 03/09/2021 Date Made Active in Reports: 03/30/2021 Number of Days to Update: 21	Source: State Water Resources Control Board Telephone: 866-480-1028 Last EDR Contact: 03/09/2021 Next Scheduled EDR Contact: 06/21/2021 Data Release Frequency: Varies		

	SLIC REG 1: Active Toxic Site Investigations The SLIC (Spills, Leaks, Investigations and Cleanup) program is designed to protect and restore water quality from spills, leaks, and similar discharges.		
	Date of Government Version: 04/03/2003 Date Data Arrived at EDR: 04/07/2003 Date Made Active in Reports: 04/25/2003 Number of Days to Update: 18	Source: California Regional Water Quality Control Board, North Coast Region (1) Telephone: 707-576-2220 Last EDR Contact: 08/01/2011 Next Scheduled EDR Contact: 11/14/2011 Data Release Frequency: No Update Planned	
		Data Release Frequency. No Opuale Flaimeu	
SLIC REG 2: Spills, Leaks, Investigation & Cleanup Cost Recovery Listing The SLIC (Spills, Leaks, Investigations and Cleanup) program is designed to protect and restore water quality from spills, leaks, and similar discharges.			
	Date of Government Version: 09/30/2004 Date Data Arrived at EDR: 10/20/2004 Date Made Active in Reports: 11/19/2004	Source: Regional Water Quality Control Board San Francisco Bay Region (2) Telephone: 510-286-0457 Last EDR Contact: 09/19/2011	
	Number of Days to Update: 30	Next Scheduled EDR Contact: 01/02/2012 Data Release Frequency: No Update Planned	
SLIC REG 3: Spills, Leaks, Investigation & Cleanup Cost Recovery Listing The SLIC (Spills, Leaks, Investigations and Cleanup) program is designed to protect and restore water quality from spills, leaks, and similar discharges.			
	Date of Government Version: 05/18/2006 Date Data Arrived at EDR: 05/18/2006 Date Made Active in Reports: 06/15/2006	Source: California Regional Water Quality Control Board Central Coast Region (3) Telephone: 805-549-3147 Last EDR Contact: 07/18/2011	
	Number of Days to Update: 28	Next Scheduled EDR Contact: 10/31/2011 Data Release Frequency: No Update Planned	
	SLIC DEC 4. Spille Looks Investigation & Cleanu	in Cast Bassivery Listing	
SLIC REG 4: Spills, Leaks, Investigation & Cleanup Cost Recovery Listing The SLIC (Spills, Leaks, Investigations and Cleanup) program is designed to protect and restore water quality from spills, leaks, and similar discharges.			
		Source: Region Water Quality Control Board Los Angeles Region (4) Telephone: 213-576-6600	
	Date Made Active in Reports: 01/04/2005	Last EDR Contact: 07/01/2011	
	Number of Days to Update: 47	Next Scheduled EDR Contact: 10/17/2011 Data Release Frequency: No Update Planned	
SLIC REG 5: Spills, Leaks, Investigation & Cleanup Cost Recovery Listing The SLIC (Spills, Leaks, Investigations and Cleanup) program is designed to protect and restore water quality from spills, leaks, and similar discharges.			
	Date of Government Version: 04/01/2005 Date Data Arrived at EDR: 04/05/2005	Source: Regional Water Quality Control Board Central Valley Region (5) Telephone: 916-464-3291	
	Date Made Active in Reports: 04/21/2005	Last EDR Contact: 09/12/2011	
	Number of Days to Update: 16	Next Scheduled EDR Contact: 12/26/2011 Data Release Frequency: No Update Planned	
	SLIC PEC 6V/: Spills Looks Investigation & Clear	Nun Cost Recovery Listing	
SLIC REG 6V: Spills, Leaks, Investigation & Cleanup Cost Recovery Listing The SLIC (Spills, Leaks, Investigations and Cleanup) program is designed to protect and restore water quality from spills, leaks, and similar discharges.			
	Date of Government Version: 05/24/2005 Date Data Arrived at EDR: 05/25/2005	Source: Regional Water Quality Control Board, Victorville Branch Telephone: 619-241-6583	
	Date Made Active in Reports: 06/16/2005	Last EDR Contact: 08/15/2011	
	Number of Days to Update: 22	Next Scheduled EDR Contact: 11/28/2011	
		Data Release Frequency: No Update Planned	

Data Release Frequency: No Update Planned

	SLIC REG 6L: SLIC Sites The SLIC (Spills, Leaks, Investigations and Cleanup) program is designed to protect and restore water quality from spills, leaks, and similar discharges.		
	Date of Government Version: 09/07/2004 Date Data Arrived at EDR: 09/07/2004 Date Made Active in Reports: 10/12/2004 Number of Days to Update: 35	Source: California Regional Water Quality Control Board, Lahontan Region Telephone: 530-542-5574 Last EDR Contact: 08/15/2011 Next Scheduled EDR Contact: 11/28/2011 Data Release Frequency: No Update Planned	
SLIC REG 7: SLIC List The SLIC (Spills, Leaks, Investigations and Cleanup) program is designed to protect and resto from spills, leaks, and similar discharges.		leanup) program is designed to protect and restore water quality	
	Date of Government Version: 11/24/2004 Date Data Arrived at EDR: 11/29/2004 Date Made Active in Reports: 01/04/2005 Number of Days to Update: 36	Source: California Regional Quality Control Board, Colorado River Basin Region Telephone: 760-346-7491 Last EDR Contact: 08/01/2011 Next Scheduled EDR Contact: 11/14/2011 Data Release Frequency: No Update Planned	
SLIC REG 8: Spills, Leaks, Investigation & Cleanup Cost Recovery Listing The SLIC (Spills, Leaks, Investigations and Cleanup) program is designed to protect and restore water quality from spills, leaks, and similar discharges.			
	Date of Government Version: 04/03/2008 Date Data Arrived at EDR: 04/03/2008 Date Made Active in Reports: 04/14/2008 Number of Days to Update: 11	Source: California Region Water Quality Control Board Santa Ana Region (8) Telephone: 951-782-3298 Last EDR Contact: 09/12/2011 Next Scheduled EDR Contact: 12/26/2011 Data Release Frequency: No Update Planned	
SLIC REG 9: Spills, Leaks, Investigation & Cleanup Cost Recovery Listing The SLIC (Spills, Leaks, Investigations and Cleanup) program is designed to protect and restore water quali from spills, leaks, and similar discharges.			
	Date of Government Version: 09/10/2007 Date Data Arrived at EDR: 09/11/2007 Date Made Active in Reports: 09/28/2007 Number of Days to Update: 17	Source: California Regional Water Quality Control Board San Diego Region (9) Telephone: 858-467-2980 Last EDR Contact: 08/08/2011 Next Scheduled EDR Contact: 11/21/2011 Data Release Frequency: No Update Planned	
	State and tribal registered storage tank lists		
	EEMA LIST: Underground Storage Tank Listing		

FEMA UST: Underground Storage Tank Listing A listing of all FEMA owned underground storage tanks.

Date of Government Version: 01/29/2021	Source: FEMA
Date Data Arrived at EDR: 02/17/2021	Telephone: 202-646-5797
Date Made Active in Reports: 03/22/2021	Last EDR Contact: 04/05/2021
Number of Days to Update: 33	Next Scheduled EDR Contact: 07/19/2021
	Data Release Frequency: Varies

UST CLOSURE: Proposed Closure of Underground Storage Tank (UST) Cases

UST cases that are being considered for closure by either the State Water Resources Control Board or the Executive Director have been posted for a 60-day public comment period. UST Case Closures being proposed for consideration by the State Water Resources Control Board. These are primarily UST cases that meet closure criteria under the decisional framework in State Water Board Resolution No. 92-49 and other Board orders. UST Case Closures proposed for consideration by the Executive Director pursuant to State Water Board Resolution No. 2012-0061. These are cases that meet the criteria of the Low-Threat UST Case Closure Policy. UST Case Closure Review Denials and Approved Orders.

Date of Government Version: 03/05/2021
Date Data Arrived at EDR: 03/09/2021
Date Made Active in Reports: 04/01/2021
Number of Days to Update: 23

Source: State Water Resources Control Board Telephone: 916-327-7844 Last EDR Contact: 03/09/2021 Next Scheduled EDR Contact: 06/21/2021 Data Release Frequency: Varies

MILITARY UST SITES: Military UST Sites (GEOTRACKER) Military ust sites

Source: State Water Resources Control Board
Telephone: 866-480-1028
Last EDR Contact: 03/09/2021
Next Scheduled EDR Contact: 06/21/2021
Data Release Frequency: Varies

UST: Active UST Facilities

Active UST facilities gathered from the local regulatory agencies

Date of Government Version: 03/08/2021	Source: SWRCB
Date Data Arrived at EDR: 03/09/2021	Telephone: 916-341-5851
Date Made Active in Reports: 03/31/2021	Last EDR Contact: 03/09/2021
Number of Days to Update: 22	Next Scheduled EDR Contact: 06/21/2021
	Data Release Frequency: Semi-Annually

AST: Aboveground Petroleum Storage Tank Facilities

A listing of aboveground storage tank petroleum storage tank locations.

Date of Government Version: 07/06/2016 Date Data Arrived at EDR: 07/12/2016 Date Made Active in Reports: 09/19/2016 Number of Days to Update: 69

Source: California Environmental Protection Agency Telephone: 916-327-5092 Last EDR Contact: 03/12/2021 Next Scheduled EDR Contact: 06/28/2021 Data Release Frequency: Varies

INDIAN UST R1: Underground Storage Tanks on Indian Land

The Indian Underground Storage Tank (UST) database provides information about underground storage tanks on Indian land in EPA Region 1 (Connecticut, Maine, Massachusetts, New Hampshire, Rhode Island, Vermont and ten Tribal Nations).

Date of Government Version: 10/01/2020 Date Data Arrived at EDR: 12/16/2020 Date Made Active in Reports: 03/12/2021 Number of Days to Update: 86

Source: EPA, Region 1 Telephone: 617-918-1313 Last EDR Contact: 04/23/2021 Next Scheduled EDR Contact: 08/02/2021 Data Release Frequency: Varies

INDIAN UST R4: Underground Storage Tanks on Indian Land

The Indian Underground Storage Tank (UST) database provides information about underground storage tanks on Indian land in EPA Region 4 (Alabama, Florida, Georgia, Kentucky, Mississippi, North Carolina, South Carolina, Tennessee and Tribal Nations)

Date of Government Version: 10/02/2020 Date Data Arrived at EDR: 12/18/2020 Date Made Active in Reports: 03/12/2021 Number of Days to Update: 84

Source: EPA Region 4 Telephone: 404-562-9424 Last EDR Contact: 04/23/2021 Next Scheduled EDR Contact: 08/02/2021 Data Release Frequency: Varies

INDIAN UST R10: Underground Storage Tanks on Indian Land

The Indian Underground Storage Tank (UST) database provides information about underground storage tanks on Indian land in EPA Region 10 (Alaska, Idaho, Oregon, Washington, and Tribal Nations).

Date of Government Version: 11/12/2020
Date Data Arrived at EDR: 12/16/2020
Date Made Active in Reports: 03/12/2021
Number of Days to Update: 86

Source: EPA Region 10 Telephone: 206-553-2857 Last EDR Contact: 04/23/2021 Next Scheduled EDR Contact: 08/02/2021 Data Release Frequency: Varies

INDIAN UST R6: Underground Storage Tanks on Indian Land

The Indian Underground Storage Tank (UST) database provides information about underground storage tanks on Indian land in EPA Region 6 (Louisiana, Arkansas, Oklahoma, New Mexico, Texas and 65 Tribes).

Date of Government Version: 04/08/2020	Source: EPA Region 6
Date Data Arrived at EDR: 05/20/2020	Telephone: 214-665-7591
Date Made Active in Reports: 08/12/2020	Last EDR Contact: 04/23/2021
Number of Days to Update: 84	Next Scheduled EDR Contact: 08/02/2021
	Data Release Frequency: Varies

INDIAN UST R8: Underground Storage Tanks on Indian Land

The Indian Underground Storage Tank (UST) database provides information about underground storage tanks on Indian land in EPA Region 8 (Colorado, Montana, North Dakota, South Dakota, Utah, Wyoming and 27 Tribal Nations).

Date of Government Version: 10/09/2020 Date Data Arrived at EDR: 12/16/2020 Date Made Active in Reports: 03/12/2021 Number of Days to Update: 86 Source: EPA Region 8 Telephone: 303-312-6137 Last EDR Contact: 04/23/2021 Next Scheduled EDR Contact: 08/02/2021 Data Release Frequency: Varies

INDIAN UST R9: Underground Storage Tanks on Indian Land

The Indian Underground Storage Tank (UST) database provides information about underground storage tanks on Indian land in EPA Region 9 (Arizona, California, Hawaii, Nevada, the Pacific Islands, and Tribal Nations).

Date of Government Version: 10/01/2020 Date Data Arrived at EDR: 12/16/2020 Date Made Active in Reports: 03/12/2021 Number of Days to Update: 86 Source: EPA Region 9 Telephone: 415-972-3368 Last EDR Contact: 04/23/2021 Next Scheduled EDR Contact: 08/02/2021 Data Release Frequency: Varies

INDIAN UST R7: Underground Storage Tanks on Indian Land

The Indian Underground Storage Tank (UST) database provides information about underground storage tanks on Indian land in EPA Region 7 (Iowa, Kansas, Missouri, Nebraska, and 9 Tribal Nations).

Date of Government Version: 09/30/2020	Source:
Date Data Arrived at EDR: 12/22/2020	Telepho
Date Made Active in Reports: 03/12/2021	Last ED
Number of Days to Update: 80	Next Sch
	Data Dal

Source: EPA Region 7 Telephone: 913-551-7003 Last EDR Contact: 04/23/2021 Next Scheduled EDR Contact: 08/02/2021 Data Release Frequency: Varies

INDIAN UST R5: Underground Storage Tanks on Indian Land

The Indian Underground Storage Tank (UST) database provides information about underground storage tanks on Indian land in EPA Region 5 (Michigan, Minnesota and Wisconsin and Tribal Nations).

Date of Government Version: 10/07/2020
Date Data Arrived at EDR: 12/16/2020
Date Made Active in Reports: 03/12/2021
Number of Days to Update: 86

Source: EPA Region 5 Telephone: 312-886-6136 Last EDR Contact: 04/23/2021 Next Scheduled EDR Contact: 08/02/2021 Data Release Frequency: Varies

State and tribal voluntary cleanup sites

INDIAN VCP R1: Voluntary Cleanup Priority Listing A listing of voluntary cleanup priority sites located on Indian Land located in Region 1.

Date of Government Version: 07/27/2015 Date Data Arrived at EDR: 09/29/2015 Date Made Active in Reports: 02/18/2016 Number of Days to Update: 142 Source: EPA, Region 1 Telephone: 617-918-1102 Last EDR Contact: 03/22/2021 Next Scheduled EDR Contact: 07/05/2021 Data Release Frequency: Varies

INDIAN VCP R7: Voluntary Cleanup Priority Lisitng

A listing of voluntary cleanup priority sites located on Indian Land located in Region 7.

Date of Government Version: 03/20/2008
Date Data Arrived at EDR: 04/22/2008
Date Made Active in Reports: 05/19/2008
Number of Days to Update: 27

Source: EPA, Region 7 Telephone: 913-551-7365 Last EDR Contact: 04/20/2009 Next Scheduled EDR Contact: 07/20/2009 Data Release Frequency: Varies

VCP: Voluntary Cleanup Program Properties

Contains low threat level properties with either confirmed or unconfirmed releases and the project proponents have request that DTSC oversee investigation and/or cleanup activities and have agreed to provide coverage for DTSC's costs.

Date of Government Version: 01/25/2021 Date Data Arrived at EDR: 01/26/2021 Date Made Active in Reports: 04/13/2021 Number of Days to Update: 77

Source: Department of Toxic Substances Control Telephone: 916-323-3400 Last EDR Contact: 04/23/2021 Next Scheduled EDR Contact: 08/09/2021 Data Release Frequency: Quarterly

State and tribal Brownfields sites

BROWNFIELDS: Considered Brownfieds Sites Listing

A listing of sites the SWRCB considers to be Brownfields since these are sites have come to them through the MOA Process.

Date of Government Version: 12/17/2020 Date Data Arrived at EDR: 12/17/2020 Date Made Active in Reports: 03/09/2021 Number of Days to Update: 82 Source: State Water Resources Control Board Telephone: 916-323-7905 Last EDR Contact: 03/23/2021 Next Scheduled EDR Contact: 07/05/2021 Data Release Frequency: Quarterly

ADDITIONAL ENVIRONMENTAL RECORDS

Local Brownfield lists

US BROWNFIELDS: A Listing of Brownfields Sites

Brownfields are real property, the expansion, redevelopment, or reuse of which may be complicated by the presence or potential presence of a hazardous substance, pollutant, or contaminant. Cleaning up and reinvesting in these properties takes development pressures off of undeveloped, open land, and both improves and protects the environment. Assessment, Cleanup and Redevelopment Exchange System (ACRES) stores information reported by EPA Brownfields grant recipients on brownfields properties assessed or cleaned up with grant funding as well as information on Targeted Brownfields Assessments performed by EPA Regions. A listing of ACRES Brownfield sites is obtained from Cleanups in My Community provides information on Brownfields properties for which information is reported back to EPA, as well as areas served by Brownfields grant programs.

Date of Government Version: 12/11/2020 Date Data Arrived at EDR: 12/11/2020 Date Made Active in Reports: 03/02/2021 Number of Days to Update: 81 Source: Environmental Protection Agency Telephone: 202-566-2777 Last EDR Contact: 03/16/2021 Next Scheduled EDR Contact: 06/28/2021 Data Release Frequency: Semi-Annually

Local Lists of Landfill / Solid Waste Disposal Sites

WMUDS/SWAT: Waste Management Unit Database

Number of Days to Update: 137

Waste Management Unit Database System. WMUDS is used by the State Water Resources Control Board staff and the Regional Water Quality Control Boards for program tracking and inventory of waste management units. WMUDS is composed of the following databases: Facility Information, Scheduled Inspections Information, Waste Management Unit Information, SWAT Program Information, SWAT Report Summary Information, SWAT Report Summary Data, Chapter 15 (formerly Subchapter 15) Information, Chapter 15 Monitoring Parameters, TPCA Program Information, RCRA Program Information, Closure Information, and Interested Parties Information.

	Date of Government Version: 04/01/2000 Date Data Arrived at EDR: 04/10/2000 Date Made Active in Reports: 05/10/2000 Number of Days to Update: 30	Source: State Water Resources Control Board Telephone: 916-227-4448 Last EDR Contact: 04/21/2021 Next Scheduled EDR Contact: 08/09/2021 Data Release Frequency: No Update Planned
SWF	RCY: Recycler Database A listing of recycling facilities in California.	
	Date of Government Version: 03/09/2021 Date Data Arrived at EDR: 03/09/2021 Date Made Active in Reports: 03/31/2021 Number of Days to Update: 22	Source: Department of Conservation Telephone: 916-323-3836 Last EDR Contact: 03/09/2021 Next Scheduled EDR Contact: 06/21/2021 Data Release Frequency: Quarterly
HAU	LERS: Registered Waste Tire Haulers Listing A listing of registered waste tire haulers.	
	Date of Government Version: 11/23/2020 Date Data Arrived at EDR: 11/23/2020 Date Made Active in Reports: 02/08/2021 Number of Days to Update: 77	Source: Integrated Waste Management Board Telephone: 916-341-6422 Last EDR Contact: 02/08/2021 Next Scheduled EDR Contact: 05/24/2021 Data Release Frequency: Varies
INDIAN ODI: Report on the Status of Open Dumps on Indian Lands Location of open dumps on Indian land.		
	Date of Government Version: 12/31/1998 Date Data Arrived at EDR: 12/03/2007 Date Made Active in Reports: 01/24/2008 Number of Days to Update: 52	Source: Environmental Protection Agency Telephone: 703-308-8245 Last EDR Contact: 04/22/2021 Next Scheduled EDR Contact: 08/09/2021 Data Release Frequency: Varies
ODI:	Open Dump Inventory An open dump is defined as a disposal facility t Subtitle D Criteria.	hat does not comply with one or more of the Part 257 or Part 258
	Date of Government Version: 06/30/1985 Date Data Arrived at EDR: 08/09/2004 Date Made Active in Reports: 09/17/2004 Number of Days to Update: 39	Source: Environmental Protection Agency Telephone: 800-424-9346 Last EDR Contact: 06/09/2004 Next Scheduled EDR Contact: N/A Data Release Frequency: No Update Planned
DEBRIS REGION 9: Torres Martinez Reservation Illegal Dump Site Locations A listing of illegal dump sites location on the Torres Martinez Indian Reservation located in eastern Riverside County and northern Imperial County, California.		
	Date of Government Version: 01/12/2009 Date Data Arrived at EDR: 05/07/2009 Date Made Active in Reports: 09/21/2009	Source: EPA, Region 9 Telephone: 415-947-4219 Last EDR Contact: 04/14/2021

Next Scheduled EDR Contact: 08/02/2021 Data Release Frequency: No Update Planned

IHS OPEN DUMPS: Open Dumps on Indian Land

A listing of all open dumps located on Indian Land in the United States.

Date of Government Version: 04/01/2014	Source: Department of Health & Human Serivces, Indian Health Service
Date Data Arrived at EDR: 08/06/2014	Telephone: 301-443-1452
Date Made Active in Reports: 01/29/2015	Last EDR Contact: 01/29/2021
Number of Days to Update: 176	Next Scheduled EDR Contact: 05/10/2021
	Data Release Frequency: Varies

Local Lists of Hazardous waste / Contaminated Sites

US HIST CDL: National Clandestine Laboratory Register

A listing of clandestine drug lab locations that have been removed from the DEAs National Clandestine Laboratory Register.

Date of Government Version: 12/07/2020 Date Data Arrived at EDR: 12/09/2020 Date Made Active in Reports: 03/02/2021 Number of Days to Update: 83 Source: Drug Enforcement Administration Telephone: 202-307-1000 Last EDR Contact: 02/22/2021 Next Scheduled EDR Contact: 06/06/2021 Data Release Frequency: No Update Planned

HIST CAL-SITES: Calsites Database

The Calsites database contains potential or confirmed hazardous substance release properties. In 1996, California EPA reevaluated and significantly reduced the number of sites in the Calsites database. No longer updated by the state agency. It has been replaced by ENVIROSTOR.

Date of Government Version: 08/08/2005 Date Data Arrived at EDR: 08/03/2006 Date Made Active in Reports: 08/24/2006 Number of Days to Update: 21 Source: Department of Toxic Substance Control Telephone: 916-323-3400 Last EDR Contact: 02/23/2009 Next Scheduled EDR Contact: 05/25/2009 Data Release Frequency: No Update Planned

SCH: School Property Evaluation Program

This category contains proposed and existing school sites that are being evaluated by DTSC for possible hazardous materials contamination. In some cases, these properties may be listed in the CalSites category depending on the level of threat to public health and safety or the environment they pose.

Date of Government Version: 01/25/2021 Date Data Arrived at EDR: 01/26/2021 Date Made Active in Reports: 04/13/2021 Number of Days to Update: 77 Source: Department of Toxic Substances Control Telephone: 916-323-3400 Last EDR Contact: 04/23/2021 Next Scheduled EDR Contact: 08/09/2021 Data Release Frequency: Quarterly

CDL: Clandestine Drug Labs

A listing of drug lab locations. Listing of a location in this database does not indicate that any illegal drug lab materials were or were not present there, and does not constitute a determination that the location either requires or does not require additional cleanup work.

Date of Government Version: 12/31/2019 Date Data Arrived at EDR: 01/20/2021 Date Made Active in Reports: 04/08/2021 Number of Days to Update: 78 Source: Department of Toxic Substances Control Telephone: 916-255-6504 Last EDR Contact: 04/14/2021 Next Scheduled EDR Contact: 07/19/2021 Data Release Frequency: Varies

CERS HAZ WASTE: CERS HAZ WASTE

List of sites in the California Environmental Protection Agency (CalEPA) Regulated Site Portal which fall under the Hazardous Chemical Management, Hazardous Waste Onsite Treatment, Household Hazardous Waste Collection, Hazardous Waste Generator, and RCRA LQ HW Generator programs.

Date of Government Version: 01/20/2021 Date Data Arrived at EDR: 01/20/2021 Date Made Active in Reports: 04/08/2021 Number of Days to Update: 78 Source: CalEPA Telephone: 916-323-2514 Last EDR Contact: 04/20/2021 Next Scheduled EDR Contact: 08/02/2021 Data Release Frequency: Quarterly

TOXIC PITS: Toxic Pits Cleanup Act Sites

Toxic PITS Cleanup Act Sites. TOXIC PITS identifies sites suspected of containing hazardous substances where cleanup has not yet been completed.

Date of Government Version: 07/01/1995 Date Data Arrived at EDR: 08/30/1995 Date Made Active in Reports: 09/26/1995 Number of Days to Update: 27 Source: State Water Resources Control Board Telephone: 916-227-4364 Last EDR Contact: 01/26/2009 Next Scheduled EDR Contact: 04/27/2009 Data Release Frequency: No Update Planned

US CDL: Clandestine Drug Labs

A listing of clandestine drug lab locations. The U.S. Department of Justice ("the Department") provides this web site as a public service. It contains addresses of some locations where law enforcement agencies reported they found chemicals or other items that indicated the presence of either clandestine drug laboratories or dumpsites. In most cases, the source of the entries is not the Department, and the Department has not verified the entry and does not guarantee its accuracy. Members of the public must verify the accuracy of all entries by, for example, contacting local law enforcement and local health departments.

Date of Government Version: 12/07/2020 Date Data Arrived at EDR: 12/09/2020 Date Made Active in Reports: 03/02/2021 Number of Days to Update: 83 Source: Drug Enforcement Administration Telephone: 202-307-1000 Last EDR Contact: 02/22/2021 Next Scheduled EDR Contact: 06/06/2021 Data Release Frequency: Quarterly

PFAS: PFAS Contamination Site Location Listing

A listing of PFAS contaminated sites included in the GeoTracker database.

Date of Government Version: 12/07/2020	Source: State Water Resources Control Board
Date Data Arrived at EDR: 12/08/2020	Telephone: 866-480-1028
Date Made Active in Reports: 02/22/2021	Last EDR Contact: 02/24/2021
Number of Days to Update: 76	Next Scheduled EDR Contact: 06/21/2021
	Data Release Frequency: Varies

Local Lists of Registered Storage Tanks

SWEEPS UST: SWEEPS UST Listing

Statewide Environmental Evaluation and Planning System. This underground storage tank listing was updated and maintained by a company contacted by the SWRCB in the early 1990's. The listing is no longer updated or maintained. The local agency is the contact for more information on a site on the SWEEPS list.

Date of Government Version: 06/01/1994	Source: State Water Resources Control Board
Date Data Arrived at EDR: 07/07/2005	Telephone: N/A
Date Made Active in Reports: 08/11/2005	Last EDR Contact: 06/03/2005
Number of Days to Update: 35	Next Scheduled EDR Contact: N/A
	Data Release Frequency: No Update Planned

HIST UST: Hazardous Substance Storage Container Database

The Hazardous Substance Storage Container Database is a historical listing of UST sites. Refer to local/county source for current data.

TC6472033.2s Page GR-16

Date of Government Version: 10/15/1990 Date Data Arrived at EDR: 01/25/1991	Source: State Water Resources Control Board Telephone: 916-341-5851
Date Made Active in Reports: 02/12/1991	Last EDR Contact: 07/26/2001
Number of Days to Update: 18	Next Scheduled EDR Contact: N/A
	Data Release Frequency: No Update Planned

SAN FRANCISCO AST: Aboveground Storage Tank Site Listing Aboveground storage tank sites

Date of Government Version: 11/05/2020	Source: San Francisco County Department of Public Health
Date Data Arrived at EDR: 11/06/2020	Telephone: 415-252-3896
Date Made Active in Reports: 01/26/2021	Last EDR Contact: 04/27/2021
Number of Days to Update: 81	Next Scheduled EDR Contact: 08/16/2021
	Data Release Frequency: Varies

CERS TANKS: California Environmental Reporting System (CERS) Tanks

List of sites in the California Environmental Protection Agency (CalEPA) Regulated Site Portal which fall under the Aboveground Petroleum Storage and Underground Storage Tank regulatory programs.

Date of Government Version: 01/20/2021	Source: California Environmental Protection Agency
Date Data Arrived at EDR: 01/20/2021	Telephone: 916-323-2514
Date Made Active in Reports: 04/08/2021	Last EDR Contact: 04/20/2021
Number of Days to Update: 78	Next Scheduled EDR Contact: 08/02/2021
	Data Release Frequency: Quarterly

CA FID UST: Facility Inventory Database

The Facility Inventory Database (FID) contains a historical listing of active and inactive underground storage tank locations from the State Water Resource Control Board. Refer to local/county source for current data.

Date of Government Version: 10/31/1994	Source: California Environmental Protection Agency
Date Data Arrived at EDR: 09/05/1995	Telephone: 916-341-5851
Date Made Active in Reports: 09/29/1995	Last EDR Contact: 12/28/1998
Number of Days to Update: 24	Next Scheduled EDR Contact: N/A
	Data Release Frequency: No Update Planned

Local Land Records

LIENS: Environmental Liens Listing

A listing of property locations with environmental liens for California where DTSC is a lien holder.

Date of Government Version: 11/24/2020	Source: Department of Toxic Substances Control
Date Data Arrived at EDR: 11/30/2020	Telephone: 916-323-3400
Date Made Active in Reports: 02/10/2021	Last EDR Contact: 02/26/2021
Number of Days to Update: 72	Next Scheduled EDR Contact: 06/14/2021
	Data Release Frequency: Varies

LIENS 2: CERCLA Lien Information

A Federal CERCLA ('Superfund') lien can exist by operation of law at any site or property at which EPA has spent Superfund monies. These monies are spent to investigate and address releases and threatened releases of contamination. CERCLIS provides information as to the identity of these sites and properties.

Date of Government Version: 12/30/2020 Date Data Arrived at EDR: 01/14/2021 Date Made Active in Reports: 02/18/2021 Number of Days to Update: 35 Source: Environmental Protection Agency Telephone: 202-564-6023 Last EDR Contact: 04/01/2021 Next Scheduled EDR Contact: 07/12/2021 Data Release Frequency: Semi-Annually

DEED: Deed Restriction Listing

Site Mitigation and Brownfields Reuse Program Facility Sites with Deed Restrictions & Hazardous Waste Management Program Facility Sites with Deed / Land Use Restriction. The DTSC Site Mitigation and Brownfields Reuse Program (SMBRP) list includes sites cleaned up under the program's oversight and generally does not include current or former hazardous waste facilities that required a hazardous waste facility permit. The list represents deed restrictions that are active. Some sites have multiple deed restrictions. The DTSC Hazardous Waste Management Program (HWMP) has developed a list of current or former hazardous waste facilities that have a recorded land use restriction at the local county recorder's office. The land use restrictions on this list were required by the DTSC HWMP as a result of the presence of hazardous substances that remain on site after the facility (or part of the facility) has been closed or cleaned up. The types of land use restriction include deed notice, deed restriction, or a land use restriction that binds current and future owners.

Date of Government Version: 11/30/2020 Date Data Arrived at EDR: 12/01/2020 Date Made Active in Reports: 02/12/2021 Number of Days to Update: 73 Source: DTSC and SWRCB Telephone: 916-323-3400 Last EDR Contact: 03/03/2021 Next Scheduled EDR Contact: 06/14/2021 Data Release Frequency: Semi-Annually

Records of Emergency Release Reports

HMIRS: Hazardous Materials Information Reporting System Hazardous Materials Incident Report System. HMIRS contains hazardous material spill incidents reported to DOT.

Date of Government Version: 12/16/2020	Source: U.S. Department of Transportation
Date Data Arrived at EDR: 12/17/2020	Telephone: 202-366-4555
Date Made Active in Reports: 03/12/2021	Last EDR Contact: 03/24/2021
Number of Days to Update: 85	Next Scheduled EDR Contact: 07/05/2021
	Data Release Frequency: Quarterly

CHMIRS: California Hazardous Material Incident Report System

California Hazardous Material Incident Reporting System. CHMIRS contains information on reported hazardous material incidents (accidental releases or spills).

Date of Government Version: 12/31/2020	Source: Office of Emergency Services
Date Data Arrived at EDR: 01/20/2021	Telephone: 916-845-8400
Date Made Active in Reports: 04/08/2021	Last EDR Contact: 04/20/2021
Number of Days to Update: 78	Next Scheduled EDR Contact: 08/02/2021
	Data Release Frequency: Semi-Annually

LDS: Land Disposal Sites Listing (GEOTRACKER)

Land Disposal sites (Landfills) included in GeoTracker. GeoTracker is the Water Boards data management system for sites that impact, or have the potential to impact, water quality in California, with emphasis on groundwater.

Date of Government Version: 03/08/2021 Date Data Arrived at EDR: 03/09/2021 Date Made Active in Reports: 03/31/2021 Number of Days to Update: 22 Source: State Water Quality Control Board Telephone: 866-480-1028 Last EDR Contact: 03/09/2021 Next Scheduled EDR Contact: 06/21/2021 Data Release Frequency: Quarterly

MCS: Military Cleanup Sites Listing (GEOTRACKER)

Military sites (consisting of: Military UST sites; Military Privatized sites; and Military Cleanup sites [formerly known as DoD non UST]) included in GeoTracker. GeoTracker is the Water Boards data management system for sites that impact, or have the potential to impact, water quality in California, with emphasis on groundwater.

Date of Government Version: 03/08/2021 Date Data Arrived at EDR: 03/09/2021 Date Made Active in Reports: 03/31/2021 Number of Days to Update: 22 Source: State Water Resources Control Board Telephone: 866-480-1028 Last EDR Contact: 03/09/2021 Next Scheduled EDR Contact: 06/21/2021 Data Release Frequency: Quarterly

SPILLS 90: SPILLS90 data from FirstSearch

Spills 90 includes those spill and release records available exclusively from FirstSearch databases. Typically, they may include chemical, oil and/or hazardous substance spills recorded after 1990. Duplicate records that are already included in EDR incident and release records are not included in Spills 90.

Date of Government Version: 06/06/2012Source: FirstSearchDate Data Arrived at EDR: 01/03/2013Telephone: N/ADate Made Active in Reports: 02/22/2013Last EDR Contact: 01/03/2013Number of Days to Update: 50Next Scheduled EDR Contact: N/AData Release Frequency: No Update Planned

Other Ascertainable Records

RCRA NonGen / NLR: RCRA - Non Generators / No Longer Regulated

RCRAInfo is EPA's comprehensive information system, providing access to data supporting the Resource Conservation and Recovery Act (RCRA) of 1976 and the Hazardous and Solid Waste Amendments (HSWA) of 1984. The database includes selective information on sites which generate, transport, store, treat and/or dispose of hazardous waste as defined by the Resource Conservation and Recovery Act (RCRA). Non-Generators do not presently generate hazardous waste.

Date of Government Version: 12/14/2020 Date Data Arrived at EDR: 12/17/2020 Date Made Active in Reports: 12/22/2020 Number of Days to Update: 5 Source: Environmental Protection Agency Telephone: (415) 495-8895 Last EDR Contact: 03/23/2021 Next Scheduled EDR Contact: 07/05/2021 Data Release Frequency: Quarterly

FUDS: Formerly Used Defense Sites

The listing includes locations of Formerly Used Defense Sites properties where the US Army Corps of Engineers is actively working or will take necessary cleanup actions.

Date of Government Version: 02/11/2021 Date Data Arrived at EDR: 02/17/2021 Date Made Active in Reports: 04/05/2021 Number of Days to Update: 47 Source: U.S. Army Corps of Engineers Telephone: 202-528-4285 Last EDR Contact: 02/17/2021 Next Scheduled EDR Contact: 05/31/2021 Data Release Frequency: Varies

DOD: Department of Defense Sites

This data set consists of federally owned or administered lands, administered by the Department of Defense, that have any area equal to or greater than 640 acres of the United States, Puerto Rico, and the U.S. Virgin Islands.

Date of Government Version: 12/31/2005 Date Data Arrived at EDR: 11/10/2006 Date Made Active in Reports: 01/11/2007 Number of Days to Update: 62 Source: USGS Telephone: 888-275-8747 Last EDR Contact: 04/16/2021 Next Scheduled EDR Contact: 07/26/2021 Data Release Frequency: Semi-Annually

FEDLAND: Federal and Indian Lands

Federally and Indian administrated lands of the United States. Lands included are administrated by: Army Corps of Engineers, Bureau of Reclamation, National Wild and Scenic River, National Wildlife Refuge, Public Domain Land, Wilderness, Wilderness Study Area, Wildlife Management Area, Bureau of Indian Affairs, Bureau of Land Management, Department of Justice, Forest Service, Fish and Wildlife Service, National Park Service.

Date of Government Version: 04/02/2018	
Date Data Arrived at EDR: 04/11/2018	
Date Made Active in Reports: 11/06/2019	
Number of Days to Update: 574	

Source: U.S. Geological Survey Telephone: 888-275-8747 Last EDR Contact: 04/05/2021 Next Scheduled EDR Contact: 07/19/2021 Data Release Frequency: N/A

SCRD DRYCLEANERS: State Coalition for Remediation of Drycleaners Listing

The State Coalition for Remediation of Drycleaners was established in 1998, with support from the U.S. EPA Office of Superfund Remediation and Technology Innovation. It is comprised of representatives of states with established drycleaner remediation programs. Currently the member states are Alabama, Connecticut, Florida, Illinois, Kansas, Minnesota, Missouri, North Carolina, Oregon, South Carolina, Tennessee, Texas, and Wisconsin.

Date of Government Version: 01/01/2017 Date Data Arrived at EDR: 02/03/2017 Date Made Active in Reports: 04/07/2017 Number of Days to Update: 63 Source: Environmental Protection Agency Telephone: 615-532-8599 Last EDR Contact: 02/09/2021 Next Scheduled EDR Contact: 05/24/2021 Data Release Frequency: Varies

US FIN ASSUR: Financial Assurance Information

All owners and operators of facilities that treat, store, or dispose of hazardous waste are required to provide proof that they will have sufficient funds to pay for the clean up, closure, and post-closure care of their facilities.

Date of Government Version: 12/14/2020 Date Data Arrived at EDR: 12/17/2020 Date Made Active in Reports: 03/12/2021 Number of Days to Update: 85 Source: Environmental Protection Agency Telephone: 202-566-1917 Last EDR Contact: 03/23/2021 Next Scheduled EDR Contact: 07/05/2021 Data Release Frequency: Quarterly

EPA WATCH LIST: EPA WATCH LIST

EPA maintains a "Watch List" to facilitate dialogue between EPA, state and local environmental agencies on enforcement matters relating to facilities with alleged violations identified as either significant or high priority. Being on the Watch List does not mean that the facility has actually violated the law only that an investigation by EPA or a state or local environmental agency has led those organizations to allege that an unproven violation has in fact occurred. Being on the Watch List does not represent a higher level of concern regarding the alleged violations that were detected, but instead indicates cases requiring additional dialogue between EPA, state and local agencies - primarily because of the length of time the alleged violation has gone unaddressed or unresolved.

Date of Government Version: 08/30/2013 Date Data Arrived at EDR: 03/21/2014 Date Made Active in Reports: 06/17/2014 Number of Days to Update: 88 Source: Environmental Protection Agency Telephone: 617-520-3000 Last EDR Contact: 02/02/2021 Next Scheduled EDR Contact: 05/17/2021 Data Release Frequency: Quarterly

2020 COR ACTION: 2020 Corrective Action Program List

The EPA has set ambitious goals for the RCRA Corrective Action program by creating the 2020 Corrective Action Universe. This RCRA cleanup baseline includes facilities expected to need corrective action. The 2020 universe contains a wide variety of sites. Some properties are heavily contaminated while others were contaminated but have since been cleaned up. Still others have not been fully investigated yet, and may require little or no remediation. Inclusion in the 2020 Universe does not necessarily imply failure on the part of a facility to meet its RCRA obligations.

Date of Government Version: 09/30/2017 Date Data Arrived at EDR: 05/08/2018 Date Made Active in Reports: 07/20/2018 Number of Days to Update: 73 Source: Environmental Protection Agency Telephone: 703-308-4044 Last EDR Contact: 02/05/2021 Next Scheduled EDR Contact: 05/17/2021 Data Release Frequency: Varies

TSCA: Toxic Substances Control Act

Toxic Substances Control Act. TSCA identifies manufacturers and importers of chemical substances included on the TSCA Chemical Substance Inventory list. It includes data on the production volume of these substances by plant site.

Date of Government Version: 12/31/2016 Date Data Arrived at EDR: 06/17/2020 Date Made Active in Reports: 09/10/2020 Number of Days to Update: 85 Source: EPA Telephone: 202-260-5521 Last EDR Contact: 03/19/2021 Next Scheduled EDR Contact: 06/28/2021 Data Release Frequency: Every 4 Years

TRIS: Toxic Chemical Release Inventory System

Toxic Release Inventory System. TRIS identifies facilities which release toxic chemicals to the air, water and land in reportable quantities under SARA Title III Section 313.

Date of Government Version: 12/31/2018 Date Data Arrived at EDR: 08/14/2020 Date Made Active in Reports: 11/04/2020 Number of Days to Update: 82 Source: EPA Telephone: 202-566-0250 Last EDR Contact: 02/02/2021 Next Scheduled EDR Contact: 05/31/2021 Data Release Frequency: Annually

SSTS: Section 7 Tracking Systems

Section 7 of the Federal Insecticide, Fungicide and Rodenticide Act, as amended (92 Stat. 829) requires all registered pesticide-producing establishments to submit a report to the Environmental Protection Agency by March 1st each year. Each establishment must report the types and amounts of pesticides, active ingredients and devices being produced, and those having been produced and sold or distributed in the past year.

Date of Government Version: 01/20/2021 Date Data Arrived at EDR: 01/21/2021 Date Made Active in Reports: 03/22/2021 Number of Days to Update: 60 Source: EPA Telephone: 202-564-4203 Last EDR Contact: 04/20/2021 Next Scheduled EDR Contact: 08/02/2021 Data Release Frequency: Annually

ROD: Records Of Decision

Record of Decision. ROD documents mandate a permanent remedy at an NPL (Superfund) site containing technical and health information to aid in the cleanup.

Date of Government Version: 12/30/2020 Date Data Arrived at EDR: 01/14/2021 Date Made Active in Reports: 02/18/2021 Number of Days to Update: 35 Source: EPA Telephone: 703-416-0223 Last EDR Contact: 04/01/2021 Next Scheduled EDR Contact: 06/14/2021 Data Release Frequency: Annually

RMP: Risk Management Plans

When Congress passed the Clean Air Act Amendments of 1990, it required EPA to publish regulations and guidance for chemical accident prevention at facilities using extremely hazardous substances. The Risk Management Program Rule (RMP Rule) was written to implement Section 112(r) of these amendments. The rule, which built upon existing industry codes and standards, requires companies of all sizes that use certain flammable and toxic substances to develop a Risk Management Program, which includes a(n): Hazard assessment that details the potential effects of an accidental release, an accident history of the last five years, and an evaluation of worst-case and alternative accidental releases; Prevention program that includes safety precautions and maintenance, monitoring, and employee training measures; and Emergency response program that spells out emergency health care, employee training measures and procedures for informing the public and response agencies (e.g the fire department) should an accident occur.

Date of Government Version: 11/02/2020 Date Data Arrived at EDR: 11/12/2020 Date Made Active in Reports: 01/25/2021 Number of Days to Update: 74 Source: Environmental Protection Agency Telephone: 202-564-8600 Last EDR Contact: 04/19/2021 Next Scheduled EDR Contact: 08/02/2021 Data Release Frequency: Varies

RAATS: RCRA Administrative Action Tracking System

RCRA Administration Action Tracking System. RAATS contains records based on enforcement actions issued under RCRA pertaining to major violators and includes administrative and civil actions brought by the EPA. For administration actions after September 30, 1995, data entry in the RAATS database was discontinued. EPA will retain a copy of the database for historical records. It was necessary to terminate RAATS because a decrease in agency resources made it impossible to continue to update the information contained in the database.

Date of Government Version: 04/17/1995 Date Data Arrived at EDR: 07/03/1995 Date Made Active in Reports: 08/07/1995 Number of Days to Update: 35 Source: EPA Telephone: 202-564-4104 Last EDR Contact: 06/02/2008 Next Scheduled EDR Contact: 09/01/2008 Data Release Frequency: No Update Planned

PRP: Potentially Responsible Parties A listing of verified Potentially Responsible Pa	rties
Date of Government Version: 12/30/2020 Date Data Arrived at EDR: 01/14/2021 Date Made Active in Reports: 03/05/2021 Number of Days to Update: 50	Source: EPA Telephone: 202-564-6023 Last EDR Contact: 03/11/2021 Next Scheduled EDR Contact: 05/17/2021 Data Release Frequency: Quarterly
PADS: PCB Activity Database System PCB Activity Database. PADS Identifies gener of PCB's who are required to notify the EPA o	rators, transporters, commercial storers and/or brokers and disposers f such activities.
Date of Government Version: 11/19/2020 Date Data Arrived at EDR: 01/08/2021 Date Made Active in Reports: 03/22/2021 Number of Days to Update: 73	Source: EPA Telephone: 202-566-0500 Last EDR Contact: 04/09/2021 Next Scheduled EDR Contact: 07/19/2021 Data Release Frequency: Annually
	m (ICIS) supports the information needs of the national enforcement e needs of the National Pollutant Discharge Elimination System (NPDES)
Date of Government Version: 11/18/2016 Date Data Arrived at EDR: 11/23/2016 Date Made Active in Reports: 02/10/2017 Number of Days to Update: 79	Source: Environmental Protection Agency Telephone: 202-564-2501 Last EDR Contact: 03/31/2021 Next Scheduled EDR Contact: 07/19/2021 Data Release Frequency: Quarterly
FTTS tracks administrative cases and pesticid	deral Insecticide, Fungicide, & Rodenticide Act)/TSCA (Toxic Substances Control Act) le enforcement actions and compliance activities related to FIFRA, Community Right-to-Know Act). To maintain currency, EDR contacts the
Date of Government Version: 04/09/2009 Date Data Arrived at EDR: 04/16/2009 Date Made Active in Reports: 05/11/2009 Number of Days to Update: 25	Source: EPA/Office of Prevention, Pesticides and Toxic Substances Telephone: 202-566-1667 Last EDR Contact: 08/18/2017 Next Scheduled EDR Contact: 12/04/2017 Data Release Frequency: No Update Planned
FTTS INSP: FIFRA/ TSCA Tracking System - FIFR A listing of FIFRA/TSCA Tracking System (FT	A (Federal Insecticide, Fungicide, & Rodenticide Act)/TSCA (Toxic Substances Control Act) TS) inspections and enforcements.
Date of Government Version: 04/09/2009 Date Data Arrived at EDR: 04/16/2009 Date Made Active in Reports: 05/11/2009 Number of Days to Update: 25	Source: EPA Telephone: 202-566-1667 Last EDR Contact: 08/18/2017 Next Scheduled EDR Contact: 12/04/2017 Data Release Frequency: No Update Planned
	y Commission and contains a list of approximately 8,100 sites which th are subject to NRC licensing requirements. To maintain currency,
Date of Government Version: 08/05/2020 Date Data Arrived at EDR: 08/10/2020 Date Made Active in Reports: 10/08/2020 Number of Days to Update: 59	Source: Nuclear Regulatory Commission Telephone: 301-415-7169 Last EDR Contact: 04/16/2021 Next Scheduled EDR Contact: 08/02/2021 Data Release Frequency: Quarterly

COAL ASH DOE: Steam-Electric Plant Operation Data A listing of power plants that store ash in surface ponds.

Date of Government Version: 12/31/2019	Source: Department of Energy
Date Data Arrived at EDR: 12/01/2020	Telephone: 202-586-8719
Date Made Active in Reports: 02/09/2021	Last EDR Contact: 03/05/2021
Number of Days to Update: 70	Next Scheduled EDR Contact: 06/14/2021 Data Release Frequency: Varies

COAL ASH EPA: Coal Combustion Residues Surface Impoundments List

A listing of coal com	bustion residues surface	mpoundments with high hazard potential ratings.
Date of Governmen	t Version: 01/12/2017	Source: Environmental Protection Agency
Date Data Arrived a	t EDR: 03/05/2019	Telephone: N/A
Date Made Active ir	Reports: 11/11/2019	Last EDR Contact: 03/02/2021
Number of Days to	Update: 251	Next Scheduled EDR Contact: 06/14/2021

Data Release Frequency: Varies

PCB TRANSFORMER: PCB Transformer Registration Database

The database of PCB transformer registrations that includes all PCB registration submittals.

Date of Government Version: 09/13/2019	Source: Environmental Protection Agency
Date Data Arrived at EDR: 11/06/2019	Telephone: 202-566-0517
Date Made Active in Reports: 02/10/2020	Last EDR Contact: 02/05/2021
Number of Days to Update: 96	Next Scheduled EDR Contact: 05/17/2021
	Data Release Frequency: Varies

RADINFO: Radiation Information Database

The Radiation Information Database (RADINFO) contains information about facilities that are regulated by U.S. Environmental Protection Agency (EPA) regulations for radiation and radioactivity.

Date of Government Version: 07/01/2019 Date Data Arrived at EDR: 07/01/2019 Date Made Active in Reports: 09/23/2019 Number of Days to Update: 84 Source: Environmental Protection Agency Telephone: 202-343-9775 Last EDR Contact: 03/25/2021 Next Scheduled EDR Contact: 07/12/2021 Data Release Frequency: Quarterly

HIST FTTS: FIFRA/TSCA Tracking System Administrative Case Listing

A complete administrative case listing from the FIFRA/TSCA Tracking System (FTTS) for all ten EPA regions. The information was obtained from the National Compliance Database (NCDB). NCDB supports the implementation of FIFRA (Federal Insecticide, Fungicide, and Rodenticide Act) and TSCA (Toxic Substances Control Act). Some EPA regions are now closing out records. Because of that, and the fact that some EPA regions are not providing EPA Headquarters with updated records, it was decided to create a HIST FTTS database. It included records that may not be included in the newer FTTS database updates. This database is no longer updated.

Date of Government Version: 10/19/2006	Source: Environmental Protection Agency
Date Data Arrived at EDR: 03/01/2007	Telephone: 202-564-2501
Date Made Active in Reports: 04/10/2007	Last EDR Contact: 12/17/2007
Number of Days to Update: 40	Next Scheduled EDR Contact: 03/17/2008
	Data Release Frequency: No Update Planned

HIST FTTS INSP: FIFRA/TSCA Tracking System Inspection & Enforcement Case Listing

A complete inspection and enforcement case listing from the FIFRA/TSCA Tracking System (FTTS) for all ten EPA regions. The information was obtained from the National Compliance Database (NCDB). NCDB supports the implementation of FIFRA (Federal Insecticide, Fungicide, and Rodenticide Act) and TSCA (Toxic Substances Control Act). Some EPA regions are now closing out records. Because of that, and the fact that some EPA regions are not providing EPA Headquarters with updated records, it was decided to create a HIST FTTS database. It included records that may not be included in the newer FTTS database updates. This database is no longer updated.

Date Date	of Government Version: 10/19/2006 Data Arrived at EDR: 03/01/2007 Made Active in Reports: 04/10/2007 ver of Days to Update: 40	Source: Environmental Protection Agency Telephone: 202-564-2501 Last EDR Contact: 12/17/2008 Next Scheduled EDR Contact: 03/17/2008 Data Release Frequency: No Update Planned
	Incident and Accident Data	e Safety Incident and Accident data.
Date Date	of Government Version: 01/02/2020 Data Arrived at EDR: 01/28/2020 Made Active in Reports: 04/17/2020 ver of Days to Update: 80	Source: Department of Transporation, Office of Pipeline Safety Telephone: 202-366-4595 Last EDR Contact: 04/27/2021 Next Scheduled EDR Contact: 08/09/2021 Data Release Frequency: Quarterly
Major		s ibility and standards for cleanup at NPL (Superfund) sites. Released ter settlement by parties to litigation matters.
Date Date	of Government Version: 12/31/2020 Data Arrived at EDR: 01/13/2021 Made Active in Reports: 03/22/2021 Per of Days to Update: 68	Source: Department of Justice, Consent Decree Library Telephone: Varies Last EDR Contact: 04/05/2021 Next Scheduled EDR Contact: 07/19/2021 Data Release Frequency: Varies
The E and n		ystem administered by the EPA that collects data on the generation aptures detailed data from two groups: Large Quantity Generators (LQG) as.
Date Date	of Government Version: 12/31/2017 Data Arrived at EDR: 06/22/2020 Made Active in Reports: 11/20/2020 er of Days to Update: 151	Source: EPA/NTIS Telephone: 800-424-9346 Last EDR Contact: 03/23/2021 Next Scheduled EDR Contact: 07/05/2021 Data Release Frequency: Biennially
This r	SERV: Indian Reservations nap layer portrays Indian administered la 340 acres.	nds of the United States that have any area equal to or greater
Date Date	of Government Version: 12/31/2014 Data Arrived at EDR: 07/14/2015 Made Active in Reports: 01/10/2017 Per of Days to Update: 546	Source: USGS Telephone: 202-208-3710 Last EDR Contact: 04/06/2021 Next Scheduled EDR Contact: 07/19/2021 Data Release Frequency: Semi-Annually
DOE		Program emedial Action Program (FUSRAP) in 1974 to remediate sites where hattan Project and early U.S. Atomic Energy Commission (AEC) operations.
Date Date	of Government Version: 08/08/2017 Data Arrived at EDR: 09/11/2018 Made Active in Reports: 09/14/2018 Per of Days to Update: 3	Source: Department of Energy Telephone: 202-586-3559 Last EDR Contact: 04/28/2021 Next Scheduled EDR Contact: 08/16/2021 Data Release Frequency: Varies
UMTRA: U	ranium Mill Tailings Sites	

Uranium ore was mined by private companies for federal government use in national defense programs. When the mills shut down, large piles of the sand-like material (mill tailings) remain after uranium has been extracted from the ore. Levels of human exposure to radioactive materials from the piles are low; however, in some cases tailings were used as construction materials before the potential health hazards of the tailings were recognized.

Date of Government Version: 08/30/2019 Date Data Arrived at EDR: 11/15/2019 Date Made Active in Reports: 01/28/2020 Number of Days to Update: 74	Source: Department of Energy Telephone: 505-845-0011 Last EDR Contact: 02/18/2021 Next Scheduled EDR Contact: 05/31/2021 Data Release Frequency: Varies
LEAD SMELTER 1: Lead Smelter Sites A listing of former lead smelter site locations.	
Date of Government Version: 12/30/2020 Date Data Arrived at EDR: 01/14/2021 Date Made Active in Reports: 02/09/2021 Number of Days to Update: 26	Source: Environmental Protection Agency Telephone: 703-603-8787 Last EDR Contact: 04/01/2021 Next Scheduled EDR Contact: 07/12/2021 Data Release Frequency: Varies
	e secondary lead smelting was done from 1931and 1964. These sites estion or inhalation of contaminated soil or dust
Date of Government Version: 04/05/2001 Date Data Arrived at EDR: 10/27/2010 Date Made Active in Reports: 12/02/2010 Number of Days to Update: 36	Source: American Journal of Public Health Telephone: 703-305-6451 Last EDR Contact: 12/02/2009 Next Scheduled EDR Contact: N/A Data Release Frequency: No Update Planned
on air pollution point sources regulated by the information comes from source reports by vari steel mills, factories, and universities, and prov	system Facility Subsystem (AFS) nformation Retrieval System (AIRS). AFS contains compliance data U.S. EPA and/or state and local air regulatory agencies. This ous stationary sources of air pollution, such as electric power plants, vides information about the air pollutants they produce. Action, I level plant data. It is used to track emissions and compliance
Date of Government Version: 10/12/2016 Date Data Arrived at EDR: 10/26/2016 Date Made Active in Reports: 02/03/2017 Number of Days to Update: 100	Source: EPA Telephone: 202-564-2496 Last EDR Contact: 09/26/2017 Next Scheduled EDR Contact: 01/08/2018 Data Release Frequency: Annually
US AIRS MINOR: Air Facility System Data A listing of minor source facilities.	
Date of Government Version: 10/12/2016 Date Data Arrived at EDR: 10/26/2016 Date Made Active in Reports: 02/03/2017 Number of Days to Update: 100	Source: EPA Telephone: 202-564-2496 Last EDR Contact: 09/26/2017 Next Scheduled EDR Contact: 01/08/2018 Data Release Frequency: Annually
MINES VIOLATIONS: MSHA Violation Assessment Mines violation and assessment information. E	: Data Department of Labor, Mine Safety & Health Administration.
Date of Government Version: 11/24/2020 Date Data Arrived at EDR: 11/30/2020 Date Made Active in Reports: 01/25/2021 Number of Days to Update: 56	Source: DOL, Mine Safety & Health Admi Telephone: 202-693-9424 Last EDR Contact: 03/01/2021 Next Scheduled EDR Contact: 06/14/2021 Data Release Frequency: Quarterly
US MINES: Mines Master Index File	d for mines active or opened since 1971. The data also includes

Contains all mine identification numbers issued for mines active or opened since 1971. The data also includes violation information.

Date of Government Version: 11/03/2020 Date Data Arrived at EDR: 11/23/2020 Date Made Active in Reports: 01/25/2021 Number of Days to Update: 63 Source: Department of Labor, Mine Safety and Health Administration Telephone: 303-231-5959 Last EDR Contact: 02/24/2021 Next Scheduled EDR Contact: 06/06/2021 Data Release Frequency: Semi-Annually

US MINES 2: Ferrous and Nonferrous Metal Mines Database Listing

This map layer includes ferrous (ferrous metal mines are facilities that extract ferrous metals, such as iron ore or molybdenum) and nonferrous (Nonferrous metal mines are facilities that extract nonferrous metals, such as gold, silver, copper, zinc, and lead) metal mines in the United States.

Date of Government Version: 05/06/2020	Source: USGS
Date Data Arrived at EDR: 05/27/2020	Telephone: 703-648-7709
Date Made Active in Reports: 08/13/2020	Last EDR Contact: 02/26/2021
Number of Days to Update: 78	Next Scheduled EDR Contact: 06/06/2021
	Data Release Frequency: Varies

US MINES 3: Active Mines & Mineral Plants Database Listing

Active Mines and Mineral Processing Plant operations for commodities monitored by the Minerals Information Team of the USGS.

Date of Government Version: 04/14/2011 Date Data Arrived at EDR: 06/08/2011 Date Made Active in Reports: 09/13/2011 Number of Days to Update: 97 Source: USGS Telephone: 703-648-7709 Last EDR Contact: 02/26/2021 Next Scheduled EDR Contact: 06/06/2021 Data Release Frequency: Varies

ABANDONED MINES: Abandoned Mines

An inventory of land and water impacted by past mining (primarily coal mining) is maintained by OSMRE to provide information needed to implement the Surface Mining Control and Reclamation Act of 1977 (SMCRA). The inventory contains information on the location, type, and extent of AML impacts, as well as, information on the cost associated with the reclamation of those problems. The inventory is based upon field surveys by State, Tribal, and OSMRE program officials. It is dynamic to the extent that it is modified as new problems are identified and existing problems are reclaimed.

Date of Government Version: 12/11/2020 Date Data Arrived at EDR: 12/11/2020 Date Made Active in Reports: 03/02/2021 Number of Days to Update: 81 Source: Department of Interior Telephone: 202-208-2609 Last EDR Contact: 03/10/2021 Next Scheduled EDR Contact: 06/21/2021 Data Release Frequency: Quarterly

FINDS: Facility Index System/Facility Registry System

Facility Index System. FINDS contains both facility information and 'pointers' to other sources that contain more detail. EDR includes the following FINDS databases in this report: PCS (Permit Compliance System), AIRS (Aerometric Information Retrieval System), DOCKET (Enforcement Docket used to manage and track information on civil judicial enforcement cases for all environmental statutes), FURS (Federal Underground Injection Control), C-DOCKET (Criminal Docket System used to track criminal enforcement actions for all environmental statutes), FFIS (Federal Facilities Information System), STATE (State Environmental Laws and Statutes), and PADS (PCB Activity Data System).

Date of Government Version: 02/03/2021 Date Data Arrived at EDR: 03/03/2021 Date Made Active in Reports: 04/05/2021 Number of Days to Update: 33 Source: EPA Telephone: (415) 947-8000 Last EDR Contact: 03/03/2021 Next Scheduled EDR Contact: 06/14/2021 Data Release Frequency: Quarterly

UXO: Unexploded Ordnance Sites

A listing of unexploded ordnance site locations

Date of Government Version: 12/31/2018 Date Data Arrived at EDR: 07/02/2020 Date Made Active in Reports: 09/17/2020 Number of Days to Update: 77 Source: Department of Defense Telephone: 703-704-1564 Last EDR Contact: 04/13/2021 Next Scheduled EDR Contact: 07/26/2021 Data Release Frequency: Varies

Date of Government Version: 01/02/2021 Date Data Arrived at EDR: 01/08/2021 Date Made Active in Reports: 03/22/2021 Number of Days to Update: 73	Source: Environmental Protection Agency Telephone: 202-564-2280 Last EDR Contact: 04/06/2021 Next Scheduled EDR Contact: 07/19/2021 Data Release Frequency: Quarterly
	Data Nelease Frequency. Quarteny
DOCKET HWC: Hazardous Waste Compliance D A complete list of the Federal Agency Hazard	
Date of Government Version: 11/03/2020 Date Data Arrived at EDR: 11/17/2020 Date Made Active in Reports: 02/09/2021 Number of Days to Update: 84	Source: Environmental Protection Agency Telephone: 202-564-0527 Last EDR Contact: 02/26/2021 Next Scheduled EDR Contact: 06/06/2021 Data Release Frequency: Varies
FUELS PROGRAM: EPA Fuels Program Register This listing includes facilities that are register Programs. All companies now are required to	ed under the Part 80 (Code of Federal Regulations) EPA Fuels
Date of Government Version: 02/17/2021 Date Data Arrived at EDR: 02/17/2021 Date Made Active in Reports: 03/22/2021 Number of Days to Update: 33	Source: EPA Telephone: 800-385-6164 Last EDR Contact: 02/17/2021 Next Scheduled EDR Contact: 05/31/2021 Data Release Frequency: Quarterly
CA BOND EXP. PLAN: Bond Expenditure Plan Department of Health Services developed as Hazardous Substance Cleanup Bond Act fun	site-specific expenditure plan as the basis for an appropriation of ds. It is not updated.
Date of Government Version: 01/01/1989 Date Data Arrived at EDR: 07/27/1994 Date Made Active in Reports: 08/02/1994 Number of Days to Update: 6	Source: Department of Health Services Telephone: 916-255-2118 Last EDR Contact: 05/31/1994 Next Scheduled EDR Contact: N/A Data Release Frequency: No Update Planned
CORTESE: "Cortese" Hazardous Waste & Substa The sites for the list are designated by the St Board (SWF/LS), and the Department of Tox	ate Water Resource Control Board (LUST), the Integrated Waste
Date of Government Version: 12/17/2020 Date Data Arrived at EDR: 12/17/2020 Date Made Active in Reports: 03/09/2021 Number of Days to Update: 82	Source: CAL EPA/Office of Emergency Information Telephone: 916-323-3400 Last EDR Contact: 03/23/2021 Next Scheduled EDR Contact: 07/05/2021 Data Release Frequency: Quarterly
CUPA LIVERMORE-PLEASANTON: CUPA Facili list of facilities associated with the various CL	, ,
Date of Government Version: 05/01/2019 Date Data Arrived at EDR: 05/14/2019 Date Made Active in Reports: 07/17/2019	Source: Livermore-Pleasanton Fire Department Telephone: 925-454-2361 Last EDR Contact: 02/12/2021 Next Scheduled EDR Contact: 05/24/2021

A listing of dry cleaners in the Antelope Valley Air Quality Management District.

Date of Government Version: 11/23/2020 Date Data Arrived at EDR: 11/24/2020 Date Made Active in Reports: 02/10/2021 Number of Days to Update: 78	Source: Antelope Valley Air Quality Management District Telephone: 661-723-8070 Last EDR Contact: 02/26/2021 Next Scheduled EDR Contact: 06/14/2021 Data Release Frequency: Varies
DRYCLEAN SOUTH COAST: South Coast Air Qua A listing of dry cleaners in the South Coast Air	
Date of Government Version: 11/17/2020 Date Data Arrived at EDR: 11/18/2020 Date Made Active in Reports: 02/04/2021 Number of Days to Update: 78	Source: South Coast Air Quality Management District Telephone: 909-396-3211 Last EDR Contact: 02/22/2021 Next Scheduled EDR Contact: 06/06/2021 Data Release Frequency: Varies
DRYCLEANERS: Cleaner Facilities A list of drycleaner related facilities that have EPA ID numbers. These are facilities with certain SIC codes: power laundries, family and commercial; garment pressing and cleaner's agents; linen supply; coin-operated laundries and cleaning; drycleaning plants, except rugs; carpet and upholster cleaning; industrial launderers; laundry and garment services.	
Date of Government Version: 11/23/2020 Date Data Arrived at EDR: 11/25/2020 Date Made Active in Reports: 02/10/2021 Number of Days to Update: 77	Source: Department of Toxic Substance Control Telephone: 916-327-4498 Last EDR Contact: 02/26/2021 Next Scheduled EDR Contact: 06/14/2021 Data Release Frequency: Annually
EMI: Emissions Inventory Data Toxics and criteria pollutant emissions data co	llected by the ARB and local air pollution agencies.
Date of Government Version: 12/31/2018 Date Data Arrived at EDR: 06/16/2020 Date Made Active in Reports: 08/28/2020 Number of Days to Update: 73	Source: California Air Resources Board Telephone: 916-322-2990 Last EDR Contact: 03/19/2021 Next Scheduled EDR Contact: 06/28/2021 Data Release Frequency: Varies
ENF: Enforcement Action Listing A listing of Water Board Enforcement Actions. Formal is everything except Oral/Verbal Communication, Notice of Violation, Expedited Payment Letter, and Staff Enforcement Letter.	
Date of Government Version: 12/31/2020 Date Data Arrived at EDR: 01/20/2021 Date Made Active in Reports: 04/09/2021 Number of Days to Update: 79	Source: State Water Resoruces Control Board Telephone: 916-445-9379 Last EDR Contact: 04/20/2021 Next Scheduled EDR Contact: 08/02/2021 Data Release Frequency: Varies
Financial Assurance 1: Financial Assurance Informa Financial Assurance information	ation Listing
Date of Government Version: 01/25/2021 Date Data Arrived at EDR: 01/26/2021 Date Made Active in Reports: 04/13/2021 Number of Days to Update: 77	Source: Department of Toxic Substances Control Telephone: 916-255-3628 Last EDR Contact: 04/14/2021 Next Scheduled EDR Contact: 08/02/2021 Data Release Frequency: Varies

Financial Assurance 2: Financial Assurance Information Listing

A listing of financial assurance information for solid waste facilities. Financial assurance is intended to ensure that resources are available to pay for the cost of closure, post-closure care, and corrective measures if the owner or operator of a regulated facility is unable or unwilling to pay.

Date of Government Version: 11/12/2020 Date Data Arrived at EDR: 11/13/2020 Date Made Active in Reports: 01/29/2021 Number of Days to Update: 77 Source: California Integrated Waste Management Board Telephone: 916-341-6066 Last EDR Contact: 02/08/2021 Next Scheduled EDR Contact: 05/24/2021 Data Release Frequency: Varies

HAZNET: Facility and Manifest Data

Facility and Manifest Data. The data is extracted from the copies of hazardous waste manifests received each year by the DTSC. The annual volume of manifests is typically 700,000 - 1,000,000 annually, representing approximately 350,000 - 500,000 shipments. Data are from the manifests submitted without correction, and therefore many contain some invalid values for data elements such as generator ID, TSD ID, waste category, and disposal method. This database begins with calendar year 1993.

Date of Government Version: 12/31/2019Source: California Environmental Protection AgencyDate Data Arrived at EDR: 04/15/2020Telephone: 916-255-1136Date Made Active in Reports: 07/02/2020Last EDR Contact: 04/09/2021Number of Days to Update: 78Next Scheduled EDR Contact: 07/19/2021Data Release Frequency: Annually

ICE: ICE

Contains data pertaining to the Permitted Facilities with Inspections / Enforcements sites tracked in Envirostor.

Source: Department of Toxic Subsances Control
Telephone: 877-786-9427
Last EDR Contact: 02/17/2021
Next Scheduled EDR Contact: 05/31/2021
Data Release Frequency: Quarterly

HIST CORTESE: Hazardous Waste & Substance Site List

The sites for the list are designated by the State Water Resource Control Board [LUST], the Integrated Waste Board [SWF/LS], and the Department of Toxic Substances Control [CALSITES]. This listing is no longer updated by the state agency.

Date of Government Version: 04/01/2001 Date Data Arrived at EDR: 01/22/2009 Date Made Active in Reports: 04/08/2009 Number of Days to Update: 76 Source: Department of Toxic Substances Control Telephone: 916-323-3400 Last EDR Contact: 01/22/2009 Next Scheduled EDR Contact: N/A Data Release Frequency: No Update Planned

HWP: EnviroStor Permitted Facilities Listing

Detailed information on permitted hazardous waste facilities and corrective action ("cleanups") tracked in EnviroStor.

Date of Government Version: 11/13/2020	Source: Department of Toxic Substances Control
Date Data Arrived at EDR: 11/13/2020	Telephone: 916-323-3400
Date Made Active in Reports: 02/01/2021	Last EDR Contact: 02/17/2021
Number of Days to Update: 80	Next Scheduled EDR Contact: 05/31/2021
	Data Release Frequency: Quarterly

HWT: Registered Hazardous Waste Transporter Database

A listing of hazardous waste transporters. In California, unless specifically exempted, it is unlawful for any person to transport hazardous wastes unless the person holds a valid registration issued by DTSC. A hazardous waste transporter registration is valid for one year and is assigned a unique registration number.

Date of Government Version: 01/05/2021 Date Data Arrived at EDR: 01/05/2021 Date Made Active in Reports: 03/18/2021 Number of Days to Update: 72 Source: Department of Toxic Substances Control Telephone: 916-440-7145 Last EDR Contact: 04/06/2021 Next Scheduled EDR Contact: 07/19/2021 Data Release Frequency: Quarterly

MINES: Mines Site Location Listing A listing of mine site locations from the Office	of Mine Reclamation.
Date of Government Version: 03/08/2021 Date Data Arrived at EDR: 03/09/2021 Date Made Active in Reports: 03/30/2021 Number of Days to Update: 21	Source: Department of Conservation Telephone: 916-322-1080 Last EDR Contact: 03/09/2021 Next Scheduled EDR Contact: 06/21/2021 Data Release Frequency: Quarterly
	IWMP) ensures the proper handling and disposal of medical waste by permitting ent Facilities (PDF) and Transfer Stations (PDF) throughout the
Date of Government Version: 10/30/2020 Date Data Arrived at EDR: 12/01/2020 Date Made Active in Reports: 02/12/2021 Number of Days to Update: 73	Source: Department of Public Health Telephone: 916-558-1784 Last EDR Contact: 03/03/2021 Next Scheduled EDR Contact: 06/14/2021 Data Release Frequency: Varies
NPDES: NPDES Permits Listing A listing of NPDES permits, including stormwa	ater.
Date of Government Version: 11/09/2020 Date Data Arrived at EDR: 11/10/2020 Date Made Active in Reports: 01/27/2021 Number of Days to Update: 78	Source: State Water Resources Control Board Telephone: 916-445-9379 Last EDR Contact: 02/09/2021 Next Scheduled EDR Contact: 05/24/2021 Data Release Frequency: Quarterly
	the Department of Pesticide Regulation. The DPR issues licenses s that apply or sell pesticides; Pest control dealers and brokers; applications.
Date of Government Version: 11/30/2020 Date Data Arrived at EDR: 12/01/2020 Date Made Active in Reports: 02/12/2021 Number of Days to Update: 73	Source: Department of Pesticide Regulation Telephone: 916-445-4038 Last EDR Contact: 03/03/2021 Next Scheduled EDR Contact: 06/14/2021 Data Release Frequency: Quarterly
PROC: Certified Processors Database A listing of certified processors.	
Date of Government Version: 03/09/2021 Date Data Arrived at EDR: 03/09/2021 Date Made Active in Reports: 03/31/2021 Number of Days to Update: 22	Source: Department of Conservation Telephone: 916-323-3836 Last EDR Contact: 03/09/2021 Next Scheduled EDR Contact: 06/21/2021 Data Release Frequency: Quarterly
	d to counties by the State Water Resources Control Board and the atabase is no longer updated by the reporting agency.
Date of Government Version: 12/07/2020 Date Data Arrived at EDR: 12/09/2020 Date Made Active in Reports: 12/10/2020 Number of Days to Update: 1	Source: State Water Resources Control Board Telephone: 916-445-3846 Last EDR Contact: 03/12/2021 Next Scheduled EDR Contact: 06/28/2021 Data Releases Erroguener: No Lindate Planned

Data Release Frequency: No Update Planned

UIC: UIC Listing

A listing of wells identified as underground injection wells, in the California Oil and Gas Wells database.

Date of Government Version: 03/08/2021 Date Data Arrived at EDR: 03/09/2021 Date Made Active in Reports: 03/31/2021 Number of Days to Update: 22 Source: Deaprtment of Conservation Telephone: 916-445-2408 Last EDR Contact: 03/09/2021 Next Scheduled EDR Contact: 06/21/2021 Data Release Frequency: Varies

UIC GEO: Underground Injection Control Sites (GEOTRACKER) Underground control injection sites

Date of Government Version: 03/08/2021 Date Data Arrived at EDR: 03/09/2021 Date Made Active in Reports: 03/30/2021 Number of Days to Update: 21

Source: State Water Resource Control Board Telephone: 866-480-1028 Last EDR Contact: 03/09/2021 Next Scheduled EDR Contact: 06/21/2021 Data Release Frequency: Varies

WASTEWATER PITS: Oil Wastewater Pits Listing

Water officials discovered that oil producers have been dumping chemical-laden wastewater into hundreds of unlined pits that are operating without proper permits. Inspections completed by the Central Valley Regional Water Quality Control Board revealed the existence of previously unidentified waste sites. The water boards review found that more than one-third of the region's active disposal pits are operating without permission.

Date of Government Version: 11/19/2019 Date Data Arrived at EDR: 01/07/2020 Date Made Active in Reports: 03/09/2020 Number of Days to Update: 62 Source: RWQCB, Central Valley Region Telephone: 559-445-5577 Last EDR Contact: 04/09/2021 Next Scheduled EDR Contact: 07/19/2021 Data Release Frequency: Varies

WDS: Waste Discharge System

Sites which have been issued waste discharge requirements.

tate Water Resources Control Board
: 916-341-5227
Contact: 02/16/2021
duled EDR Contact: 05/31/2021 ase Frequency: No Update Planned

WIP: Well Investigation Program Case List

Well Investigation Program case in the San Gabriel and San Fernando Valley area.

Date of Government Version: 07/03/2009	Source: Los Angeles Water Quality Control Board
Date Data Arrived at EDR: 07/21/2009	Telephone: 213-576-6726
Date Made Active in Reports: 08/03/2009	Last EDR Contact: 03/19/2021
Number of Days to Update: 13	Next Scheduled EDR Contact: 07/05/2021
	Data Release Frequency: No Update Planned

MILITARY PRIV SITES: Military Privatized Sites (GEOTRACKER) Military privatized sites

Date of Government Version: 03/08/2021 Date Data Arrived at EDR: 03/09/2021 Date Made Active in Reports: 03/30/2021 Number of Days to Update: 21 Source: State Water Resources Control Board Telephone: 866-480-1028 Last EDR Contact: 03/09/2021 Next Scheduled EDR Contact: 06/21/2021 Data Release Frequency: Varies

PROJECT: Project Sites (GEOTRACKER) Projects sites

Date of Government Version: 03/08/2021 Date Data Arrived at EDR: 03/09/2021 Date Made Active in Reports: 03/30/2021 Number of Days to Update: 21 Source: State Water Resources Control Board Telephone: 866-480-1028 Last EDR Contact: 03/09/2021 Next Scheduled EDR Contact: 06/21/2021 Data Release Frequency: Varies

WDR: Waste Discharge Requirements Listing

In general, the Waste Discharge Requirements (WDRs) Program (sometimes also referred to as the "Non Chapter 15 (Non 15) Program") regulates point discharges that are exempt pursuant to Subsection 20090 of Title 27 and not subject to the Federal Water Pollution Control Act. Exemptions from Title 27 may be granted for nine categories of discharges (e.g., sewage, wastewater, etc.) that meet, and continue to meet, the preconditions listed for each specific exemption. The scope of the WDRs Program also includes the discharge of wastes classified as inert, pursuant to section 20230 of Title 27.

Date of Government Version: 03/09/2021 Date Data Arrived at EDR: 03/09/2021 Date Made Active in Reports: 03/31/2021 Number of Days to Update: 22 Source: State Water Resources Control Board Telephone: 916-341-5810 Last EDR Contact: 03/09/2021 Next Scheduled EDR Contact: 06/21/2021 Data Release Frequency: Quarterly

CIWQS: California Integrated Water Quality System

The California Integrated Water Quality System (CIWQS) is a computer system used by the State and Regional Water Quality Control Boards to track information about places of environmental interest, manage permits and other orders, track inspections, and manage violations and enforcement activities.

Date of Government Version: 11/30/2020 Date Data Arrived at EDR: 12/01/2020 Date Made Active in Reports: 02/12/2021 Number of Days to Update: 73 Source: State Water Resources Control Board Telephone: 866-794-4977 Last EDR Contact: 03/03/2021 Next Scheduled EDR Contact: 06/14/2021 Data Release Frequency: Varies

CERS: CalEPA Regulated Site Portal Data

The CalEPA Regulated Site Portal database combines data about environmentally regulated sites and facilities in California into a single database. It combines data from a variety of state and federal databases, and provides an overview of regulated activities across the spectrum of environmental programs for any given location in California. These activities include hazardous materials and waste, state and federal cleanups, impacted ground and surface waters, and toxic materials

Date of Government Version: 01/20/2021 Date Data Arrived at EDR: 01/20/2021 Date Made Active in Reports: 04/08/2021 Number of Days to Update: 78 Source: California Environmental Protection Agency Telephone: 916-323-2514 Last EDR Contact: 04/20/2021 Next Scheduled EDR Contact: 08/02/2021 Data Release Frequency: Varies

NON-CASE INFO: Non-Case Information Sites (GEOTRACKER) Non-Case Information sites

Date of Government Version: 03/08/2021 Date Data Arrived at EDR: 03/09/2021 Date Made Active in Reports: 03/30/2021 Number of Days to Update: 21 Source: State Water Resources Control Board Telephone: 866-480-1028 Last EDR Contact: 03/09/2021 Next Scheduled EDR Contact: 06/21/2021 Data Release Frequency: Varies

OTHER OIL GAS: Other Oil & Gas Projects Sites (GEOTRACKER) Other Oil & Gas Projects sites

Date of Government Version: 03/08/2021	Source: State Water Resources Control Board
Date Data Arrived at EDR: 03/09/2021	Telephone: 866-480-1028
Date Made Active in Reports: 03/30/2021	Last EDR Contact: 03/09/2021
Number of Days to Update: 21	Next Scheduled EDR Contact: 06/21/2021
	Data Release Frequency: Varies

PROD WATER PONDS: Produced Water Ponds S Produced water ponds sites	Sites (GEOTRACKER)
Date of Government Version: 03/08/2021 Date Data Arrived at EDR: 03/09/2021 Date Made Active in Reports: 03/30/2021 Number of Days to Update: 21	Source: State Water Resources Control Board Telephone: 866-480-1028 Last EDR Contact: 03/09/2021 Next Scheduled EDR Contact: 06/21/2021 Data Release Frequency: Varies
SAMPLING POINT: Sampling Point ? Public Sites Sampling point - public sites	(GEOTRACKER)
Date of Government Version: 03/08/2021 Date Data Arrived at EDR: 03/09/2021 Date Made Active in Reports: 03/30/2021 Number of Days to Update: 21	Source: State Water Resources Control Board Telephone: 866-480-1028 Last EDR Contact: 03/09/2021 Next Scheduled EDR Contact: 06/21/2021 Data Release Frequency: Varies
	ans, a depiction of the monitoring network, and the facilities, boundaries, and the features (oil and gas wells, produced water ponds, UIC
Date of Government Version: 03/08/2021 Date Data Arrived at EDR: 03/09/2021 Date Made Active in Reports: 03/30/2021 Number of Days to Update: 21	Source: State Water Resources Control Board Telephone: 866-480-1028 Last EDR Contact: 03/09/2021 Next Scheduled EDR Contact: 06/21/2021 Data Release Frequency: Varies
	king System that stores ID number information since the early 1980s and ts both manifest copies from the generator and destination facility.
Date of Government Version: 04/08/2021 Date Data Arrived at EDR: 04/09/2021 Date Made Active in Reports: 04/20/2021 Number of Days to Update: 11	Source: Department of Toxic Substances Control Telephone: 916-324-2444 Last EDR Contact: 04/05/2021 Next Scheduled EDR Contact: 07/19/2021 Data Release Frequency: Varies
	ation system that contains data on National Pollutant Discharge Elimination CS tracks the permit, compliance, and enforcement status of NPDES
Date of Government Version: 07/14/2011 Date Data Arrived at EDR: 08/05/2011 Date Made Active in Reports: 09/29/2011 Number of Days to Update: 55	Source: EPA, Office of Water Telephone: 202-564-2496 Last EDR Contact: 03/31/2021 Next Scheduled EDR Contact: 07/19/2021 Data Release Frequency: Semi-Annually
PCS ENF: Enforcement data No description is available for this data	
Date of Government Version: 12/31/2014 Date Data Arrived at EDR: 02/05/2015 Date Made Active in Reports: 03/06/2015 Number of Days to Update: 29	Source: EPA Telephone: 202-564-2497 Last EDR Contact: 03/31/2021 Next Scheduled EDR Contact: 07/19/2021 Data Release Frequency: Varies

Data Release Frequency: Varies

Source: USGS

Telephone: 703-648-6533

Last EDR Contact: 02/26/2021

Data Release Frequency: Varies

MINES MRDS: Mineral Resources Data System Mineral Resources Data System

> Date of Government Version: 04/06/2018 Date Data Arrived at EDR: 10/21/2019 Date Made Active in Reports: 10/24/2019 Number of Days to Update: 3

PCS INACTIVE: Listing of Inactive PCS Permits

An inactive permit is a facility that has shut down or is no longer discharging.

Date of Government Version: 11/05/2014	Source:
Date Data Arrived at EDR: 01/06/2015	Telephor
Date Made Active in Reports: 05/06/2015	Last EDF
Number of Days to Update: 120	Next Sch

Source: EPA Telephone: 202-564-2496 Last EDR Contact: 03/31/2021 Next Scheduled EDR Contact: 07/19/2021 Data Release Frequency: Semi-Annually

Next Scheduled EDR Contact: 09/10/2018

EDR HIGH RISK HISTORICAL RECORDS

EDR Exclusive Records

EDR MGP: EDR Proprietary Manufactured Gas Plants

The EDR Proprietary Manufactured Gas Plant Database includes records of coal gas plants (manufactured gas plants) compiled by EDR's researchers. Manufactured gas sites were used in the United States from the 1800's to 1950's to produce a gas that could be distributed and used as fuel. These plants used whale oil, rosin, coal, or a mixture of coal, oil, and water that also produced a significant amount of waste. Many of the byproducts of the gas production, such as coal tar (oily waste containing volatile and non-volatile chemicals), sludges, oils and other compounds are potentially hazardous to human health and the environment. The byproduct from this process was frequently disposed of directly at the plant site and can remain or spread slowly, serving as a continuous source of soil and groundwater contamination.

Date of Government Version: N/A Date Data Arrived at EDR: N/A Date Made Active in Reports: N/A Number of Days to Update: N/A Source: EDR, Inc. Telephone: N/A Last EDR Contact: N/A Next Scheduled EDR Contact: N/A Data Release Frequency: No Update Planned

EDR Hist Auto: EDR Exclusive Historical Auto Stations

EDR has searched selected national collections of business directories and has collected listings of potential gas station/filling station/service station sites that were available to EDR researchers. EDR's review was limited to those categories of sources that might, in EDR's opinion, include gas station/filling station/service station establishments. The categories reviewed included, but were not limited to gas, gas station, gasoline station, filling station, auto, automobile repair, auto service station, service station, etc. This database falls within a category of information EDR classifies as "High Risk Historical Records", or HRHR. EDR's HRHR effort presents unique and sometimes proprietary data about past sites and operations that typically create environmental concerns, but may not show up in current government records searches.

Date of Government Version: N/A Date Data Arrived at EDR: N/A Date Made Active in Reports: N/A Number of Days to Update: N/A Source: EDR, Inc. Telephone: N/A Last EDR Contact: N/A Next Scheduled EDR Contact: N/A Data Release Frequency: Varies

EDR Hist Cleaner: EDR Exclusive Historical Cleaners

EDR has searched selected national collections of business directories and has collected listings of potential dry cleaner sites that were available to EDR researchers. EDR's review was limited to those categories of sources that might, in EDR's opinion, include dry cleaning establishments. The categories reviewed included, but were not limited to dry cleaners, cleaners, laundry, laundromat, cleaning/laundry, wash & dry etc. This database falls within a category of information EDR classifies as "High Risk Historical Records", or HRHR. EDR's HRHR effort presents unique and sometimes proprietary data about past sites and operations that typically create environmental concerns, but may not show up in current government records searches.

Source: EDR, Inc.

Next Scheduled EDR Contact: N/A Data Release Frequency: Varies

Telephone: N/A Last EDR Contact: N/A

Date of Government Version: N/A Date Data Arrived at EDR: N/A Date Made Active in Reports: N/A Number of Days to Update: N/A

COUNTY RECORDS

ALAMEDA COUNTY:

CS ALAMEDA: Contaminated Sites

A listing of contaminated sites overseen by the Toxic Release Program (oil and groundwater contamination from chemical releases and spills) and the Leaking Underground Storage Tank Program (soil and ground water contamination from leaking petroleum USTs).

Date of Government Version: 01/09/2019Source: Alameda County Environmental Health ServicesDate Data Arrived at EDR: 01/11/2019Telephone: 510-567-6700Date Made Active in Reports: 03/05/2019Last EDR Contact: 03/31/2021Number of Days to Update: 53Next Scheduled EDR Contact: 07/19/2021Data Release Frequency: Semi-Annually

UST ALAMEDA: Underground Tanks

Underground storage tank sites located in Alameda county.

Date of Government Version: 03/17/2021Source: Alameda County Environmental Health ServicesDate Data Arrived at EDR: 03/18/2021Telephone: 510-567-6700Date Made Active in Reports: 03/25/2021Last EDR Contact: 03/17/2021Number of Days to Update: 7Next Scheduled EDR Contact: 07/19/2021Data Release Frequency: Semi-Annually

AMADOR COUNTY:

CUPA AMADOR: CUPA Facility List Cupa Facility List

> Date of Government Version: 02/02/2021 Date Data Arrived at EDR: 02/04/2021 Date Made Active in Reports: 04/23/2021 Number of Days to Update: 78

Source: Amador County Environmental Health Telephone: 209-223-6439 Last EDR Contact: 04/27/2021 Next Scheduled EDR Contact: 08/16/2021 Data Release Frequency: Varies

BUTTE COUNTY:

CUPA BUTTE: CUPA Facility Listing Cupa facility list.

> Date of Government Version: 04/21/2017 Date Data Arrived at EDR: 04/25/2017 Date Made Active in Reports: 08/09/2017 Number of Days to Update: 106

Source: Public Health Department Telephone: 530-538-7149 Last EDR Contact: 03/31/2021 Next Scheduled EDR Contact: 07/19/2021 Data Release Frequency: No Update Planned

CALVERAS COUNTY:

CUPA CALVERAS: CUPA Facility Listing Cupa Facility Listing

Date of Government Version: 12/15/2020 Date Data Arrived at EDR: 12/16/2020 Date Made Active in Reports: 12/24/2020 Number of Days to Update: 8 Source: Calveras County Environmental Health Telephone: 209-754-6399 Last EDR Contact: 04/14/2021 Next Scheduled EDR Contact: 07/05/2021 Data Release Frequency: Quarterly

COLUSA COUNTY:

CUPA COLUSA: CUPA Facility List Cupa facility list.

> Date of Government Version: 04/06/2020 Date Data Arrived at EDR: 04/23/2020 Date Made Active in Reports: 07/10/2020 Number of Days to Update: 78

Source: Health & Human Services Telephone: 530-458-0396 Last EDR Contact: 04/27/2021 Next Scheduled EDR Contact: 08/16/2021 Data Release Frequency: Semi-Annually

CONTRA COSTA COUNTY:

SL CONTRA COSTA: Site List

List includes sites from the underground tank, hazardous waste generator and business plan/2185 programs.

Date of Government Version: 01/25/2021	Source: Contra Costa Health Services Department
Date Data Arrived at EDR: 01/26/2021	Telephone: 925-646-2286
Date Made Active in Reports: 04/16/2021	Last EDR Contact: 04/20/2021
Number of Days to Update: 80	Next Scheduled EDR Contact: 08/09/2021
	Data Release Frequency: Semi-Annually

DEL NORTE COUNTY:

CUPA DEL NORTE: CUPA Facility List Cupa Facility list

> Date of Government Version: 12/17/2020 Date Data Arrived at EDR: 01/28/2021 Date Made Active in Reports: 04/16/2021 Number of Days to Update: 78

Source: Del Norte County Environmental Health Division Telephone: 707-465-0426 Last EDR Contact: 04/21/2021 Next Scheduled EDR Contact: 08/09/2021 Data Release Frequency: Varies

EL DORADO COUNTY:

CUPA EL DORADO: CUPA Facility List CUPA facility list.

Date of Government Version: 10/22/2020 Date Data Arrived at EDR: 11/03/2020 Date Made Active in Reports: 01/20/2021 Number of Days to Update: 78 Source: El Dorado County Environmental Management Department Telephone: 530-621-6623 Last EDR Contact: 04/21/2021 Next Scheduled EDR Contact: 08/09/2021 Data Release Frequency: Varies

FRESNO COUNTY:

CUPA FRESNO: CUPA Resources List

Certified Unified Program Agency. CUPA's are responsible for implementing a unified hazardous materials and hazardous waste management regulatory program. The agency provides oversight of businesses that deal with hazardous materials, operate underground storage tanks or aboveground storage tanks.

Date of Government Version: 01/14/2021 Date Data Arrived at EDR: 01/15/2021 Date Made Active in Reports: 04/05/2021 Number of Days to Update: 80 Source: Dept. of Community Health Telephone: 559-445-3271 Last EDR Contact: 04/01/2021 Next Scheduled EDR Contact: 07/12/2021 Data Release Frequency: Semi-Annually

GLENN COUNTY:

CUPA GLENN: CUPA Facility List Cupa facility list

> Date of Government Version: 01/22/2018 Date Data Arrived at EDR: 01/24/2018 Date Made Active in Reports: 03/14/2018 Number of Days to Update: 49

Source: Glenn County Air Pollution Control District Telephone: 830-934-6500 Last EDR Contact: 04/14/2021 Next Scheduled EDR Contact: 08/02/2021 Data Release Frequency: No Update Planned

HUMBOLDT COUNTY:

CUPA HUMBOLDT: CUPA Facility List CUPA facility list.

> Date of Government Version: 11/18/2020 Date Data Arrived at EDR: 11/19/2020 Date Made Active in Reports: 02/04/2021 Number of Days to Update: 77

Source: Humboldt County Environmental Health Telephone: N/A Last EDR Contact: 02/16/2021 Next Scheduled EDR Contact: 05/31/2021 Data Release Frequency: Semi-Annually

IMPERIAL COUNTY:

CUPA IMPERIAL: CUPA Facility List Cupa facility list.

> Date of Government Version: 01/19/2021 Date Data Arrived at EDR: 01/20/2021 Date Made Active in Reports: 04/08/2021 Number of Days to Update: 78

Source: San Diego Border Field Office Telephone: 760-339-2777 Last EDR Contact: 04/14/2021 Next Scheduled EDR Contact: 08/02/2021 Data Release Frequency: Varies

INYO COUNTY:

CUPA INYO: CUPA Facility List Cupa facility list.

> Date of Government Version: 04/02/2018 Date Data Arrived at EDR: 04/03/2018 Date Made Active in Reports: 06/14/2018 Number of Days to Update: 72

Source: Inyo County Environmental Health Services Telephone: 760-878-0238 Last EDR Contact: 02/16/2021 Next Scheduled EDR Contact: 05/31/2021 Data Release Frequency: Varies

KERN COUNTY:

CUPA KERN: CUPA Facility List

A listing of sites included in the Kern County Hazardous Material Business Plan.

Date of Government Version: 10/29/2020 Date Data Arrived at EDR: 10/30/2020 Date Made Active in Reports: 01/15/2021 Number of Days to Update: 77

Source: Kern County Public Health Telephone: 661-321-3000 Last EDR Contact: 04/27/2021 Next Scheduled EDR Contact: 08/16/2021 Data Release Frequency: Varies

UST KERN: Underground Storage Tank Sites & Tank Listing Kern County Sites and Tanks Listing.

Date of Government Version: 01/19/2021 Date Data Arrived at EDR: 01/21/2021	Source: Kern County Environment Health Services Department Telephone: 661-862-8700
Date Made Active in Reports: 01/28/2021	Last EDR Contact: 04/27/2021
Number of Days to Update: 7	Next Scheduled EDR Contact: 08/16/2021
	Data Release Frequency: Quarterly

KINGS COUNTY:

CUPA KINGS: CUPA Facility List

A listing of sites included in the county's Certified Unified Program Agency database. California's Secretary for Environmental Protection established the unified hazardous materials and hazardous waste regulatory program as required by chapter 6.11 of the California Health and Safety Code. The Unified Program consolidates the administration, permits, inspections, and enforcement activities.

Date of Government Version: 12/03/2020 Date Data Arrived at EDR: 01/26/2021 Date Made Active in Reports: 04/14/2021 Number of Days to Update: 78

Source: Kings County Department of Public Health Telephone: 559-584-1411 Last EDR Contact: 02/16/2021 Next Scheduled EDR Contact: 05/31/2021 Data Release Frequency: Varies

LAKE COUNTY:

CUPA LAKE: CUPA Facility List Cupa facility list

> Date of Government Version: 02/10/2021 Date Data Arrived at EDR: 02/12/2021 Date Made Active in Reports: 03/11/2021 Number of Days to Update: 27

Source: Lake County Environmental Health Telephone: 707-263-1164 Last EDR Contact: 04/07/2021 Next Scheduled EDR Contact: 07/26/2021 Data Release Frequency: Varies

LASSEN COUNTY:

CUPA LASSEN: CUPA Facility List Cupa facility list

Date of Government Version: 07/31/2020 Date Data Arrived at EDR: 08/21/2020 Date Made Active in Reports: 11/09/2020 Number of Days to Update: 80

Source: Lassen County Environmental Health Telephone: 530-251-8528 Last EDR Contact: 04/27/2021 Next Scheduled EDR Contact: 08/02/2021 Data Release Frequency: Varies

LOS ANGELES COUNTY:

AOCONCERN: Key Areas of Concerns in Los Angeles County

San Gabriel Valley areas where VOC contamination is at or above the MCL as designated by region 9 EPA office. Date of Government Version: 3/30/2009 Exide Site area is a cleanup plan of lead-impacted soil surrounding the former Exide Facility as designated by the DTSC. Date of Government Version: 7/17/2017

Date of Government Version: 03/30/2009 Date Data Arrived at EDR: 03/31/2009 Date Made Active in Reports: 10/23/2009 Number of Days to Update: 206	Source: N/A Telephone: N/A Last EDR Contact: 03/12/2021 Next Scheduled EDR Contact: 06/28/2021 Data Release Frequency: No Update Planned
HMS LOS ANGELES: HMS: Street Number List Industrial Waste and Underground Storage Ta	ank Sites.
Date of Government Version: 01/11/2021 Date Data Arrived at EDR: 01/12/2021 Date Made Active in Reports: 03/25/2021 Number of Days to Update: 72	Source: Department of Public Works Telephone: 626-458-3517 Last EDR Contact: 04/05/2021 Next Scheduled EDR Contact: 07/19/2021 Data Release Frequency: Semi-Annually
LF LOS ANGELES: List of Solid Waste Facilities Solid Waste Facilities in Los Angeles County.	
Date of Government Version: 01/11/2021 Date Data Arrived at EDR: 01/12/2021 Date Made Active in Reports: 03/26/2021 Number of Days to Update: 73	Source: La County Department of Public Works Telephone: 818-458-5185 Last EDR Contact: 04/13/2021 Next Scheduled EDR Contact: 07/26/2021 Data Release Frequency: Varies
LF LOS ANGELES CITY: City of Los Angeles Land Landfills owned and maintained by the City of	
Date of Government Version: 12/31/2019 Date Data Arrived at EDR: 08/17/2020 Date Made Active in Reports: 11/05/2020 Number of Days to Update: 80	Source: Engineering & Construction Division Telephone: 213-473-7869 Last EDR Contact: 04/07/2021 Next Scheduled EDR Contact: 07/26/2021 Data Release Frequency: Varies
LOS ANGELES AST: Active & Inactive AST Invent A listing of active & inactive above ground pet Angeles.	ory roleum storage tank site locations, located in the City of Los
Date of Government Version: 06/01/2019 Date Data Arrived at EDR: 06/25/2019 Date Made Active in Reports: 08/22/2019 Number of Days to Update: 58	Source: Los Angeles Fire Department Telephone: 213-978-3800 Last EDR Contact: 03/26/2021 Next Scheduled EDR Contact: 07/05/2021 Data Release Frequency: Varies
and emanate methane gas. The shapefile con refuse material. Information used to create this	bresent known disposal sites in Los Angeles County that may produce tains disposal sites within Los Angeles County that once accepted degradable s data was extracted from a landfill survey performed by County as well as historical records from CalRecycle, Regional Water Quality
Date of Government Version: 02/04/2021 Date Data Arrived at EDR: 04/16/2021 Date Made Active in Reports: 04/21/2021 Number of Days to Update: 5	Source: Los Angeles County Department of Public Works Telephone: 626-458-6973 Last EDR Contact: 04/16/2021 Next Scheduled EDR Contact: 07/26/2021 Data Release Frequency: No Update Planned

LOS ANGELES HM: Active & Inactive Hazardous Materials Inventory

A listing of active & inactive hazardous materials facility locations, located in the City of Los Angeles.

Date of Government Version: 06/01/2019 Date Data Arrived at EDR: 06/25/2019 Date Made Active in Reports: 08/22/2019 Number of Days to Update: 58	Source: Los Angeles Fire Department Telephone: 213-978-3800 Last EDR Contact: 03/26/2021 Next Scheduled EDR Contact: 07/05/2021 Data Release Frequency: Varies
LOS ANGELES UST: Active & Inactive UST Invent A listing of active & inactive underground stora sites, located in the City of Los Angeles.	ory ge tank site locations and underground storage tank historical
Date of Government Version: 06/01/2019 Date Data Arrived at EDR: 06/25/2019 Date Made Active in Reports: 08/22/2019 Number of Days to Update: 58	Source: Los Angeles Fire Department Telephone: 213-978-3800 Last EDR Contact: 03/26/2021 Next Scheduled EDR Contact: 07/05/2021 Data Release Frequency: Varies
SITE MIT LOS ANGELES: Site Mitigation List Industrial sites that have had some sort of spill	or complaint.
Date of Government Version: 10/19/2020 Date Data Arrived at EDR: 01/12/2021 Date Made Active in Reports: 03/26/2021 Number of Days to Update: 73	Source: Community Health Services Telephone: 323-890-7806 Last EDR Contact: 04/16/2021 Next Scheduled EDR Contact: 07/26/2021 Data Release Frequency: Annually
UST EL SEGUNDO: City of El Segundo Undergrou Underground storage tank sites located in El S	-
Date of Government Version: 01/21/2017 Date Data Arrived at EDR: 04/19/2017 Date Made Active in Reports: 05/10/2017 Number of Days to Update: 21	Source: City of El Segundo Fire Department Telephone: 310-524-2236 Last EDR Contact: 04/07/2021 Next Scheduled EDR Contact: 07/26/2021 Data Release Frequency: No Update Planned
UST LONG BEACH: City of Long Beach Undergrou Underground storage tank sites located in the	
Date of Government Version: 04/22/2019 Date Data Arrived at EDR: 04/23/2019 Date Made Active in Reports: 06/27/2019 Number of Days to Update: 65	Source: City of Long Beach Fire Department Telephone: 562-570-2563 Last EDR Contact: 04/14/2021 Next Scheduled EDR Contact: 08/02/2021 Data Release Frequency: Varies
UST TORRANCE: City of Torrance Underground S Underground storage tank sites located in the	
Date of Government Version: 09/11/2020 Date Data Arrived at EDR: 10/07/2020 Date Made Active in Reports: 12/23/2020 Number of Days to Update: 77	Source: City of Torrance Fire Department Telephone: 310-618-2973 Last EDR Contact: 04/23/2021 Next Scheduled EDR Contact: 08/02/2021 Data Release Frequency: Semi-Annually
MADERA COUNTY:	

CUPA MADERA: CUPA Facility List

A listing of sites included in the county's Certified Unified Program Agency database. California's Secretary for Environmental Protection established the unified hazardous materials and hazardous waste regulatory program as required by chapter 6.11 of the California Health and Safety Code. The Unified Program consolidates the administration, permits, inspections, and enforcement activities.

Date of Government Version: 08/10/2020 Date Data Arrived at EDR: 08/12/2020 Date Made Active in Reports: 10/23/2020 Number of Days to Update: 72 Source: Madera County Environmental Health Telephone: 559-675-7823 Last EDR Contact: 02/16/2021 Next Scheduled EDR Contact: 05/31/2021 Data Release Frequency: Varies

MARIN COUNTY:

UST MARIN: Underground Storage Tank Sites Currently permitted USTs in Marin County.

> Date of Government Version: 09/26/2018 Date Data Arrived at EDR: 10/04/2018 Date Made Active in Reports: 11/02/2018 Number of Days to Update: 29

Source: Public Works Department Waste Management Telephone: 415-473-6647 Last EDR Contact: 03/25/2021 Next Scheduled EDR Contact: 07/12/2021 Data Release Frequency: Semi-Annually

MENDOCINO COUNTY:

UST MENDOCINO: Mendocino County UST Database A listing of underground storage tank locations in Mendocino County.

Date of Government Version: 12/21/2020 Date Data Arrived at EDR: 12/21/2020 Date Made Active in Reports: 03/10/2021 Number of Days to Update: 79 Source: Department of Public Health Telephone: 707-463-4466 Last EDR Contact: 02/22/2021 Next Scheduled EDR Contact: 06/06/2021 Data Release Frequency: Annually

MERCED COUNTY:

CUPA MERCED: CUPA Facility List CUPA facility list.

> Date of Government Version: 02/04/2021 Date Data Arrived at EDR: 02/09/2021 Date Made Active in Reports: 02/18/2021 Number of Days to Update: 9

Source: Merced County Environmental Health Telephone: 209-381-1094 Last EDR Contact: 01/29/2021 Next Scheduled EDR Contact: 05/31/2021 Data Release Frequency: Varies

MONO COUNTY:

CUPA MONO: CUPA Facility List CUPA Facility List

> Date of Government Version: 11/16/2020 Date Data Arrived at EDR: 11/23/2020 Date Made Active in Reports: 02/08/2021 Number of Days to Update: 77

Source: Mono County Health Department Telephone: 760-932-5580 Last EDR Contact: 02/22/2021 Next Scheduled EDR Contact: 06/06/3021 Data Release Frequency: Varies

MONTEREY COUNTY:

CUPA MONTEREY: CUPA Facility Listing CUPA Program listing from the Environmental Health Division.

Date of Government Version: 01/08/2021 Date Data Arrived at EDR: 01/12/2021 Date Made Active in Reports: 03/25/2021 Number of Days to Update: 72 Source: Monterey County Health Department Telephone: 831-796-1297 Last EDR Contact: 03/25/2021 Next Scheduled EDR Contact: 07/12/2021 Data Release Frequency: Varies

NAPA COUNTY:

LUST NAPA: Sites With Reported Contamination

A listing of leaking underground storage tank sites located in Napa county.

Date of Government Version: 01/09/2017 Date Data Arrived at EDR: 01/11/2017 Date Made Active in Reports: 03/02/2017 Number of Days to Update: 50 Source: Napa County Department of Environmental Management Telephone: 707-253-4269 Last EDR Contact: 02/22/2021 Next Scheduled EDR Contact: 06/06/2021 Data Release Frequency: No Update Planned

UST NAPA: Closed and Operating Underground Storage Tank Sites Underground storage tank sites located in Napa county.

Date of Government Version: 09/05/2019	Source: Napa County Department of Environmental Management
Date Data Arrived at EDR: 09/09/2019	Telephone: 707-253-4269
Date Made Active in Reports: 10/31/2019	Last EDR Contact: 02/22/2021
Number of Days to Update: 52	Next Scheduled EDR Contact: 06/06/2021
	Data Release Frequency: No Update Planned

NEVADA COUNTY:

CUPA NEVADA: CUPA Facility List CUPA facility list.

> Date of Government Version: 02/03/2021 Date Data Arrived at EDR: 02/04/2021 Date Made Active in Reports: 04/23/2021 Number of Days to Update: 78

Source: Community Development Agency Telephone: 530-265-1467 Last EDR Contact: 04/21/2021 Next Scheduled EDR Contact: 08/09/2021 Data Release Frequency: Varies

ORANGE COUNTY:

IND_SITE ORANGE: List of Industrial Site Cleanups Petroleum and non-petroleum spills.

> Date of Government Version: 02/01/2021 Date Data Arrived at EDR: 02/04/2021 Date Made Active in Reports: 04/23/2021 Number of Days to Update: 78

Source: Health Care Agency Telephone: 714-834-3446 Last EDR Contact: 02/01/2021 Next Scheduled EDR Contact: 05/17/2021 Data Release Frequency: Annually

LUST ORANGE: List of Underground Storage Tank Cleanups Orange County Underground Storage Tank Cleanups (LUST).

Date of Government Version: 09/01/2020 Date Data Arrived at EDR: 11/06/2020 Date Made Active in Reports: 01/26/2021 Number of Days to Update: 81 Source: Health Care Agency Telephone: 714-834-3446 Last EDR Contact: 02/05/2021 Next Scheduled EDR Contact: 05/17/2021 Data Release Frequency: Quarterly

UST ORANGE: List of Underground Storage Tank Facilities Orange County Underground Storage Tank Facilities (UST).

Date of Government Version: 02/01/2021 Date Data Arrived at EDR: 02/02/2021 Date Made Active in Reports: 04/20/2021 Number of Days to Update: 77 Source: Health Care Agency Telephone: 714-834-3446 Last EDR Contact: 02/02/2021 Next Scheduled EDR Contact: 05/17/2021 Data Release Frequency: Quarterly

PLACER COUNTY:

MS PLACER: Master List of Facilities

List includes aboveground tanks, underground tanks and cleanup sites.

Date of Government Version: 11/24/2020 Date Data Arrived at EDR: 11/24/2020 Date Made Active in Reports: 11/25/2020 Number of Days to Update: 1 Source: Placer County Health and Human Services Telephone: 530-745-2363 Last EDR Contact: 02/26/2021 Next Scheduled EDR Contact: 06/14/2021 Data Release Frequency: Semi-Annually

PLUMAS COUNTY:

CUPA PLUMAS: CUPA Facility List Plumas County CUPA Program facilities.

> Date of Government Version: 03/31/2019 Date Data Arrived at EDR: 04/23/2019 Date Made Active in Reports: 06/26/2019 Number of Days to Update: 64

Source: Plumas County Environmental Health Telephone: 530-283-6355 Last EDR Contact: 04/14/2021 Next Scheduled EDR Contact: 08/02/2021 Data Release Frequency: Varies

RIVERSIDE COUNTY:

LUST RIVERSIDE: Listing of Underground Tank Cleanup Sites Riverside County Underground Storage Tank Cleanup Sites (LUST).

Date of Government Version: 01/13/2021 Date Data Arrived at EDR: 01/14/2021 Date Made Active in Reports: 03/10/2021 Number of Days to Update: 55 Source: Department of Environmental Health Telephone: 951-358-5055 Last EDR Contact: 03/15/2021 Next Scheduled EDR Contact: 06/28/2021 Data Release Frequency: Quarterly

UST RIVERSIDE: Underground Storage Tank Tank List Underground storage tank sites located in Riverside county.

Date of Government Version: 01/13/2021 Date Data Arrived at EDR: 01/14/2021 Date Made Active in Reports: 03/10/2021 Number of Days to Update: 55 Source: Department of Environmental Health Telephone: 951-358-5055 Last EDR Contact: 03/15/2021 Next Scheduled EDR Contact: 06/28/2021 Data Release Frequency: Quarterly

SACRAMENTO COUNTY:

CS SACRAMENTO: Toxic Site Clean-Up List

List of sites where unauthorized releases of potentially hazardous materials have occurred.

Date of Government Version: 02/18/2020
Date Data Arrived at EDR: 03/31/2020
Date Made Active in Reports: 06/15/2020
Number of Days to Update: 76

Source: Sacramento County Environmental Management Telephone: 916-875-8406 Last EDR Contact: 03/31/2021 Next Scheduled EDR Contact: 07/12/2021 Data Release Frequency: Quarterly

ML SACRAMENTO: Master Hazardous Materials Facility List

Any business that has hazardous materials on site - hazardous material storage sites, underground storage tanks, waste generators.

Date of Government Version: 02/24/2020 Date Data Arrived at EDR: 03/31/2020 Date Made Active in Reports: 06/17/2020 Number of Days to Update: 78 Source: Sacramento County Environmental Management Telephone: 916-875-8406 Last EDR Contact: 04/01/2021 Next Scheduled EDR Contact: 07/12/2021 Data Release Frequency: Quarterly

SAN BENITO COUNTY:

CUPA SAN BENITO: CUPA Facility List Cupa facility list

> Date of Government Version: 10/28/2020 Date Data Arrived at EDR: 10/30/2020 Date Made Active in Reports: 01/15/2021 Number of Days to Update: 77

Source: San Benito County Environmental Health Telephone: N/A Last EDR Contact: 04/27/2021 Next Scheduled EDR Contact: 08/16/2021 Data Release Frequency: Varies

SAN BERNARDINO COUNTY:

PERMITS SAN BERNARDINO: Hazardous Material Permits

This listing includes underground storage tanks, medical waste handlers/generators, hazardous materials handlers, hazardous waste generators, and waste oil generators/handlers.

Date of Government Version: 11/16/2020Source: San Bernardino County Fire Department Hazardous Materials DivisionDate Data Arrived at EDR: 11/18/2020Telephone: 909-387-3041Date Made Active in Reports: 02/04/2021Last EDR Contact: 02/01/2021Number of Days to Update: 78Next Scheduled EDR Contact: 05/17/2021Data Release Frequency: Quarterly

SAN DIEGO COUNTY:

HMMD SAN DIEGO: Hazardous Materials Management Division Database

The database includes: HE58 - This report contains the business name, site address, business phone number, establishment 'H' permit number, type of permit, and the business status. HE17 - In addition to providing the same information provided in the HE58 listing, HE17 provides inspection dates, violations received by the establishment, hazardous waste generated, the quantity, method of storage, treatment/disposal of waste and the hauler, and information on underground storage tanks. Unauthorized Release List - Includes a summary of environmental contamination cases in San Diego County (underground tank cases, non-tank cases, groundwater contamination, and soil contamination are included.)

Date of Government Version: 11/30/2020 Date Data Arrived at EDR: 12/01/2020 Date Made Active in Reports: 02/16/2021 Number of Days to Update: 77 Source: Hazardous Materials Management Division Telephone: 619-338-2268 Last EDR Contact: 03/03/2021 Next Scheduled EDR Contact: 03/15/2021 Data Release Frequency: Quarterly

LF SAN DIEGO: Solid Waste Facilities San Diego County Solid Waste Facilities.

Date of Government Version: 10/01/2020 Date Data Arrived at EDR: 11/23/2020 Date Made Active in Reports: 02/08/2021 Number of Days to Update: 77

Source: Department of Health Services Telephone: 619-338-2209 Last EDR Contact: 04/27/2021 Next Scheduled EDR Contact: 08/02/2021 Data Release Frequency: Varies

SAN DIEGO CO LOP: Local Oversight Program Listing

A listing of all LOP release sites that are or were under the County of San Diego's jurisdiction. Included are closed or transferred cases, open cases, and cases that did not have a case type indicated. The cases without a case type are mostly complaints; however, some of them could be LOP cases.

Date of Government Version: 07/14/2020 Date Data Arrived at EDR: 07/16/2020 Date Made Active in Reports: 09/29/2020 Number of Days to Update: 75

Source: Department of Environmental Health Telephone: 858-505-6874 Last EDR Contact: 04/14/2021 Next Scheduled EDR Contact: 08/02/2021 Data Release Frequency: Varies

SAN DIEGO CO SAM: Environmental Case Listing

The listing contains all underground tank release cases and projects pertaining to properties contaminated with hazardous substances that are actively under review by the Site Assessment and Mitigation Program.

Date of Government Version: 03/23/2010	Source: San Diego County Department of Environmental Health
Date Data Arrived at EDR: 06/15/2010	Telephone: 619-338-2371
Date Made Active in Reports: 07/09/2010	Last EDR Contact: 02/26/2021
Number of Days to Update: 24	Next Scheduled EDR Contact: 06/14/2021
	Data Release Frequency: No Update Planned

SAN FRANCISCO COUNTY:

CUPA SAN FRANCISCO CO: CUPA Facility Listing Cupa facilities

Date of Government Version: 11/05/2020 Source: San Francisco County Department of Environmental Health Date Data Arrived at EDR: 11/06/2020 Telephone: 415-252-3896 Date Made Active in Reports: 01/27/2021 Last EDR Contact: 04/27/2021 Number of Days to Update: 82 Next Scheduled EDR Contact: 08/16/2021 Data Release Frequency: Varies

LUST SAN FRANCISCO: Local Oversite Facilities

A listing of leaking underground storage tank sites located in San Francisco county.

Date of Government Version: 09/19/2008	Source: Department Of Public Health San Francisco County
Date Data Arrived at EDR: 09/19/2008	Telephone: 415-252-3920
Date Made Active in Reports: 09/29/2008	Last EDR Contact: 04/27/2021
Number of Days to Update: 10	Next Scheduled EDR Contact: 08/16/2021
	Data Release Frequency: No Update Planned

Data Release Frequency: Quarterly

UST SAN FRANCISCO: Underground Storage Tank Information Underground storage tank sites located in San Francisco county.

Date of Government Version: 11/05/2020	Source: Department of Public Health
Date Data Arrived at EDR: 11/06/2020	Telephone: 415-252-3920
Date Made Active in Reports: 01/26/2021	Last EDR Contact: 04/27/2021
Number of Days to Update: 81	Next Scheduled EDR Contact: 08/16/2021

SAN JOAQUIN COUNTY:

UST SAN JOAQUIN: San Joaquin Co. UST

A listing of underground storage tank locations in San Joaquin county.

Date of Government Version: 06/22/2018 Date Data Arrived at EDR: 06/26/2018 Date Made Active in Reports: 07/11/2018 Number of Days to Update: 15 Source: Environmental Health Department Telephone: N/A Last EDR Contact: 03/12/2021 Next Scheduled EDR Contact: 06/28/2021 Data Release Frequency: Semi-Annually

SAN LUIS OBISPO COUNTY:

CUPA SAN LUIS OBISPO: CUPA Facility List Cupa Facility List.

> Date of Government Version: 11/12/2020 Date Data Arrived at EDR: 11/13/2020 Date Made Active in Reports: 02/01/2021 Number of Days to Update: 80

Source: San Luis Obispo County Public Health Department Telephone: 805-781-5596 Last EDR Contact: 02/16/2021 Next Scheduled EDR Contact: 05/31/2021 Data Release Frequency: Varies

SAN MATEO COUNTY:

BI SAN MATEO: Business Inventory

List includes Hazardous Materials Business Plan, hazardous waste generators, and underground storage tanks.

Date of Government Version: 02/20/2020 Date Data Arrived at EDR: 02/20/2020 Date Made Active in Reports: 04/24/2020 Number of Days to Update: 64 Source: San Mateo County Environmental Health Services Division Telephone: 650-363-1921 Last EDR Contact: 03/12/2021 Next Scheduled EDR Contact: 06/21/2021 Data Release Frequency: Annually

LUST SAN MATEO: Fuel Leak List

A listing of leaking underground storage tank sites located in San Mateo county.

Date of Government Version: 03/29/2019	Source: San Mateo County Environmental Health Services Division
Date Data Arrived at EDR: 03/29/2019	Telephone: 650-363-1921
Date Made Active in Reports: 05/29/2019	Last EDR Contact: 03/08/2021
Number of Days to Update: 61	Next Scheduled EDR Contact: 06/21/2021
	Data Release Frequency: Semi-Annually

SANTA BARBARA COUNTY:

CUPA SANTA BARBARA: CUPA Facility Listing

CUPA Program Listing from the Environmental Health Services division.

Date of Government Version: 09/08/2011	Source: Santa Barbara County Public Health Department
Date Data Arrived at EDR: 09/09/2011	Telephone: 805-686-8167
Date Made Active in Reports: 10/07/2011	Last EDR Contact: 02/16/2021
Number of Days to Update: 28	Next Scheduled EDR Contact: 05/31/2021
	Data Release Frequency: No Update Planned

SANTA CLARA COUNTY:

CUPA SANTA CLARA: Cupa Facility List Cupa facility list

Date of Government Version: 11/20/2020
Date Data Arrived at EDR: 11/23/2020
Date Made Active in Reports: 02/05/2021
Number of Days to Update: 74

Source: Department of Environmental Health Telephone: 408-918-1973 Last EDR Contact: 02/16/2021 Next Scheduled EDR Contact: 05/31/2021 Data Release Frequency: Varies

HIST LUST SANTA CLARA: HIST LUST - Fuel Leak Site Activity Report

A listing of open and closed leaking underground storage tanks. This listing is no longer updated by the county. Leaking underground storage tanks are now handled by the Department of Environmental Health.

Date of Government Version: 03/29/2005
Date Data Arrived at EDR: 03/30/2005
Date Made Active in Reports: 04/21/2005
Number of Days to Update: 22

Source: Santa Clara Valley Water District Telephone: 408-265-2600 Last EDR Contact: 03/23/2009 Next Scheduled EDR Contact: 06/22/2009 Data Release Frequency: No Update Planned

LUST SANTA CLARA: LOP Listing

A listing of leaking underground storage tanks located in Santa Clara county.

Date of Government Version: 03/03/2014
Date Data Arrived at EDR: 03/05/2014
Date Made Active in Reports: 03/18/2014
Number of Days to Update: 13

Source: Department of Environmental Health Telephone: 408-918-3417 Last EDR Contact: 02/22/2021 Next Scheduled EDR Contact: 06/06/2021 Data Release Frequency: No Update Planned

SAN JOSE HAZMAT: Hazardous Material Facilities

Hazardous material facilities, including underground storage tank sites.

Date of Government Version: 11/03/2020	Source: City of San Jose Fire Department
Date Data Arrived at EDR: 11/05/2020	Telephone: 408-535-7694
Date Made Active in Reports: 01/26/2021	Last EDR Contact: 04/27/2021
Number of Days to Update: 82	Next Scheduled EDR Contact: 08/16/2021
	Data Release Frequency: Annually

SANTA CRUZ COUNTY:

CUPA SANTA CRUZ: CUPA Facility List CUPA facility listing.

Date of Government Version: 01/21/2017 Date Data Arrived at EDR: 02/22/2017 Date Made Active in Reports: 05/23/2017 Number of Days to Update: 90 Source: Santa Cruz County Environmental Health Telephone: 831-464-2761 Last EDR Contact: 02/16/2021 Next Scheduled EDR Contact: 05/31/2021 Data Release Frequency: Varies

SHASTA COUNTY:

CUPA SHASTA: CUPA Facility List Cupa Facility List.

> Date of Government Version: 06/15/2017 Date Data Arrived at EDR: 06/19/2017 Date Made Active in Reports: 08/09/2017 Number of Days to Update: 51

Source: Shasta County Department of Resource Management Telephone: 530-225-5789 Last EDR Contact: 02/16/2021 Next Scheduled EDR Contact: 05/31/2021 Data Release Frequency: Varies

SOLANO COUNTY:

LUST SOLANO: Leaking Underground Storage Ta A listing of leaking underground storage tank	
Date of Government Version: 06/04/2019 Date Data Arrived at EDR: 06/06/2019 Date Made Active in Reports: 08/13/2019 Number of Days to Update: 68	Source: Solano County Department of Environmental Management Telephone: 707-784-6770 Last EDR Contact: 02/26/2021 Next Scheduled EDR Contact: 06/14/2021 Data Release Frequency: Quarterly
UST SOLANO: Underground Storage Tanks Underground storage tank sites located in So	lano county.
Date of Government Version: 12/03/2020 Date Data Arrived at EDR: 12/03/2020 Date Made Active in Reports: 02/18/2021 Number of Days to Update: 77	Source: Solano County Department of Environmental Management Telephone: 707-784-6770 Last EDR Contact: 03/12/2021 Next Scheduled EDR Contact: 06/14/2021 Data Release Frequency: Quarterly
SONOMA COUNTY:	
CUPA SONOMA: Cupa Facility List Cupa Facility list	
Date of Government Version: 12/15/2020 Date Data Arrived at EDR: 12/16/2020 Date Made Active in Reports: 12/23/2020 Number of Days to Update: 7	Source: County of Sonoma Fire & Emergency Services Department Telephone: 707-565-1174 Last EDR Contact: 03/19/2021 Next Scheduled EDR Contact: 07/05/2021 Data Release Frequency: Varies
LUST SONOMA: Leaking Underground Storage Ta A listing of leaking underground storage tank	
Date of Government Version: 01/05/2021 Date Data Arrived at EDR: 01/06/2021 Date Made Active in Reports: 03/18/2021 Number of Days to Update: 71	Source: Department of Health Services Telephone: 707-565-6565 Last EDR Contact: 03/19/2021 Next Scheduled EDR Contact: 07/05/2021 Data Release Frequency: Quarterly
STANISLAUS COUNTY:	
CUPA STANISLAUS: CUPA Facility List Cupa facility list	
Date of Government Version: 10/01/2020 Date Data Arrived at EDR: 10/06/2020 Date Made Active in Reports: 12/22/2020 Number of Days to Update: 77	Source: Stanislaus County Department of Ennvironmental Protection Telephone: 209-525-6751 Last EDR Contact: 04/21/2021 Next Scheduled EDR Contact: 07/26/2021 Data Release Frequency: Varies
SUTTER COUNTY:	
UST SUTTER: Underground Storage Tanks Underground storage tank sites located in Su	tter county.
Date of Government Version: 11/23/2020 Date Data Arrived at EDR: 11/24/2020 Date Made Active in Reports: 02/10/2021 Number of Days to Update: 78	Source: Sutter County Environmental Health Services Telephone: 530-822-7500 Last EDR Contact: 02/26/2021 Next Scheduled EDR Contact: 06/14/2021 Data Pelease Frequency: Semi-Appualty

Data Release Frequency: Semi-Annually

TEHAMA COUNTY:

CUPA TEHAMA: CUPA Facility List Cupa facilities

Date of Government Version: 01/13/2021 Date Data Arrived at EDR: 01/14/2021 Date Made Active in Reports: 04/06/2021 Number of Days to Update: 82

TRINITY COUNTY:

CUPA TRINITY: CUPA Facility List Cupa facility list

> Date of Government Version: 01/19/2021 Date Data Arrived at EDR: 01/20/2021 Date Made Active in Reports: 04/08/2021 Number of Days to Update: 78

Source: Tehama County Department of Environmental Health Telephone: 530-527-8020 Last EDR Contact: 04/27/2021 Next Scheduled EDR Contact: 08/16/2021 Data Release Frequency: Varies

Source: Department of Toxic Substances Control Telephone: 760-352-0381 Last EDR Contact: 04/14/2021 Next Scheduled EDR Contact: 08/02/2021 Data Release Frequency: Varies

TULARE COUNTY:

CUPA TULARE: CUPA Facility List Cupa program facilities

> Date of Government Version: 02/02/2021 Date Data Arrived at EDR: 02/04/2021 Date Made Active in Reports: 04/23/2021 Number of Days to Update: 78

Source: Tulare County Environmental Health Services Division Telephone: 559-624-7400 Last EDR Contact: 04/27/2021 Next Scheduled EDR Contact: 08/16/2021 Data Release Frequency: Varies

TUOLUMNE COUNTY:

CUPA TUOLUMNE: CUPA Facility List Cupa facility list

> Date of Government Version: 04/23/2018 Date Data Arrived at EDR: 04/25/2018 Date Made Active in Reports: 06/25/2018 Number of Days to Update: 61

Source: Divison of Environmental Health Telephone: 209-533-5633 Last EDR Contact: 04/14/2021 Next Scheduled EDR Contact: 08/02/2021 Data Release Frequency: Varies

VENTURA COUNTY:

BWT VENTURA: Business Plan, Hazardous Waste Producers, and Operating Underground Tanks The BWT list indicates by site address whether the Environmental Health Division has Business Plan (B), Waste Producer (W), and/or Underground Tank (T) information.

Date of Government Version: 12/28/2020 Date Data Arrived at EDR: 01/29/2021 Date Made Active in Reports: 04/22/2021 Number of Days to Update: 83 Source: Ventura County Environmental Health Division Telephone: 805-654-2813 Last EDR Contact: 04/19/2021 Next Scheduled EDR Contact: 08/02/2021 Data Release Frequency: Quarterly

LF VENTURA: Inventory of Illegal Abandoned and Inactive Sites Ventura County Inventory of Closed, Illegal Abandoned, and Inactive Sites.

Date of Government Version: 12/01/2011 Date Data Arrived at EDR: 12/01/2011 Date Made Active in Reports: 01/19/2012 Number of Days to Update: 49 Source: Environmental Health Division Telephone: 805-654-2813 Last EDR Contact: 03/25/2021 Next Scheduled EDR Contact: 07/12/2021 Data Release Frequency: No Update Planned

LUST VENTURA: Listing of Underground Tank Cleanup Sites

Ventura County Underground Storage Tank Cleanup Sites (LUST).

Date of Government Version: 05/29/2008	Source: Environmental Health Division
Date Data Arrived at EDR: 06/24/2008	Telephone: 805-654-2813
Date Made Active in Reports: 07/31/2008	Last EDR Contact: 02/08/2021
Number of Days to Update: 37	Next Scheduled EDR Contact: 05/24/2021
	Data Release Frequency: No Update Planned

MED WASTE VENTURA: Medical Waste Program List

To protect public health and safety and the environment from potential exposure to disease causing agents, the Environmental Health Division Medical Waste Program regulates the generation, handling, storage, treatment and disposal of medical waste throughout the County.

Date of Government Version: 03/29/2021	Source: Ventura County Resource Management Agency
Date Data Arrived at EDR: 04/21/2021	Telephone: 805-654-2813
Date Made Active in Reports: 04/23/2021	Last EDR Contact: 04/19/2021
Number of Days to Update: 2	Next Scheduled EDR Contact: 08/02/2021
	Data Release Frequency: Quarterly

UST VENTURA: Underground Tank Closed Sites List

Ventura County Operating Underground Storage Tank Sites (UST)/Underground Tank Closed Sites List.

Date of Government Version: 03/01/2021 Date Data Arrived at EDR: 03/09/2021 Date Made Active in Reports: 03/31/2021 Number of Days to Update: 22 Source: Environmental Health Division Telephone: 805-654-2813 Last EDR Contact: 03/09/2021 Next Scheduled EDR Contact: 06/21/2021 Data Release Frequency: Quarterly

YOLO COUNTY:

UST YOLO: Underground Storage Tank Comprehensive Facility Report Underground storage tank sites located in Yolo county.

Date of Government Version: 12/21/2020 Date Data Arrived at EDR: 12/23/2020 Date Made Active in Reports: 01/04/2021 Number of Days to Update: 12 Source: Yolo County Department of Health Telephone: 530-666-8646 Last EDR Contact: 03/26/2021 Next Scheduled EDR Contact: 07/12/2021 Data Release Frequency: Annually

YUBA COUNTY:

CUPA YUBA: CUPA Facility List CUPA facility listing for Yuba County.

> Date of Government Version: 01/26/2021 Date Data Arrived at EDR: 01/28/2021 Date Made Active in Reports: 02/03/2021 Number of Days to Update: 6

Source: Yuba County Environmental Health Department Telephone: 530-749-7523 Last EDR Contact: 04/24/2021 Next Scheduled EDR Contact: 08/09/2021 Data Release Frequency: Varies

OTHER DATABASE(S)

Depending on the geographic area covered by this report, the data provided in these specialty databases may or may not be complete. For example, the existence of wetlands information data in a specific report does not mean that all wetlands in the area covered by the report are included. Moreover, the absence of any reported wetlands information does not necessarily mean that wetlands do not exist in the area covered by the report.

CT MANIFEST: Hazardous Waste Manifest Data Facility and manifest data. Manifest is a document that lists and tracks hazardous waste from the generator through transporters to a tsd facility.	
Date of Government Version: 08/10/2020 Date Data Arrived at EDR: 10/20/2020 Date Made Active in Reports: 11/02/2020 Number of Days to Update: 13	Source: Department of Energy & Environmental Protection Telephone: 860-424-3375 Last EDR Contact: 02/12/2021 Next Scheduled EDR Contact: 05/24/2021 Data Release Frequency: No Update Planned
NJ MANIFEST: Manifest Information Hazardous waste manifest information.	
Date of Government Version: 12/31/2018 Date Data Arrived at EDR: 04/10/2019 Date Made Active in Reports: 05/16/2019 Number of Days to Update: 36	Source: Department of Environmental Protection Telephone: N/A Last EDR Contact: 04/09/2021 Next Scheduled EDR Contact: 07/19/2021 Data Release Frequency: Annually
NY MANIFEST: Facility and Manifest Data Manifest is a document that lists and tracks has facility.	zardous waste from the generator through transporters to a TSD
Date of Government Version: 01/01/2019 Date Data Arrived at EDR: 04/29/2020 Date Made Active in Reports: 07/10/2020 Number of Days to Update: 72	Source: Department of Environmental Conservation Telephone: 518-402-8651 Last EDR Contact: 01/29/2021 Next Scheduled EDR Contact: 05/10/2021 Data Release Frequency: Quarterly
PA MANIFEST: Manifest Information Hazardous waste manifest information.	
Date of Government Version: 06/30/2018 Date Data Arrived at EDR: 07/19/2019 Date Made Active in Reports: 09/10/2019 Number of Days to Update: 53	Source: Department of Environmental Protection Telephone: 717-783-8990 Last EDR Contact: 04/09/2021 Next Scheduled EDR Contact: 07/26/2021 Data Release Frequency: Annually
RI MANIFEST: Manifest information Hazardous waste manifest information	
Date of Government Version: 12/31/2019 Date Data Arrived at EDR: 02/11/2021 Date Made Active in Reports: 02/24/2021 Number of Days to Update: 13	Source: Department of Environmental Management Telephone: 401-222-2797 Last EDR Contact: 02/09/2021 Next Scheduled EDR Contact: 05/31/2021 Data Release Frequency: Annually
WI MANIFEST: Manifest Information Hazardous waste manifest information.	
Date of Government Version: 05/31/2018 Date Data Arrived at EDR: 06/19/2019 Date Made Active in Reports: 09/03/2019 Number of Days to Update: 76	Source: Department of Natural Resources Telephone: N/A Last EDR Contact: 03/08/2021 Next Scheduled EDR Contact: 06/21/2021 Data Release Frequency: Annually

Oil/Gas Pipelines

Source: Endeavor Business Media

Petroleum Bundle (Crude Oil, Refined Products, Petrochemicals, Gas Liquids (LPG/NGL), and Specialty Gases (Miscellaneous)) N = Natural Gas Bundle (Natural Gas, Gas Liquids (LPG/NGL), and Specialty Gases (Miscellaneous)). This map includes information copyrighted by Endeavor Business Media. This information is provided on a best effort basis and Endeavor Business Media does not guarantee its accuracy nor warrant its fitness for any particular purpose. Such information has been reprinted with the permission of Endeavor Business Media.

Electric Power Transmission Line Data

Source: Endeavor Business Media

This map includes information copyrighted by Endeavor Business Media. This information is provided on a best effort basis and Endeavor Business Media does not guarantee its accuracy nor warrant its fitness for any particular purpose. Such information has been reprinted with the permission of Endeavor Business Media.

Sensitive Receptors: There are individuals deemed sensitive receptors due to their fragile immune systems and special sensitivity to environmental discharges. These sensitive receptors typically include the elderly, the sick, and children. While the location of all sensitive receptors cannot be determined, EDR indicates those buildings and facilities - schools, daycares, hospitals, medical centers, and nursing homes - where individuals who are sensitive receptors are likely to be located.

AHA Hospitals:

Source: American Hospital Association, Inc.

Telephone: 312-280-5991

The database includes a listing of hospitals based on the American Hospital Association's annual survey of hospitals.

Medical Centers: Provider of Services Listing

Source: Centers for Medicare & Medicaid Services

Telephone: 410-786-3000

A listing of hospitals with Medicare provider number, produced by Centers of Medicare & Medicaid Services,

a federal agency within the U.S. Department of Health and Human Services.

Nursing Homes

Source: National Institutes of Health

Telephone: 301-594-6248

Information on Medicare and Medicaid certified nursing homes in the United States.

Public Schools

Source: National Center for Education Statistics

Telephone: 202-502-7300

The National Center for Education Statistics' primary database on elementary

and secondary public education in the United States. It is a comprehensive, annual, national statistical

database of all public elementary and secondary schools and school districts, which contains data that are comparable across all states.

Private Schools

Source: National Center for Education Statistics Telephone: 202-502-7300

The National Center for Education Statistics' primary database on private school locations in the United States.

Daycare Centers: Licensed Facilities Source: Department of Social Services

Telephone: 916-657-4041

Flood Zone Data: This data was obtained from the Federal Emergency Management Agency (FEMA). It depicts 100-year and 500-year flood zones as defined by FEMA. It includes the National Flood Hazard Layer (NFHL) which incorporates Flood Insurance Rate Map (FIRM) data and Q3 data from FEMA in areas not covered by NFHL.

Source: FEMA Telephone: 877-336-2627

Date of Government Version: 2003, 2015

NWI: National Wetlands Inventory. This data, available in select counties across the country, was obtained by EDR in 2002, 2005 and 2010 from the U.S. Fish and Wildlife Service.

State Wetlands Data: Wetland Inventory Source: Department of Fish and Wildlife Telephone: 916-445-0411

Current USGS 7.5 Minute Topographic Map Source: U.S. Geological Survey

STREET AND ADDRESS INFORMATION

© 2015 TomTom North America, Inc. All rights reserved. This material is proprietary and the subject of copyright protection and other intellectual property rights owned by or licensed to Tele Atlas North America, Inc. The use of this material is subject to the terms of a license agreement. You will be held liable for any unauthorized copying or disclosure of this material.

GEOCHECK ®- PHYSICAL SETTING SOURCE ADDENDUM

TARGET PROPERTY ADDRESS

RAW LAND PARCEL COTTONWOOD AVE & QUINCY ST MORENO VALLEY, CA 92555

TARGET PROPERTY COORDINATES

Latitude (North):	33.922803 - 33° 55' 22.09"
Longitude (West):	117.164269 - 117° 9' 51.37"
Universal Tranverse Mercator:	Zone 11
UTM X (Meters):	484816.1
UTM Y (Meters):	3753414.5
Elevation:	1652 ft. above sea level

USGS TOPOGRAPHIC MAP

Target Property Map:	5641326 SUNNYMEAD, CA
Version Date:	2012

EDR's GeoCheck Physical Setting Source Addendum is provided to assist the environmental professional in forming an opinion about the impact of potential contaminant migration.

Assessment of the impact of contaminant migration generally has two principle investigative components:

- 1. Groundwater flow direction, and
- 2. Groundwater flow velocity.

Groundwater flow direction may be impacted by surface topography, hydrology, hydrogeology, characteristics of the soil, and nearby wells. Groundwater flow velocity is generally impacted by the nature of the geologic strata.

GROUNDWATER FLOW DIRECTION INFORMATION

Groundwater flow direction for a particular site is best determined by a qualified environmental professional using site-specific well data. If such data is not reasonably ascertainable, it may be necessary to rely on other sources of information, such as surface topographic information, hydrologic information, hydrogeologic data collected on nearby properties, and regional groundwater flow information (from deep aquifers).

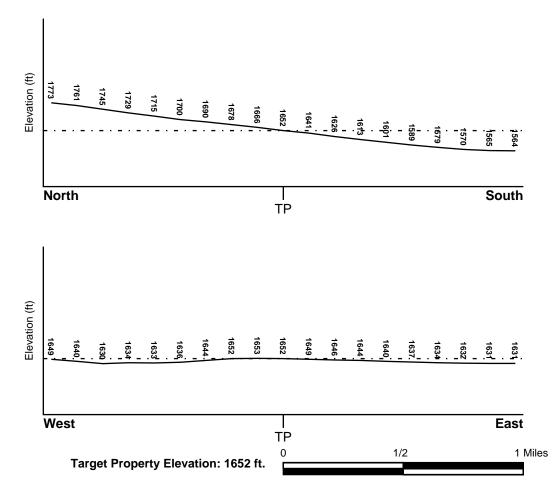
TOPOGRAPHIC INFORMATION

Surface topography may be indicative of the direction of surficial groundwater flow. This information can be used to assist the environmental professional in forming an opinion about the impact of nearby contaminated properties or, should contamination exist on the target property, what downgradient sites might be impacted.

TARGET PROPERTY TOPOGRAPHY

General Topographic Gradient: General South

SURROUNDING TOPOGRAPHY: ELEVATION PROFILES



Source: Topography has been determined from the USGS 7.5' Digital Elevation Model and should be evaluated on a relative (not an absolute) basis. Relative elevation information between sites of close proximity should be field verified.

HYDROLOGIC INFORMATION

Surface water can act as a hydrologic barrier to groundwater flow. Such hydrologic information can be used to assist the environmental professional in forming an opinion about the impact of nearby contaminated properties or, should contamination exist on the target property, what downgradient sites might be impacted.

Refer to the Physical Setting Source Map following this summary for hydrologic information (major waterways and bodies of water).

FEMA FLOOD ZONE

Flood Plain Panel at Target Property	FEMA Source Type
06065C0770G	FEMA FIRM Flood data
Additional Panels in search area:	FEMA Source Type
Not Reported	

NATIONAL WETLAND INVENTORY

	NWI Electronic
NWI Quad at Target Property	Data Coverage
NOT AVAILABLE	YES - refer to the Overview Map and Detail Map

HYDROGEOLOGIC INFORMATION

Hydrogeologic information obtained by installation of wells on a specific site can often be an indicator of groundwater flow direction in the immediate area. Such hydrogeologic information can be used to assist the environmental professional in forming an opinion about the impact of nearby contaminated properties or, should contamination exist on the target property, what downgradient sites might be impacted.

Site-Specific Hydrogeological Data*:		
Search Radius:	1.25 miles	
Status:	Not found	

AQUIFLOW®

Search Radius: 1.000 Mile.

EDR has developed the AQUIFLOW Information System to provide data on the general direction of groundwater flow at specific points. EDR has reviewed reports submitted by environmental professionals to regulatory authorities at select sites and has extracted the date of the report, groundwater flow direction as determined hydrogeologically, and the depth to water table.

MAP ID Not Reported LOCATION FROM TP GENERAL DIRECTION GROUNDWATER FLOW

GROUNDWATER FLOW VELOCITY INFORMATION

Groundwater flow velocity information for a particular site is best determined by a qualified environmental professional using site specific geologic and soil strata data. If such data are not reasonably ascertainable, it may be necessary to rely on other sources of information, including geologic age identification, rock stratigraphic unit and soil characteristics data collected on nearby properties and regional soil information. In general, contaminant plumes move more quickly through sandy-gravelly types of soils than silty-clayey types of soils.

GEOLOGIC INFORMATION IN GENERAL AREA OF TARGET PROPERTY

Geologic information can be used by the environmental professional in forming an opinion about the relative speed at which contaminant migration may be occurring.

ROCK STRATIGRAPHIC UNIT

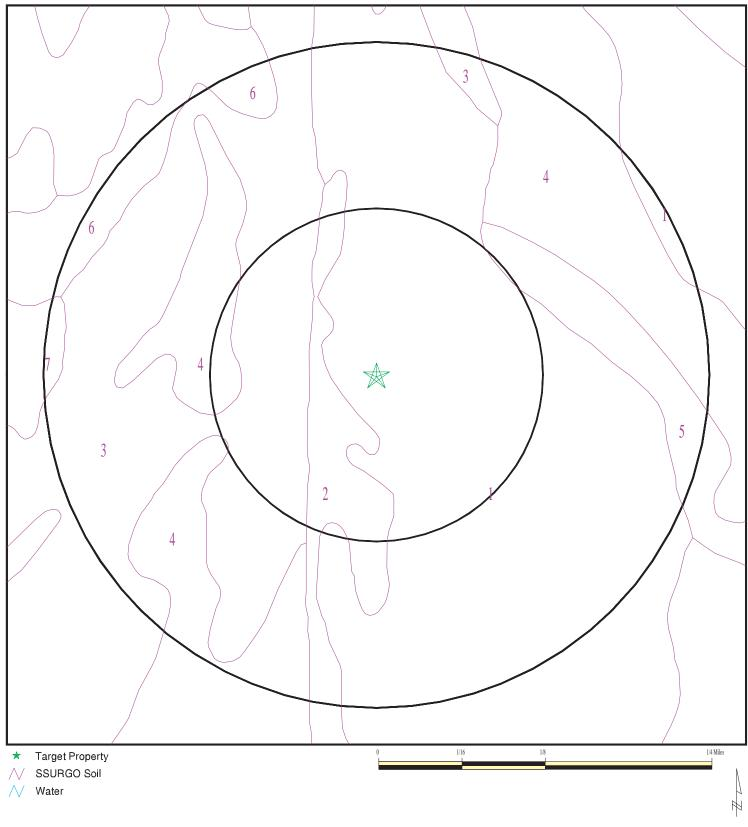
GEOLOGIC AGE IDENTIFICATION

Plutonic and Intrusive Rocks

Era:	Mesozoic	Category:
System:	Cretaceous	
Series:	Cretaceous granitic rocks	
Code:	Kg (decoded above as Era, System	& Series)

Geologic Age and Rock Stratigraphic Unit Source: P.G. Schruben, R.E. Arndt and W.J. Bawiec, Geology of the Conterminous U.S. at 1:2,500,000 Scale - a digital representation of the 1974 P.B. King and H.M. Beikman Map, USGS Digital Data Series DDS - 11 (1994).

SSURGO SOIL MAP - 6472033.2s



SITE NAME:	Raw Land Parcel
ADDRESS:	Cottonwood Ave & Quincy St
LAT/LONG:	Moreno Valley CA 92555 33.922803 / 117.164269

CLIENT: AES Due Diligence, Inc CONTACT: Sylvia Oesterwinter INQUIRY #: 6472033.2s DATE: April 29, 2021 3:24 pm					
Copyright © 2021 EDR, Inc. © 2015 TomTom Rel. 2015.					

DOMINANT SOIL COMPOSITION IN GENERAL AREA OF TARGET PROPERTY

The U.S. Department of Agriculture's (USDA) Soil Conservation Service (SCS) leads the National Cooperative Soil Survey (NCSS) and is responsible for collecting, storing, maintaining and distributing soil survey information for privately owned lands in the United States. A soil map in a soil survey is a representation of soil patterns in a landscape. The following information is based on Soil Conservation Service SSURGO data.

Soil Map ID: 1	
Soil Component Name:	SAN EMIGDIO
Soil Surface Texture:	loam
Hydrologic Group:	Class B - Moderate infiltration rates. Deep and moderately deep, moderately well and well drained soils with moderately coarse textures.
Soil Drainage Class:	Well drained
Hydric Status: Not hydric	
Corrosion Potential - Uncoated Steel:	Low
Depth to Bedrock Min:	> 0 inches
Depth to Watertable Min:	> 0 inches

	Βοι	indary		Classification		Saturated hydraulic	
Layer	Upper	Lower	Soil Texture Class	AASHTO Group	Unified Soil	conductivity micro m/sec	Soil Reaction (pH)
1	0 inches	7 inches	loam	Silt-Clay Materials (more than 35 pct. passing No. 200), Silty Soils.	FINE-GRAINED SOILS, Silts and Clays (liquid limit less than 50%), silt.	Max: 42 Min: 14	Max: 8.4 Min: 7.9
2	7 inches	40 inches	fine sandy loam	Silt-Clay Materials (more than 35 pct. passing No. 200), Silty Soils.	FINE-GRAINED SOILS, Silts and Clays (liquid limit less than 50%), silt.	Max: 42 Min: 14	Max: 8.4 Min: 7.9
3	40 inches	59 inches	stratified sandy loam to silt loam	Silt-Clay Materials (more than 35 pct. passing No. 200), Silty Soils.	FINE-GRAINED SOILS, Silts and Clays (liquid limit less than 50%), silt.	Max: 42 Min: 14	Max: 8.4 Min: 7.9

Soil Map ID: 2

ſ

Soil Component Name:	SAN EMIGDIO
Soil Surface Texture:	fine sandy loam
Hydrologic Group:	Class B - Moderate infiltration rates. Deep and moderately deep, moderately well and well drained soils with moderately coarse textures.
Soil Drainage Class:	Well drained
Hydric Status: Not hydric	
Corrosion Potential - Uncoated Steel:	Low
Depth to Bedrock Min:	> 0 inches
Depth to Watertable Min:	> 0 inches

	Soil Layer Information						
	Βοι	Indary		Classification		Saturated hydraulic	
Layer	Upper	Lower	Soil Texture Class	AASHTO Group	Unified Soil	conductivity micro m/sec	Soil Reaction (pH)
1	0 inches	7 inches	fine sandy loam	Silt-Clay Materials (more than 35 pct. passing No. 200), Silty Soils.	FINE-GRAINED SOILS, Silts and Clays (liquid limit less than 50%), silt.	Max: 42 Min: 14	Max: 8.4 Min: 7.9
2	7 inches	40 inches	fine sandy loam	Silt-Clay Materials (more than 35 pct. passing No. 200), Silty Soils.	FINE-GRAINED SOILS, Silts and Clays (liquid limit less than 50%), silt.	Max: 42 Min: 14	Max: 8.4 Min: 7.9
3	40 inches	59 inches	stratified sandy loam to silt loam	Silt-Clay Materials (more than 35 pct. passing No. 200), Silty Soils.	FINE-GRAINED SOILS, Silts and Clays (liquid limit less than 50%), silt.	Max: 42 Min: 14	Max: 8.4 Min: 7.9

Soil Map ID: 3	
Soil Component Name:	SAN EMIGDIO
Soil Surface Texture:	fine sandy loam
Hydrologic Group:	Class B - Moderate infiltration rates. Deep and moderately deep, moderately well and well drained soils with moderately coarse textures.
Soil Drainage Class:	Well drained

Hydric Status: Not hydric

Corrosion Potential - Uncoated Steel: Low

Depth to Bedrock Min: > 0 inches

Depth to Watertable Min: > 0 inches

	Soil Layer Information						
Boundary			Classification		Saturated hydraulic		
Layer	Upper	Lower	Soil Texture Class	AASHTO Group	Unified Soil	conductivity micro m/sec	Soil Reaction (pH)
1	0 inches	7 inches	fine sandy loam	Silt-Clay Materials (more than 35 pct. passing No. 200), Silty Soils.	FINE-GRAINED SOILS, Silts and Clays (liquid limit less than 50%), silt.	Max: 42 Min: 14	Max: 8.4 Min: 7.9
2	7 inches	40 inches	fine sandy loam	Silt-Clay Materials (more than 35 pct. passing No. 200), Silty Soils.	FINE-GRAINED SOILS, Silts and Clays (liquid limit less than 50%), silt.	Max: 42 Min: 14	Max: 8.4 Min: 7.9
3	40 inches	59 inches	stratified sandy loam to silt loam	Silt-Clay Materials (more than 35 pct. passing No. 200), Silty Soils.	FINE-GRAINED SOILS, Silts and Clays (liquid limit less than 50%), silt.	Max: 42 Min: 14	Max: 8.4 Min: 7.9

Soil Map ID: 4	
Soil Component Name:	SAN EMIGDIO
Soil Surface Texture:	loam
Hydrologic Group:	Class B - Moderate infiltration rates. Deep and moderately deep, moderately well and well drained soils with moderately coarse textures.
Soil Drainage Class:	Well drained
Hydric Status: Not hydric	
Corrosion Potential - Uncoated Steel:	Low
Depth to Bedrock Min:	> 0 inches
Depth to Watertable Min:	> 0 inches

	Soil Layer Information						
	Boundary			Classification		Saturated hydraulic	
Layer	Upper	Lower	Soil Texture Class	AASHTO Group	Unified Soil	conductivity micro m/sec	
1	0 inches	7 inches	loam	Silt-Clay Materials (more than 35 pct. passing No. 200), Silty Soils.	FINE-GRAINED SOILS, Silts and Clays (liquid limit less than 50%), silt.	Max: 42 Min: 14	Max: 8.4 Min: 7.9
2	7 inches	40 inches	fine sandy loam	Silt-Clay Materials (more than 35 pct. passing No. 200), Silty Soils.	FINE-GRAINED SOILS, Silts and Clays (liquid limit less than 50%), silt.	Max: 42 Min: 14	Max: 8.4 Min: 7.9
3	40 inches	59 inches	stratified sandy loam to silt loam	Silt-Clay Materials (more than 35 pct. passing No. 200), Silty Soils.	FINE-GRAINED SOILS, Silts and Clays (liquid limit less than 50%), silt.	Max: 42 Min: 14	Max: 8.4 Min: 7.9

Soil Map ID: 5	
Soil Component Name:	HANFORD
Soil Surface Texture:	coarse sandy loam
Hydrologic Group:	Class B - Moderate infiltration rates. Deep and moderately deep, moderately well and well drained soils with moderately coarse textures.
Soil Drainage Class:	Well drained
Hydric Status: Not hydric	
Corrosion Potential - Uncoated Steel:	Low
Depth to Bedrock Min:	> 0 inches
Depth to Watertable Min:	> 0 inches

Boundary			Classification		Saturated		
Layer			Soil Texture Class		Unified Soil	hydraulic conductivity micro m/sec	Soil Reactior (pH)
1	0 inches	7 inches	coarse sandy loam	Silt-Clay Materials (more than 35 pct. passing No. 200), Silty Soils.	COARSE-GRAINED SOILS, Sands, Sands with fines, Silty Sand.	Max: 141 Min: 42	Max: 7.8 Min: 5.6
2	7 inches	40 inches	fine sandy loam	Silt-Clay Materials (more than 35 pct. passing No. 200), Silty Soils.	COARSE-GRAINED SOILS, Sands, Sands with fines, Silty Sand.	Max: 141 Min: 42	Max: 7.8 Min: 5.6
3	40 inches	59 inches	stratified loamy sand to coarse sandy loam	Silt-Clay Materials (more than 35 pct. passing No. 200), Silty Soils.	COARSE-GRAINED SOILS, Sands, Sands with fines, Silty Sand.	Max: 141 Min: 42	Max: 7.8 Min: 5.6

Soil Map ID: 6	
Soil Component Name:	GREENFIELD
Soil Surface Texture:	sandy loam
Hydrologic Group:	Class B - Moderate infiltration rates. Deep and moderately deep, moderately well and well drained soils with moderately coarse textures.
Soil Drainage Class:	Well drained
Hydric Status: Not hydric	
Corrosion Potential - Uncoated Steel:	Low
Depth to Bedrock Min:	> 0 inches
Depth to Watertable Min:	> 0 inches

			Soil Laye	r Information			
	Bou	Indary		Classification		Saturated hydraulic	
Layer	Upper	Lower	Soil Texture Class	AASHTO Group	Unified Soil	conductivity micro m/sec	Soil Reaction (pH)
1	0 inches	25 inches	sandy loam	Granular materials (35 pct. or less passing No. 200), Silty, or Clayey Gravel and Sand.	COARSE-GRAINED SOILS, Sands, Sands with fines, Silty Sand.	Max: 42 Min: 14	Max: 8.4 Min: 6.6
2	25 inches	42 inches	fine sandy loam	Granular materials (35 pct. or less passing No. 200), Silty, or Clayey Gravel and Sand.	COARSE-GRAINED SOILS, Sands, Sands with fines, Silty Sand.	Max: 42 Min: 14	Max: 8.4 Min: 6.6
3	42 inches	59 inches	loam	Granular materials (35 pct. or less passing No. 200), Silty, or Clayey Gravel and Sand.	COARSE-GRAINED SOILS, Sands, Sands with fines, Silty Sand.	Max: 42 Min: 14	Max: 8.4 Min: 6.6
4	59 inches	72 inches	stratified loamy sand to sandy loam	Granular materials (35 pct. or less passing No. 200), Silty, or Clayey Gravel and Sand.	COARSE-GRAINED SOILS, Sands, Sands with fines, Silty Sand.	Max: 42 Min: 14	Max: 8.4 Min: 6.6

Soil Map ID: 7	
Soil Component Name:	РАСНАРРА
Soil Surface Texture:	fine sandy loam
Hydrologic Group:	Class B - Moderate infiltration rates. Deep and moderately deep, moderately well and well drained soils with moderately coarse textures.
Soil Drainage Class:	Well drained
Hydric Status: Not hydric	
Corrosion Potential - Uncoated Steel:	Low
Depth to Bedrock Min:	> 0 inches
Depth to Watertable Min:	> 0 inches

			Soil Laye	r Information			
	Βοι	indary		Classification		Saturated hydraulic	
Layer	Upper Lower Soil Texture Class		AASHTO Group	Unified Soil	conductivity micro m/sec	Soil Reactior (pH)	
1	0 inches	20 inches	fine sandy loam	Silt-Clay Materials (more than 35 pct. passing No. 200), Silty Soils.	COARSE-GRAINED SOILS, Sands, Sands with fines, Silty Sand.	Max: 14 Min: 4	Max: 8.4 Min: 6.6
2	20 inches	40 inches	loam	Silt-Clay Materials (more than 35 pct. passing No. 200), Silty Soils.	COARSE-GRAINED SOILS, Sands, Sands with fines, Silty Sand.	Max: 14 Min: 4	Max: 8.4 Min: 6.6
3	40 inches	62 inches	fine sandy loam	Silt-Clay Materials (more than 35 pct. passing No. 200), Silty Soils.	COARSE-GRAINED SOILS, Sands, Sands with fines, Silty Sand.	Max: 14 Min: 4	Max: 8.4 Min: 6.6

LOCAL / REGIONAL WATER AGENCY RECORDS

EDR Local/Regional Water Agency records provide water well information to assist the environmental professional in assessing sources that may impact ground water flow direction, and in forming an opinion about the impact of contaminant migration on nearby drinking water wells.

WELL SEARCH DISTANCE INFORMATION

DATABASE	SEARCH DISTANCE (miles)
Federal USGS	1.000
Federal FRDS PWS	Nearest PWS within 1 mile
State Database	1.000

FEDERAL USGS WELL INFORMATION

MAP ID	WELL ID	LOCATION FROM TP
A2	USGS40000139084	1/4 - 1/2 Mile NE
6	USGS40000139052	1/2 - 1 Mile West

FEDERAL FRDS PUBLIC WATER SUPPLY SYSTEM INFORMATION

		LOCATION
MAP ID	WELL ID	FROM TP

FEDERAL FRDS PUBLIC WATER SUPPLY SYSTEM INFORMATION

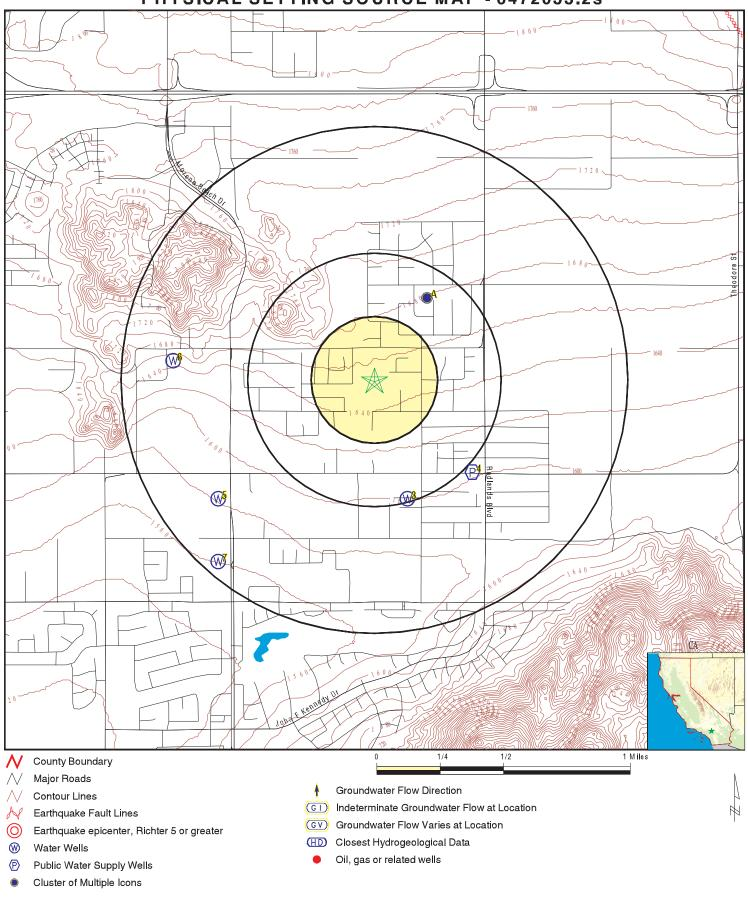
MAP ID	WELL ID	LOCATION FROM TP
4	CA3301921	1/2 - 1 Mile SE

Note: PWS System location is not always the same as well location.

STATE DATABASE WELL INFORMATION

MAP ID	WELL ID	LOCATION FROM TP
A1	CADWR8000006140	1/4 - 1/2 Mile NNE
3	CADWR0000025336	1/4 - 1/2 Mile SSE
5	CADWR0000007381	1/2 - 1 Mile SW
7	CADWR0000013428	1/2 - 1 Mile SW

PHYSICAL SETTING SOURCE MAP - 6472033.2s



	ADDRESS:	Cottonwood Ave & Quincy St Moreno Valley CA 92555	CONTACT: INQUIRY #:	AES Due Diligence, Inc Sylvia Oesterwinter 6472033.2s April 29, 2021 3:24 pm
Ĩ			Convri	nht © 2021 EDB, Inc. © 2015 TomTom Bel, 2015

GEOCHECK®- PHYSICAL SETTING SOURCE MAP FINDINGS

Distance Elevation			Database	EDR ID Number
A1				
NNE 1/4 - 1/2 Mile Higher			CA WELLS	CADWR8000006140
State Well #:	10N03W26K001S	Station ID:	3340	
Well Name: Well Type:	Not Reported Unknown	Well Use: Well Depth:	Unkn 0	own
Basin Name:	San Jacinto	Well Completion Rpt #:	-	Reported
A2 NE 1/4 - 1/2 Mile Higher			FED USGS	USGS40000139084
Organization ID:	USGS-CA			
Organization Name: Monitor Location:	USGS California Water Science Ce 010N003W26K001S	nter Type:	Well	
Description:	COMPUTER GENERATED LAT/LC		wen	
HUC:	Not Reported	Drainage Area:		Reported
Drainage Area Units:	Not Reported	Contrib Drainage Area: Aquifer:		Reported ornia Coastal Basin aquifers
Contrib Drainage Area Unts: Formation Type:	Not Reported Not Reported	Aquifer Type:		Reported
Construction Date:	1944	Well Depth:	185	
Well Depth Units: Well Hole Depth Units:	ft Not Reported	Well Hole Depth:	Not R	Reported
Ground water levels,Number o Feet below surface: Note:	f Measurements: 1 104.20 The site was being pumped.	Level reading date: Feet to sea level:		-02-06 Reported
Feet below surface:	104.20	-		
Feet below surface: Note: 3 SSE 1/4 - 1/2 Mile	104.20 The site was being pumped. 03S03W14B001S	-	Not R	Reported
Feet below surface: Note: 3 SSE 1/4 - 1/2 Mile Lower Well ID:	104.20 The site was being pumped. 03S03W14B001S Department of Water Resources 03S03W14B001S	Feet to sea level: Well Type: GAMA PFAS Testing: ds.ca.gov/gama/gamamap/	Not R CA WELLS UNK Not R public/GamaDa	Reported
Feet below surface: Note: 3 SSE 1/4 - 1/2 Mile Lower Well ID: Source: Other Name: Groundwater Quality Data: GeoTracker Data: 4 SE 1/2 - 1 Mile	104.20 The site was being pumped. 03S03W14B001S Department of Water Resources 03S03W14B001S https://gamagroundwater.waterboard date=&global_id=&assigned_name	Feet to sea level: Well Type: GAMA PFAS Testing: ds.ca.gov/gama/gamamap/	Not R CA WELLS UNK Not R public/GamaDat hum=	CADWR0000025336
Feet below surface: Note: 3 SSE 1/4 - 1/2 Mile Lower Well ID: Source: Other Name: Groundwater Quality Data: GeoTracker Data: 4 SE 1/2 - 1 Mile Lower PWS ID: Address:	104.20 The site was being pumped. 03S03W14B001S Department of Water Resources 03S03W14B001S https://gamagroundwater.waterboal date=&global_id=&assigned_namer Not Reported CA3301921 Not Reported	Feet to sea level: Well Type: GAMA PFAS Testing: rds.ca.gov/gama/gamamap/ =03S03W14B001S&store_r	Not R CA WELLS UNK Not R public/GamaDa hum= FRDS PWS SCO Not R	CADWR0000025336 CADWR0000025336 Reported taDisplay.asp?dataset=DWR&samp CA3301921
Feet below surface: Note: 3 SSE 1/4 - 1/2 Mile Lower Well ID: Source: Other Name: Groundwater Quality Data: GeoTracker Data: 4 SE 1/2 - 1 Mile Lower PWS ID:	104.20 The site was being pumped. 03S03W14B001S Department of Water Resources 03S03W14B001S https://gamagroundwater.waterboal date=&global_id=&assigned_name Not Reported	Feet to sea level: Well Type: GAMA PFAS Testing: ds.ca.gov/gama/gamamap/ =03S03W14B001S&store_r	Not R CA WELLS UNK Not R public/GamaDat ium= FRDS PWS SCOT Not R CA	CADWR0000025336 CADWR0000025336 Reported taDisplay.asp?dataset=DWR&samp CA3301921 TT BROS DAIRY

GEOCHECK®- PHYSICAL SETTING SOURCE MAP FINDINGS

PWS ID:	CA3301921	PWS type:	Syster	n Owner/Personsible Party
-		PWS address:		n Owner/Responsible Party
PWS name:	SCOTT BROS DAIRY			eponed
PWS city:	MORENO	PWS state:	CA	
PWS zip:	92360	PWS ID:	CA330)1921
Activity status:	Active	Date system activated:	7706	
Date system deactivated:	Not Reported	Retail population:	00000	025
System name:	SCOTT BROS DAIRY	System address:	SCOT	T BROS DAIRY
System address:	ST RTE BOX 12	System city:	MORE	NO
System state:	CA	System zip:	92360	
Population served:	Under 101 Persons	Treatment:	Untrea	ated
Latitude:	335503	Longitude:	11709	24
5 SW 1/2 - 1 Mile Lower			CA WELLS	CADWR0000007381
Well ID:	03S03W15A001S	Well Type:	UNK	
Source:	Department of Water Resources			
Other Name:	03S03W15A001S	GAMA PFAS Testing:	Not Re	eported
Groundwater Quality Data:	https://gamagroundwater.waterboard	8		•
,	date=&global_id=&assigned_name=			
GeoTracker Data:	Not Reported			
6 West			FED USGS	USGS40000139052
1/2 - 1 Mile Lower				
Organization ID:	USGS-CA			
Organization Name:	USGS California Water Science Cer	ster		
Monitor Location:	010N003W27Q002S		Well	
	COMPUTER GENERATED LAT/LO	Type:	Weil	
Description:			Net D	
HUC:	Not Reported	Drainage Area:		eported
Drainage Area Units:	Not Reported	Contrib Drainage Area:		eported
Contrib Drainage Area Unts:	Not Reported	Aquifer:		nia Coastal Basin aquifers
Formation Type:	Not Reported	Aquifer Type:		eported
Construction Date:	Not Reported	Well Depth:		eported
Well Depth Units:	Not Reported	Well Hole Depth:	Not Re	eported
Well Hole Depth Units:	Not Reported			
7 SW			CA WELLS	CADWR0000013428
1/2 - 1 Mile Lower			-	
Well ID:	03S03W15H001S	Well Type:	UNK	
Source:	Department of Water Resources			
Other Name:	03S03W15H001S	GAMA PFAS Testing:	Not Re	eported
Groundwater Quality Data:	https://gomogroupduyator.ugtorhoor	do oo gov/gomo/gomomon/	/public/GamaData	Display.asp?dataset=DWR&samp_
	date=&global_id=&assigned_name=			
GeoTracker Data:				

GEOCHECK®- PHYSICAL SETTING SOURCE MAP FINDINGS RADON

AREA RADON INFORMATION

State Database: CA Radon

Radon Test Results

Zipcode	Num Tests	> 4 pCi/L
92555	4	0

Federal EPA Radon Zone for RIVERSIDE County: 2

```
Note: Zone 1 indoor average level > 4 pCi/L.
: Zone 2 indoor average level >= 2 pCi/L and <= 4 pCi/L.
: Zone 3 indoor average level < 2 pCi/L.
```

Federal Area Radon Information for RIVERSIDE COUNTY, CA

Number of sites tested: 12

Area	Average Activity	% <4 pCi/L	% 4-20 pCi/L	% >20 pCi/L
Living Area - 1st Floor	0.117 pCi/L	100%	0%	0%
Living Area - 2nd Floor	0.450 pCi/L	100%	0%	0%
Basement	1.700 pCi/L	100%	0%	0%

TOPOGRAPHIC INFORMATION

USGS 7.5' Digital Elevation Model (DEM)

Source: United States Geologic Survey

EDR acquired the USGS 7.5' Digital Elevation Model in 2002 and updated it in 2006. The 7.5 minute DEM corresponds to the USGS 1:24,000- and 1:25,000-scale topographic quadrangle maps. The DEM provides elevation data with consistent elevation units and projection.

Current USGS 7.5 Minute Topographic Map Source: U.S. Geological Survey

HYDROLOGIC INFORMATION

Flood Zone Data: This data was obtained from the Federal Emergency Management Agency (FEMA). It depicts 100-year and 500-year flood zones as defined by FEMA. It includes the National Flood Hazard Layer (NFHL) which incorporates Flood Insurance Rate Map (FIRM) data and Q3 data from FEMA in areas not covered by NFHL.

Source: FEMA Telephone: 877-336-2627 Date of Government Version: 2003, 2015

NWI: National Wetlands Inventory. This data, available in select counties across the country, was obtained by EDR in 2002, 2005 and 2010 from the U.S. Fish and Wildlife Service.

State Wetlands Data: Wetland Inventory

Source: Department of Fish and Wildlife Telephone: 916-445-0411

HYDROGEOLOGIC INFORMATION

AQUIFLOW^R Information System

Source: EDR proprietary database of groundwater flow information

EDR has developed the AQUIFLOW Information System (AIS) to provide data on the general direction of groundwater flow at specific points. EDR has reviewed reports submitted to regulatory authorities at select sites and has extracted the date of the report, hydrogeologically determined groundwater flow direction and depth to water table information.

GEOLOGIC INFORMATION

Geologic Age and Rock Stratigraphic Unit

Source: P.G. Schruben, R.E. Arndt and W.J. Bawiec, Geology of the Conterminous U.S. at 1:2,500,000 Scale - A digital representation of the 1974 P.B. King and H.M. Beikman Map, USGS Digital Data Series DDS - 11 (1994).

STATSGO: State Soil Geographic Database

Source: Department of Agriculture, Natural Resources Conservation Service (NRCS) The U.S. Department of Agriculture's (USDA) Natural Resources Conservation Service (NRCS) leads the national Conservation Soil Survey (NCSS) and is responsible for collecting, storing, maintaining and distributing soil survey information for privately owned lands in the United States. A soil map in a soil survey is a representation of soil patterns in a landscape. Soil maps for STATSGO are compiled by generalizing more detailed (SSURGO) soil survey maps.

SSURGO: Soil Survey Geographic Database

Source: Department of Agriculture, Natural Resources Conservation Service (NRCS) Telephone: 800-672-5559

SSURGO is the most detailed level of mapping done by the Natural Resources Conservation Service, mapping scales generally range from 1:12,000 to 1:63,360. Field mapping methods using national standards are used to construct the soil maps in the Soil Survey Geographic (SSURGO) database. SSURGO digitizing duplicates the original soil survey maps. This level of mapping is designed for use by landowners, townships and county natural resource planning and management.

LOCAL / REGIONAL WATER AGENCY RECORDS

FEDERAL WATER WELLS

PWS: Public Water Systems

Source: EPA/Office of Drinking Water

Telephone: 202-564-3750

Public Water System data from the Federal Reporting Data System. A PWS is any water system which provides water to at least 25 people for at least 60 days annually. PWSs provide water from wells, rivers and other sources.

PWS ENF: Public Water Systems Violation and Enforcement Data

Source: EPA/Office of Drinking Water

Telephone: 202-564-3750

Violation and Enforcement data for Public Water Systems from the Safe Drinking Water Information System (SDWIS) after August 1995. Prior to August 1995, the data came from the Federal Reporting Data System (FRDS).

USGS Water Wells: USGS National Water Inventory System (NWIS)

This database contains descriptive information on sites where the USGS collects or has collected data on surface water and/or groundwater. The groundwater data includes information on wells, springs, and other sources of groundwater.

OTHER STATE DATABASE INFORMATION

Groundwater Ambient Monitoring & Assessment Program

State Water Resources Control Board

Telephone: 916-341-5577

The GAMA Program is Californias comprehensive groundwater quality monitoring program. GAMA collects data by testing the untreated, raw water in different types of wells for naturally-occurring and man-made chemicals. The GAMA data includes Domestic, Monitoring and Municipal well types from the following sources, Department of Water Resources, Department of Heath Services, EDF, Agricultural Lands, Lawrence Livermore National Laboratory, Department of Pesticide Regulation, United States Geological Survey, Groundwater Ambient Monitoring and Assessment Program and Local Groundwater Projects.

Water Well Database Source: Department of Water Resources Telephone: 916-651-9648

California Drinking Water Quality Database

Source: Department of Public Health

Telephone: 916-324-2319

The database includes all drinking water compliance and special studies monitoring for the state of California since 1984. It consists of over 3,200,000 individual analyses along with well and water system information.

California Oil and Gas Well Locations

Source: Dept of Conservation, Geologic Energy Management Division Telephone: 916-323-1779 Oil and Gas well locations in the state.

California Earthquake Fault Lines

Source: California Division of Mines and Geology

The fault lines displayed on EDR's Topographic map are digitized quaternary fault lines prepared in 1975 by the United State Geological Survey. Additional information (also from 1975) regarding activity at specific fault lines comes from California's Preliminary Fault Activity Map prepared by the California Division of Mines and Geology.

RADON

State Database: CA Radon Source: Department of Public Health Telephone: 916-210-8558 Radon Database for California

PHYSICAL SETTING SOURCE RECORDS SEARCHED

Area Radon Information Source: USGS Telephone: 703-356-4020 The National Radon Database has been developed by the U.S. Environmental Protection Agency (USEPA) and is a compilation of the EPA/State Residential Radon Survey and the National Residential Radon Survey. The study covers the years 1986 - 1992. Where necessary data has been supplemented by information collected at private sources such as universities and research institutions.

EPA Radon Zones Source: EPA Telephone: 703-356-4020 Sections 307 & 309 of IRAA directed EPA to list and identify areas of U.S. with the potential for elevated indoor radon levels.

OTHER

Airport Landing Facilities: Private and public use landing facilities Source: Federal Aviation Administration, 800-457-6656

Epicenters: World earthquake epicenters, Richter 5 or greater Source: Department of Commerce, National Oceanic and Atmospheric Administration

California Earthquake Fault Lines: The fault lines displayed on EDR's Topographic map are digitized quaternary fault lines, prepared in 1975 by the United State Geological Survey. Additional information (also from 1975) regarding activity at specific fault lines comes from California's Preliminary Fault Activity Map prepared by the California Division of Mines and Geology.

STREET AND ADDRESS INFORMATION

© 2015 TomTom North America, Inc. All rights reserved. This material is proprietary and the subject of copyright protection and other intellectual property rights owned by or licensed to Tele Atlas North America, Inc. The use of this material is subject to the terms of a license agreement. You will be held liable for any unauthorized copying or disclosure of this material.

Raw Land Parcel Cottonwood Ave & Quincy St Moreno Valley, CA 92555

Inquiry Number: 6472033.3 April 29, 2021

Certified Sanborn® Map Report



6 Armstrong Road, 4th floor Shelton, CT 06484 Toll Free: 800.352.0050 www.edrnet.com

Certified Sanborn® Map Report

Site Name:

Raw Land Parcel Cottonwood Ave & Quincy St Moreno Valley, CA 92555 EDR Inquiry # 6472033.3

AES Due Diligence, Inc 4542 Ruffner Street, Suite 330 San Diego, CA 92111 Contact: Sylvia Oesterwinter

Client Name:



04/29/21

The Sanborn Library has been searched by EDR and maps covering the target property location as provided by AES Due Diligence, Inc were identified for the years listed below. The Sanborn Library is the largest, most complete collection of fire insurance maps. The collection includes maps from Sanborn, Bromley, Perris & Browne, Hopkins, Barlow, and others. Only Environmental Data Resources Inc. (EDR) is authorized to grant rights for commercial reproduction of maps by the Sanborn Library LLC, the copyright holder for the collection. Results can be authenticated by visiting www.edrnet.com/sanborn.

The Sanborn Library is continually enhanced with newly identified map archives. This report accesses all maps in the collection as of the day this report was generated.

Certified Sanborn Results: Certification # 37D4-4AA9-AB3A PO# NA 21004025 Project

UNMAPPED PROPERTY

This report certifies that the complete holdings of the Sanborn Library, LLC collection have been searched based on client supplied target property information, and fire insurance maps covering the target property were not found.



Sanborn® Library search results Certification #: 37D4-4AA9-AB3A

The Sanborn Library includes more than 1.2 million fire insurance maps from Sanborn, Bromley, Perris & Browne, Hopkins, Barlow and others which track historical property usage in approximately 12,000 American cities and towns. Collections searched:

	Library	of Congress	
--	---------	-------------	--

University Publications of America

EDR Private Collection

The Sanborn Library LLC Since 1866™

Limited Permission To Make Copies

AES Due Diligence, Inc (the client) is permitted to make up to FIVE photocopies of this Sanborn Map transmittal and each fire insurance map accompanying this report solely for the limited use of its customer. No one other than the client is authorized to make copies. Upon request made directly to an EDR Account Executive, the client may be permitted to make a limited number of additional photocopies. This permission is conditioned upon compliance by the client, its customer and their agents with EDR's copyright policy; a copy of which is available upon request.

Disclaimer - Copyright and Trademark Notice

This Report contains certain information obtained from a variety of public and other sources reasonably available to Environmental Data Resources, Inc. It cannot be concluded from this Report that coverage information for the target and surrounding properties does not exist from other sources. NO WARRANTY EXPRESSED OR IMPLIED, IS MADE WHATSOEVER IN CONNECTION WITH THIS REPORT. ENVIRONMENTAL DATA RESOURCES, INC. SPECIFICALLY DISCLAIMS THE MAKING OF ANY SUCH WARRANTIES, INCLUDING WITHOUT LIMITATION, MERCHANTABILITY OR FITNESS FOR A PARTICULAR USE OR PURPOSE. ALL RISK IS ASSUMED BY THE USER. IN NO EVENT SHALL ENVIRONMENTAL DATA RESOURCES, INC. BE LIABLE TO ANYONE, WHETHER ARISING OUT OF ERRORS OR OMISSIONS, NEGLIGENCE, ACCIDENT OR ANY OTHER CAUSE, FOR ANY LOSS OF DAMAGE, INCLUDING, WITHOUT LIMITATION, SPECIAL, INCIDENTAL, CONSEQUENTIAL, OR EXEMPLARY DAMAGES. ANY LIABILITY ON THE PART OF ENVIRONMENTAL DATA RESOURCES, INC. IS STRICTLY LIMITED TO A REFUND OF THE AMOUNT PAID FOR THIS REPORT. Purchaser accepts this Report "AS IS". Any analyses, estimates, ratings, environmental risk levels or risk codes provided in this Report are provided for illustrative purposes only, and are not intended to provide, nor should they be interpreted as providing any facts regarding, or prediction or forecast of, any environmental risk for any property. Only a Phase I Environmental Site Assessment performed by an environmental professional can provide information regarding the environmental risk for any property. Additionally, the information provided in this Report is not to be construed as legal advice.

Copyright 2021 by Environmental Data Resources, Inc. All rights reserved. Reproduction in any media or format, in whole or in part, of any report or map of Environmental Data Resources, Inc., or its affiliates, is prohibited without prior written permission.

EDR and its logos (including Sanborn and Sanborn Map) are trademarks of Environmental Data Resources, Inc. or its affiliates. All other trademarks used herein are the property of their respective owners.

Slauson Industrial

3100-3188 E Slauson & 6152-6190 Boyle Ave. Los Angeles, CA 90058

Inquiry Number: 6471371.5 April 29, 2021

The EDR-City Directory Abstract



6 Armstrong Road Shelton, CT 06484 800.352.0050 www.edrnet.com

TABLE OF CONTENTS

SECTION

Executive Summary

Findings

City Directory Images

Thank you for your business. Please contact EDR at 1-800-352-0050 with any questions or comments.

Disclaimer - Copyright and Trademark Notice

This Report contains certain information obtained from a variety of public and other sources reasonably available to Environmental Data Resources, Inc. It cannot be concluded from this Report that coverage information for the target and surrounding properties does not exist from other sources. NO WARRANTY EXPRESSED OR IMPLIED, IS MADE WHATSOEVER IN CONNECTION WITH THIS REPORT. ENVIRONMENTAL DATA RESOURCES, INC. SPECIFICALLY DISCLAIMS THE MAKING OF ANY SUCH WARRANTIES, INCLUDING WITHOUT LIMITATION, MERCHANTABILITY OR FITNESS FOR A PARTICULAR USE OR PURPOSE. ALL RISK IS ASSUMED BY THE USER. IN NO EVENT SHALL ENVIRONMENTAL DATA RESOURCES, INC. BE LIABLE TO ANYONE, WHETHER ARISING OUT OF ERRORS OR OMISSIONS, NEGLIGENCE, ACCIDENT OR ANY OTHER CAUSE, FOR ANY LOSS OR DAMAGE, INCLUDING. WITHOUT LIMITATION, SPECIAL, INCIDENTAL, CONSEQUENTIAL, OR EXEMPLARY DAMAGES. ANY LIABILITY ON THE PART OF ENVIRONMENTAL DATA RESOURCES, INC. IS STRICTLY LIMITED TO A REFUND OF THE AMOUNT PAID FOR THIS REPORT. Purchaser accepts this Report "AS IS". Any analyses, estimates, ratings, environmental risk levels or risk codes provided in this Report are provided for illustrative purposes only, and are not intended to provide, nor should they be interpreted as providing any facts regarding, or prediction orforecast of, any environmental risk for any property. Only a Phase I Environmental Site Assessment performed by an environmental professional can provide information regarding the environmental risk for any property. Additionally, the information provided in this Report is not to be construed as legal advice.

Copyright 2020 by Environmental Data Resources, Inc. All rights reserved. Reproduction in any media or format, in whole or in part, of any report or map of Environmental Data Resources, Inc. or its affiliates is prohibited without prior written permission.

EDR and its logos (including Sanborn and Sanborn Map) are trademarks of Environmental Data Resources, Inc. or its affiliates. All other trademarks used herein are the property of their respective owners.

DESCRIPTION

Environmental Data Resources, Inc.'s (EDR) City Directory Abstract is a screening tool designed to assist environmental professionals in evaluating potential liability on a target property resulting from past activities. EDR's City Directory Abstract includes a search and abstract of available city directory data. For each address, the directory lists the name of the corresponding occupant at five year intervals.

Business directories including city, cross reference and telephone directories were reviewed, if available, at approximately five year intervals for the years spanning 1920 through 2014. This report compiles information gathered in this review by geocoding the latitude and longitude of properties identified and gathering information about properties within 660 feet of the target property.

A summary of the information obtained is provided in the text of this report.

RECORD SOURCES

EDR's Digital Archive combines historical directory listings from sources such as Cole Information and Dun & Bradstreet. These standard sources of property information complement and enhance each other to provide a more comprehensive report.

EDR is licensed to reproduce certain City Directory works by the copyright holders of those works. The purchaser of this EDR City Directory Report may include it in report(s) delivered to a customer. Reproduction of City Directories without permission of the publisher or licensed vendor may be a violation of copyright.



RESEARCH SUMMARY

The following research sources were consulted in the preparation of this report. An "X" indicates where information was identified in the source and provided in this report.

<u>Year</u>	<u>Source</u>	<u>TP</u>	<u>Adjoining</u>	<u>Text Abstract</u>	Source Image
2014	Cole Information Services	х	Х	Х	-
2009	Cole Information Services	-	х	Х	-
	Cole Information Services	Х	х	Х	-
2006	Haines Company, Inc	-	х	Х	-
	Haines Company, Inc	Х	х	Х	-
2004	Cole Information Services	-	х	Х	-
	Cole Information Services	Х	х	Х	-
	Haines Company	-	-	-	-
	Haines Company	Х	-	Х	-
2003	Haines & Company	-	-	-	-
2001	Haines & Company, Inc.	-	-	-	-
2000	Haines & Company	-	Х	Х	-

<u>Year</u>	<u>Source</u>	<u>TP</u>	<u>Adjoining</u>	<u>Text Abstract</u>	Source Image
2000	Haines & Company	х	Х	х	-
1999	Cole Information Services	-	Х	Х	-
	Cole Information Services	Х	х	Х	-
	Haines Company	-	-	-	-
	Haines Company	Х	-	Х	-
1996	GTE	-	-	-	-
1995	Pacific Bell	-	-	-	-
1994	Cole Information Services	-	х	Х	-
	Cole Information Services	Х	х	Х	-
1992	PACIFIC BELL WHITE PAGES	-	-	-	-
1991	Pacific Bell	-	-	-	-
990	Pacific Bell	-	х	Х	-
	Pacific Bell	Х	х	Х	-
986	Pacific Bell	-	Х	Х	-
985	Pacific Bell	-	-	-	-
1981	Pacific Telephone	-	х	Х	-
1980	Pacific Telephone Co	-	-	-	-
976	Pacific Telephone	-	х	Х	-
975	Pacific Telephone	-	-	-	-
972	R. L. Polk & Co.	-	-	-	-
1971	Pacific Telephone	-	х	Х	-
970	Pacific Telephone	-	х	Х	-
1969	Pacific Telephone	-	-	-	-
1967	Pacific Telephone	-	х	Х	-
966	Pacific Telephone	-	-	-	-
965	Pacific Telephone	-	х	х	-
964	Pacific Telephone	-	х	х	-
963	Pacific Telephone	-	-	-	-
962	Pacific Telephone	-	х	х	_
961	R. L. Polk & Co.	-	-	-	_
960	Pacific Telephone	-	х	х	_
958	Pacific Telephone	-	х	х	_
	Pacific Telephone	Х	х	х	-
957	Pacific Telephone	-	х	х	-
956	Pacific Telephone	-	х	х	_
955	R. L. Polk & Co.	-	-	-	_
954	R. L. Polk & Co.	_	-	-	-
952	Los Angeles Directory Co.	-	-	-	-
951	Pacific Telephone & Telegraph Co.	_	х	х	-
950	Pacific Telephone	_	-	-	-
949	Los Angeles Directory Co.	_	-	-	-
948	Los Angeles Directory Co.	_	_	_	_

<u>Year</u>	Source	<u>TP</u>	<u>Adjoining</u>	<u>Text Abstract</u>	Source Image
1947	Pacific Directory Co.	-	-	-	-
1946	Southern California Telephone Co	-	-	-	-
1945	The Glendale Directory Co.	-	-	-	-
1944	R. L. Polk & Co.	-	-	-	-
1942	Los Angeles Directory Co.	-	Х	Х	-
1940	Los Angeles Directory Co.	-	-	-	-
1939	Los Angeles Directory Co.	-	-	-	-
1938	Los Angeles Directory Company Publishers	-	-	-	-
1937	Los Angeles Directory Co.	-	-	Х	-
	Los Angeles Directory Co.	Х	-	Х	-
1936	Los Angeles Directory Co.	-	-	-	-
1935	Los Angeles Directory Co.	-	-	-	-
1934	Los Angeles Directory Co.	-	-	-	-
1933	Los Angeles Directory Co.	-	Х	Х	-
1932	Los Angeles Directory Co.	-	-	-	-
1931	Los Angeles Directory Company Publishers	-	-	-	-
1930	Los Angeles Directory Co.	-	-	-	-
1929	Los Angeles Directory Co.	-	Х	Х	-
	Los Angeles Directory Co.	Х	Х	Х	-
1928	Los Angeles Directory Co.	-	-	-	-
1927	Los Angeles Directory Co.	-	-	-	-
1926	Los Angeles Directory Co.	-	-	-	-
1925	Los Angeles Directory Co.	-	-	-	-
1924	Los Angeles Directory Co.	-	-	-	-
1923	Los Angeles Directory Co.	-	-	-	-
1921	Los Angeles Directory Co.	-	-	-	-
1920	Los Angeles Directory Co.	-	-	-	-

SELECTED ADDRESSES

The following addresses were selected by the client, for EDR to research. An "X" indicates where information was identified.

Address	<u>Туре</u>	<u>Findings</u>
3100 E Slauson	Client Entered	Х
3188 E Slauson	Client Entered	Х
6152 Boyle Ave.	Client Entered	
6190 Boyle Ave.	Client Entered	

TARGET PROPERTY INFORMATION

ADDRESS

3100-3188 E Slauson & 6152-6190 Boyle Ave. Los Angeles, CA 90058

FINDINGS DETAIL

Target Property research detail.

<u>E Slauson</u>

3100 E Slauson

	<u>Source</u>
DISTRIBUTOR INC	Haines & Company
HUNT	Pacific Bell
t Joseph of Corondelet schools	Los Angeles Directory Co.
	DISTRIBUTOR INC E HUNT t Joseph of Corondelet schools

3188 E Slauson

<u>Year</u>	<u>Uses</u>	<u>Source</u>
2006	TRADE SUPPLIES	Haines Company, Inc
2000	TRADE SUPPLIES	Haines & Company

E SLAUSON AVE

3100 E SLAUSON AVE

<u>Year</u>	<u>Uses</u>	<u>Source</u>
2009	CASA WAREHO	Cole Information Services
2004	CASA WAREHOUSE	Cole Information Services
	OCCUPANT UNKNOWN	Cole Information Services
1999	UNICORN DISTRIBUTOR INCORPORATED	Cole Information Services
1994	TREASURE HUNT	Cole Information Services

3188 E SLAUSON AVE

<u>Year</u>	<u>Uses</u>	<u>Source</u>
2014	ROMAS R US	Cole Information Services
2009	TRADE SUPPLIES INC	Cole Information Services
2004	OCCUPANT UNKNOWN	Cole Information Services
	TRADE SUPPLIES	Cole Information Services
1999	TRADE SUPPLIES	Cole Information Services
1994	HOME DISCOUNT	Cole Information Services
	TRADE SUPPLIES	Cole Information Services

<u>S BOYLE AVE</u>

6152 S BOYLE AVE

<u>Year</u>	<u>Uses</u>	<u>Source</u>
2014	AMBIANCE APPAREL	Cole Information Services
	SCOTT T LOCKS	Cole Information Services
2009	DEL THO INDUSTRIES INC	Cole Information Services
2006	DELTHO	Haines Company, Inc
	INDUSTRIES INC	Haines Company, Inc

6160 S BOYLE AVE

<u>Year</u>	<u>Uses</u>	<u>Source</u>
1958	Axelson Manufacturing Company Division of U S Industries Inc	Pacific Telephone
1937	AXELSON MANUFACTURING COMPANY J C Axelson Pres Mfrs of Axelson Oil Well Pumps Fittings Sucker Rods Iron Castings and Iron Working Lathes	Los Angeles Directory Co.

6170 S BOYLE AVE

<u>Year</u>	<u>Uses</u>	<u>Source</u>
2014	DEL THO INDUSTRIES INC	Cole Information Services
2009	PEP BOYS AUTOMOTIVE	Cole Information Services
	PJ GROUP INC	Cole Information Services
	WEST COAST DISTRIBUTION	Cole Information Services
2006	DISTRIBUTION	Haines Company, Inc
	DISTRIBUTORS	Haines Company, Inc
	PJ GROUP INC	Haines Company, Inc
	TRANSPORTATION	Haines Company, Inc
	TRIUMPH	Haines Company, Inc
	WEST COAST	Haines Company, Inc
1994	PEP BOYS TIRE WAREHOUSE	Cole Information Services

6172 S BOYLE AVE

<u>Year</u>	<u>Uses</u>	<u>Source</u>
2014	M TEXTILE INC	Cole Information Services
2009	UNITED FOOD GROUP LLC	Cole Information Services
2006	UNITD FOOD GROUP	Haines Company, Inc

ADJOINING PROPERTY DETAIL

The following Adjoining Property addresses were researched for this report. Detailed findings are provided for each address.

<u>60TH PL</u>

3047 60TH PL		
<u>Year</u>	<u>Uses</u>	<u>Source</u>
1976	Martinez Fidencia	Pacific Telephone
	Ortega Rolando	Pacific Telephone
3053 60T	H PL	
<u>Year</u>	<u>Uses</u>	<u>Source</u>
1976	Hidalgo Hortensia	Pacific Telephone
	Lacko Steven Geo	Pacific Telephone
3056 60T	H PL	
<u>Year</u>	<u>Uses</u>	<u>Source</u>
1976	Hierro Geo	Pacific Telephone
3060 60T	H PL	
<u>Year</u>	<u>Uses</u>	<u>Source</u>
1976	Hernandez Ferdinando	Pacific Telephone
	Contreras Eustolia	Pacific Telephone
1967	Gomez David	Pacific Telephone
	Garcia Vicente Q	Pacific Telephone
3061 60T	H PL	
<u>Year</u>	<u>Uses</u>	<u>Source</u>
1976	Espana Mario	Pacific Telephone
	Aguirre Patricia	Pacific Telephone
	Figueroa Agustin	Pacific Telephone
	Torres Josefina	Pacific Telephone
	Santana Miguel V	Pacific Telephone

3066 60TH PL

<u>Year</u>	<u>Uses</u>	<u>Source</u>
1976	De Leon Mike	Pacific Telephone

3067 60TH PL

<u>Year</u>	<u>Uses</u>	<u>Source</u>
1976	Ezcurra Jose	Pacific Telephone
	Lopez Juventino	Pacific Telephone
	Figueroa Guillermo	Pacific Telephone
1967	Zapata Juan C	Pacific Telephone
3072 60TH	1 PL	
<u>Year</u>	<u>Uses</u>	<u>Source</u>
1976	Pimentel Ruben J	Pacific Telephone
	Barlage Frank	Pacific Telephone
3073 60TH	H PL	
<u>Year</u>	<u>Uses</u>	<u>Source</u>
1976	Brown Wm L	Pacific Telephone
	Harris Jas	Pacific Telephone
3081 60TH	1 PL	
<u>Year</u>	<u>Uses</u>	<u>Source</u>
1976	Harrison Melvin L	Pacific Telephone
<u>60TH PL</u>	E	
3047 60TH	H PL E	
<u>Year</u>	<u>Uses</u>	<u>Source</u>
2000	TORRES Josefina	Haines & Company
	AGUILA Orlanda	Haines & Company
3048 60TH	H PL E	
<u>Year</u>	<u>Uses</u>	<u>Source</u>
2000	MALDONADO Carlos	Haines & Company
3053 60TH	H PL E	
<u>Year</u>	<u>Uses</u>	<u>Source</u>
2000	RAMIREZ Maria G	Haines & Company
1951	E 60th PI HtgPrk Lacko S G r	Pacific Telephone & Telegraph Co.
3054 60TH	H PL E	
<u>Year</u>	<u>Uses</u>	<u>Source</u>
2000	HERNANDEZ Erika	Haines & Company
	AYALA Jose	Haines & Company
1951	E 60th PI HtgPrk Dillon Chas W r	Pacific Telephone & Telegraph Co.

<u>Year</u>	<u>Uses</u>	Source
1951	E 60th PI HtgPrk Simmons T E r	Pacific
3056 601	(H PL E	
<u>Year</u>	<u>Uses</u>	Source
2000	RIVERA Enrique	Haines
	DELACRUZ Moises	Haines
1951	E 60th PI HtgPrk Poyner Floyd r	Pacific
	E 60th PI HtgPrk Saunders Ralph E r	Pacific
3060 601	(H PL E	
<u>Year</u>	<u>Uses</u>	Source
2000	MARTIZ Felix	Haines
	CONTRERAS Eustolia	Haines
	AYON Irma	Haines
1951	60th PI HtgPrk Todd Ninn r	Pacific
	E 60th PI HtgPrk Chiachi Jos M r	Pacific

3061 60TH PL E

<u>Year</u>	<u>Uses</u>
2000	GONZALEZ Manuel

3066 60TH PL E

<u>Year</u>	<u>Uses</u>
2000	DELEON Mike
1951	E 60th PI HtgPk De Mattia Maria r

3067 60TH PL E

<u>Year</u>	<u>Uses</u>
2000	VILLANUEVA Jacinto
	RAMIREZ Julio
	FIGUEROA Gurillermo
1951	E 60th PI HtgPrk Pugh Harry N rltr

3072 60TH PL E

<u>Year</u>	<u>Uses</u>
2000	HERNANDEZ Hector
	CHAVEZ Brenda
1951	E 60th PI HtgPk Pimentel Jesus r

<u>ce</u>

ic Telephone & Telegraph Co.

<u>ce</u>

es & Company es & Company c Telephone & Telegraph Co. ic Telephone & Telegraph Co.

се

es & Company es & Company es & Company ic Telephone & Telegraph Co. ic Telephone & Telegraph Co.

<u>Source</u>

Haines & Company

Source

Haines & Company Pacific Telephone & Telegraph Co.

Source

Haines & Company Haines & Company Haines & Company Pacific Telephone & Telegraph Co.

<u>Source</u>

Haines & Company Haines & Company Pacific Telephone & Telegraph Co.

3073 60TH PL E

<u>Year</u>	<u>Uses</u>	<u>Source</u>	
2000	ALDANA Amulfo	Haines & Company	
	FONSECA Manuel	Haines & Company	
1951	E 60th PI HtgPk	Pacific Telephone & Telegraph Co.	
	Gallegos G W r	Pacific Telephone & Telegraph Co.	
	E 60th PI HtgPrk Hodges T R r	Pacific Telephone & Telegraph Co.	
3081 60T	H PL E		
<u>Year</u>	<u>Uses</u>	<u>Source</u>	
1951	E 60th PI HtgPrk Harrison Melvin L r	Pacific Telephone & Telegraph Co.	
3083 60T	H PL E		
<u>Year</u>	<u>Uses</u>	<u>Source</u>	
1951	E 60th PI HtgPrk Stalker O J r	Pacific Telephone & Telegraph Co.	
3085 60T	H PL E		
<u>Year</u>	<u>Uses</u>	<u>Source</u>	
2000	XXXX	Haines & Company	
<u>61ST ST</u>			
3073 61S	T ST		
<u>Year</u>	<u>Uses</u>	<u>Source</u>	
1976	Rodriguez Alejandrina	Pacific Telephone	
	Corona Carlota	Pacific Telephone	

BELGRAVE AVE

3054 BELGRAVE AVE

<u>Uses</u>	<u>Source</u>
XXXX	Haines & Company
Brown Beryl	Pacific Telephone
Belgrve Av HtgPrk Brown Beryl r	Pacific Telephone & Telegraph Co.
	XXXX Brown Beryl

3056 BELGRAVE AVE

<u>Year</u>	<u>Uses</u>	Source
1981	DELATORRE MARIA HTG PK	Pacific Telephone
1976	Bretado Febronio	Pacific Telephone
1951	Belgrave Av HtgPk Seger John B r	Pacific Telephone & Telegraph Co.

Source Pacific Bell

3060 BELGRAVE AVE

<u>Year</u>	<u>Uses</u>	<u>Source</u>
1981	CANO ERNESTO HTG PK	Pacific Telephone
1976	Cano Ernesto	Pacific Telephone
1958	Lewis Ada	Pacific Telephone
1951	Belgrave Av HtgPk Lewis Ada r	Pacific Telephone & Telegraph Co.
3066 BELGRAVE AVE		

<u>Year</u>	<u>Uses</u>	<u>Source</u>
1981	MONJE ROBERTO HTG PK	Pacific Telephone
1958	Summerfield R B	Pacific Telephone
1951	Belgrve Av HtgPrk Summerfield R B r	Pacific Telephone & Telegraph Co.

3071 BELGRAVE AVE

<u>Year</u>	<u>Uses</u>	
1990	ALL STAR STOR-ALL	HTG PK

3074 BELGRAVE AVE

<u>Year</u>	<u>Uses</u>	<u>Source</u>
1981	GARCIA ANN HTG PK	Pacific Telephone
1976	Garcia Ann	Pacific Telephone
1951	Belgrve Av HtgPrk West Alice W r	Pacific Telephone & Telegraph Co.

<u>E 60TH PL</u>

3047 E 60TH PL

<u>Year</u>	<u>Uses</u>	<u>Source</u>
2014	ABADESA BARRERA	Cole Information Services
	LUZ MEJIA	Cole Information Services
	CLARA CASTRO	Cole Information Services
2009	ORLANDO AGUILA	Cole Information Services
	ABADESA BARRERA	Cole Information Services
	YESENIA MORALES	Cole Information Services
2004	JOSEFINA TORRES	Cole Information Services
	IVAN MENDOZA	Cole Information Services
1999	YESENIA MORALES	Cole Information Services
	ORLANDO AGUILA	Cole Information Services
	ABADESA BARRERA	Cole Information Services
1990	GARCIA TOMAS HTG PK	Pacific Bell
1986	MARTINEZ FIDENCIA HTG PK	Pacific Bell
1981	MARTINEZ FIDENCIA HTG PK	Pacific Telephone

<u>Year</u>	<u>Uses</u>
1971	Padilla Francisco
	Marrero Jorge
	Garcia Cevero
1967	Coin Nelson A
	Garcia Cevero
	Sanchez Justo A
	Sanchez Orlando
1962	Justice E R Mrs
1958	Justice E R Mrs

3048 E 60TH PL

<u>Year</u> <u>Uses</u> Source 2014 DAYSI MORENO **ERNESTINA HERNANDEZ** YAILA GARCIA MARIA VELEZ 2009 NANCY TELLEZ **ERNESTINA HERNANDEZ** JOSE GARCIA 2006 MALDONADO LLE **B GARCLA HermelInda** 2004 HERMELINDA GARCIA JESUS MALDONADO JUAN MENA 1999 JOSE GARCIA **ERNESTINA HERNANDEZ** NANCY TELLEZ 1994 MAAT, JESSIE 1990 Pacific Bell CAMBERO MARIA DEL SOCORRO HTG PK Pacific Bell CASTOR JOE & CONNIE HTG PK LOPEZ JESUS T HTG PK Pacific Bell 1986 CAMBERO MARIA DEL SOCORRO Pacific Bell HTG PK Pacific Bell CASTOR JOE & CONNIE HTG PK Pacific Bell LOPEZ JESUS T HTG PK 1971 Mitchell Janice Pritchard Chas Pritchard Juanita 1967 Pritchard Chas

Source

Pacific Telephone Pacific Telephone

Cole Information Services Cole Information Services Cole Information Services Cole Information Services **Cole Information Services Cole Information Services Cole Information Services** Haines Company, Inc Haines Company, Inc **Cole Information Services Cole Information Services** Cole Information Services **Cole Information Services Cole Information Services** Cole Information Services **Cole Information Services**

Pacific Telephone Pacific Telephone Pacific Telephone Pacific Telephone

<u>Year</u>	<u>Uses</u>	<u>Source</u>
1967	Pritchard Juanita	Pacific Telephone
	Rovirosa Jas	Pacific Telephone
1962	Rice Wm B	Pacific Telephone
1958	Pounds Geo W	Pacific Telephone
3053 E 6	OTH PL	
<u>Year</u>	<u>Uses</u>	<u>Source</u>
2014	OCCUPANT UNKNOWN	Cole Information Services
	MANUEL IGLESIAS	Cole Information Services
2009	CARMEN GOMEZ	Cole Information Services
	MANUEL IGLESIAS	Cole Information Services
	MARGARITO FLORES	Cole Information Services
2006	IGLESIAS Manuel	Haines Company, Inc
2004	EVANGELINA ALFARO	Cole Information Services
	MIGUEL SANTAMARIA	Cole Information Services
	FRANCISCO CALDERON	Cole Information Services
	LUIS RAMIREZ	Cole Information Services
1999	MANUEL IGLESIAS	Cole Information Services
	CARMEN GOMEZ	Cole Information Services
	MARGARITO FLORES	Cole Information Services
1994	LACKO, H	Cole Information Services
1990	LOPEZ A HTG PK	Pacific Bell
1971	Quesada Ana M	Pacific Telephone
	Lacko Steven Geo	Pacific Telephone
	Quesada Alcides R	Pacific Telephone
1967	Lacko Stella	Pacific Telephone
1962	Klages Bertie M	Pacific Telephone
	Lacko Stella	Pacific Telephone
1958	Lacko Stella	Pacific Telephone
3054 E 6		

3054 E 60TH PL

<u>Year</u>	<u>Uses</u>	<u>Source</u>
2014	JOSE AYALA	Cole Information Services
2009	JOSE BEJARANO	Cole Information Services
2006	BEJARANO Jose Luis 323 Z	Haines Company, Inc
	AYALA Jose	Haines Company, Inc
1999	JOSE BEJARANO	Cole Information Services
1990	PACHECO FRANCISCO HTG PK	Pacific Bell
1986	PACHECO FRANCISCO HTG PK	Pacific Bell

<u>Year</u>	<u>Uses</u>	
1981	PACHECO FRANCISCO	HTG PK
1967	Leplat Ernest E	
1962	Simmons T E	
1958	Simmons T E	
	Dillon Chas W	

3056 E 60TH PL

<u>Year</u>	<u>Uses</u>	
2014	RAMIRO NOLASCO	
	RAUL BAYARDO	
	OLIVIA REYES	
2009	RAUL BAYARDO	
2006	No Current Listing	
1999	RAUL BAYARDO	
1986	HIERRO GEO HTG PK	
1981	HIERRO GEO HTG PK	
1971	Morales Lou	
	Hierro Geo	
1967	Minich Nick	
	Chapa Mela	
1962	Figueroa Charleen N	
	Figueroa Anthony E	
1958	Riffel Geo	
	Delgado Miguel C	

3060 E 60TH PL

<u>Year</u>	<u>Uses</u>	
2014	CESAR ALFARO	
	LUIS MURILLO	
	VALENCIA CESAR	
	SILVIA VALDIVIA	
	B ANDRADE	
	CORINA PEREZ	
2009	D LARIS	
	CESAR ALFARO	
	LUIS MURILLO	
	B ANDRADE	
	VALENCIA CESAR	
	CYNTHIA ESQUIVEL	

<u>Source</u>

Pacific Telephone Pacific Telephone Pacific Telephone Pacific Telephone Pacific Telephone

<u>Source</u>

Cole Information Services Cole Information Services Cole Information Services **Cole Information Services** Haines Company, Inc **Cole Information Services** Pacific Bell Pacific Telephone Pacific Telephone

Source

Cole Information Services Cole Information Services

<u>Year</u>	<u>Uses</u>	<u>Source</u>
2006	O ANDRADE B	Haines Company, Inc
2004	B ANDRADE	Cole Information Services
	IRMA AYON	Cole Information Services
	EUSTOLIA CONTRERAS	Cole Information Services
1999	D LARIS	Cole Information Services
	CESAR ALFARO	Cole Information Services
	B ANDRADE	Cole Information Services
	VALENCIA CESAR	Cole Information Services
	CYNTHIA ESQUIVEL	Cole Information Services
	LUIS MURILLO	Cole Information Services
1994	CONTRERAS, E	Cole Information Services
1990	CONTRERAS EUSTOLIA HTG PK	Pacific Bell
	VERA ALFONSO HTG PK	Pacific Bell
1986	CONTRERAS EUSTOLIA HTG PK	Pacific Bell
	HERNANDEZ FERDINANDO HTG PK	Pacific Bell
1981	CARMEN HTG PK	Pacific Telephone
	CONTRERAS EUSTOLIA HTG PK	Pacific Telephone
	HERNANDEZ FERDINANDO HTG PK	Pacific Telephone
1971	Montijo Nancy	Pacific Telephone
	Montijo Tony	Pacific Telephone
	Hernandez Ferdinande	Pacific Telephone
	Herrera Chris	Pacific Telephone
1967	Peteque Frank A	Pacific Telephone
1962	Estrada Lazara	Pacific Telephone
1958	Mc Bride Melvin H	Pacific Telephone

3061 E 60TH PL

<u>Year</u>	<u>Uses</u>	<u>Source</u>
2014	DIANA BANUELOS	Cole Information Services
	MARTIN CUSTODIO	Cole Information Services
	JANETT NUNEZ	Cole Information Services
	ALEXANDRA COLLAO	Cole Information Services
	TOMAZA CASTRO	Cole Information Services
2009	MARIA CUSTODIO	Cole Information Services
	JUAN DIAZ	Cole Information Services
	CARLOS COLLAO	Cole Information Services
	RITA CASTANEDA	Cole Information Services
	DIANA BANUELOS	Cole Information Services
2006	A CASTANEDARita	Haines Company, Inc

<u>Year</u>	<u>Uses</u>	<u>Source</u>
2006	JIMENEZ Rafael	Haines Compa
2004	ERICA CORZO	Cole Information
	RAFAEL ROSAS	Cole Information
	MARIA CUSTODIO	Cole Information
	RITA CASTANEDA	Cole Information
	NANCY BEAUTY SUPPLY	Cole Information
	SECRETS OF HOLLYWOOD	Cole Information
1999	MARIA CUSTODIO	Cole Information
	LAURA MARTINEZ	Cole Information
	RITA CASTANEDA	Cole Information
	DIANA BANUELOS	Cole Information
	JUAN DIAZ	Cole Information
	CARLOS COLLAO	Cole Information
1994	TORRES, J	Cole Information
1990	TORRES JOSEFINA HTG PK	Pacific Bell
	VASQUEZ BALTAZAR HTG PK	Pacific Bell
1986	ARCE ANTONIO P HTG PK	Pacific Bell
	LLAMAS GREGORIO HTG PK	Pacific Bell
	TORRES JOSEFINA HTG PK	Pacific Bell
1981	GARCIA RICARDO HTG PK	Pacific Telepho
	LLAMAS GREGORIO HTG PK	Pacific Telepho
	TORRES JOSEFINA HTG PK	Pacific Telepho
1971	La Mantain Anne C	Pacific Telepho
	Santana Miguel V	Pacific Telepho
1967	Gonzalez Gerardo	Pacific Telepho
	La Mantain Anne C	Pacific Telepho
	Rodriguez Salvador	Pacific Telepho
	Santana Miguel V	Pacific Telepho
	Trujillo Robt	Pacific Telepho
1962	Elswick Lin	Pacific Telepho
	Larsen F Randall	Pacific Telepho
	Rodriguez Tony	Pacific Telepho
	Shirley Frank L	Pacific Telepho

3066 E 60TH PL

<u>Year</u>	<u>Uses</u>
2014	GLORIA DOMINGUEZ
	AOLIVAMA MEDINA
	MONICA RODRIGUEZ

bany, Inc ion Services ione ione ione ione ione ione ione one ione ione ione one ione one

Source

Cole Information Services Cole Information Services Cole Information Services

<u>Uses</u>		
LUIS RAMIREZ		
ERIKA LOZANO		
MARIO IBARRA		
AOLIVAMA MEDINA		
ERIKA LOZANO		
VAZQUEZ CONSTRUCTION		
FETROCINO ALVARADO		
RODRIGUEZ Celeste		
LARIS Juan		
FETROCINO ALVARADO		
ERIKA LOZANO		
AOLIVAMA MEDINA		
DELEON, MIKE		
DE LEON MIKE HTG PK		
DE LEON MIKE HTG PK		
MIKE HTG PK		
De Leon Mike		
De Leon Mike		
De Leon Mike		
Cartwright Paul R		
Fiddler David H Sr		
Charpentier Alberta		

3067 E 60TH PL

<u>Year</u>	<u>Uses</u>	<u>Source</u>
2014	MANUEL ORELLANA	Cole Informa
	JACINTO VILLANUEVA	Cole Informa
	MARTHA GUERRERO	Cole Informa
	GRISELDA LARA	Cole Informa
	JESUS MEDINA	Cole Informa
	ELIEZER ROJAS	Cole Informa
2009	STONE CREATIONS	Cole Informa
	JACINTO VILLANUEVA	Cole Informa
	LAURA RAMIREZ	Cole Informa
	JESUS MEDINA	Cole Informa
	ELIEZER ROJAS	Cole Informa
2006	RAMIREZJullo 323 585 7992 D	Haines Com
	ROJAS Ellezer	Haines Com
2004	ELIEZER ROJAS	Cole Informa

Source

Cole Information Services Cole Information Services Haines Company, Inc Haines Company, Inc **Cole Information Services** Cole Information Services **Cole Information Services Cole Information Services** Pacific Bell Pacific Bell Pacific Telephone Pacific Telephone Pacific Telephone Pacific Telephone Pacific Telephone Pacific Telephone Pacific Telephone

_

ation Services npany, Inc npany, Inc ation Services

<u>Year</u>	<u>Uses</u>		
2004	JULIO RAMIREZ		
	JESUS MEDINA		
	MARTHA GUERRERO		
1999	LAURA RAMIREZ		
	JESUS MEDINA		
	ELIEZER ROJAS		
	JACINTO VILLANUEVA		
1994	FIGUEROA, G		
	MEJIA, JUAN C		
1990	FIGUEROA GUILLERMO HTG PK		
1986	FIGUEROA GUILLERMO HTG PK		
	LIRA ALMA R HTG PK		
	NAVARRO FERNANDO HTG PK		
1981	PONCE DEBBIE L HTG PK		
	FIGUEROA GUILLERMO HTG PK		
	SILLAS MIGUEL A HTG PK		
1971	Fierro Arturo		
	Marichalar Gabriel		
	Fernandez Felipe		
	Ezcurra Jose		
1967	Turpin Arthur		
	Adams Ted J		
1962	Cakrian Hovsia		
	Houck B A		
	Weiss Jean E		
	Wheeler Eve		

3072 E 60TH PL

<u>Year</u>	<u>Uses</u>	<u>Source</u>
2014	OCCUPANT UNKNOWN	Cole Info
	PEDRO MIRANDA	Cole Info
	JUAN TAPIA	Cole Info
	HECTOR HERNANDEZ	Cole Info
2009	APOLINAR HERNANDEZ	Cole Info
	FLORENTINO QUINTERO	Cole Info
	OCCUPANT UNKNOWN	Cole Info
2006	HERNANDEZ Hecdor	Haines (
2004	HECTOR HERNANDEZ	Cole Info
	GABRIELA ESQUIVEL	Cole Info

Source

Cole Information Services Cole Information Services Pacific Bell Pacific Bell Pacific Bell Pacific Bell Pacific Telephone Pacific Telephone

ormation Services Company, Inc ormation Services ormation Services

<u>Year</u>	<u>Uses</u>	
2004	MARCO CIFUENTES	
	OCTAVIO CENDEJAS	
1999	APOLINAR HERNANDEZ	
	FLORENTINO QUINTERO	
	OCCUPANT UNKNOWN	
1994	PIMENTEL, RUBEN J	
1981	BARLAGE FRANK HTG PK	
1971	Pimentel Ruben J	
	Barlage Frank	
1967	Pimentel Ruben J	
	Barlage F G	
1962	Pimentel Jesus	
1958	Pimentel Jesus	

Source

Cole Information Services Pacific Telephone Pacific Telephone Pacific Telephone Pacific Telephone Pacific Telephone Pacific Telephone Pacific Telephone

3073 E 60TH PL

<u>Year</u>	<u>Uses</u>	<u>Source</u>
2014	MARIA RENTERIA	Cole Information Services
	JAIME BARRAGAN	Cole Information Services
	VIRGINIA CANTU	Cole Information Services
	BERNARDO RODRIGUEZ	Cole Information Services
	MIGUEL MAGALLON	Cole Information Services
	MANUEL MEZA	Cole Information Services
	FLORENCIO JIMENEZ	Cole Information Services
2009	NANCY SIMENTAL	Cole Information Services
	BERENICE ALDRETE	Cole Information Services
	ROSA CRUZ	Cole Information Services
	KARLA TORRES	Cole Information Services
	MERCEDES HERNANDEZ	Cole Information Services
	FLORENCIO JIMENEZ	Cole Information Services
	MIGUEL MAGALLON	Cole Information Services
	GUSTAVO CARRILLO	Cole Information Services
2006	VAZQUEZ Miguel	Haines Company, Inc
	JIMENEZ Florencto	Haines Company, Inc
	Memcedes	Haines Company, Inc
	HERNANDEZ	Haines Company, Inc
	GARCIA Efaln 3 Z	Haines Company, Inc
	CARRILLO Gustavo 323 583 9602e	Haines Company, Inc
	ALDRETE Berenice	Haines Company, Inc
	APARTMENTS	Haines Company, Inc

<u>Year</u>	<u>Uses</u>	<u>Source</u>
2004	JUAN PLACENCIA	Cole Info
	GEORGINA AMADO	Cole Info
	MIGUEL VASQUEZ	Cole Info
	GUSTAVO CARRILLO	Cole Info
	MERCEDES HERNANDEZ	Cole Info
1999	MERCEDES HERNANDEZ	Cole Info
	FLORENCIO JIMENEZ	Cole Info
	KARLA TORRES	Cole Info
	ROSA CRUZ	Cole Info
	BERENICE ALDRETE	Cole Info
	MIGUEL MAGALLON	Cole Info
	NANCY SIMENTAL	Cole Info
	GUSTAVO CARRILLO	Cole Info
1994	ZARAGOZA, LUZ E	Cole Info
1990	LOPEZ LUZ HTG PK	Pacific Be
	VALENZUELA OLGA HTG PK	Pacific Be
	HERNANDEZ JOSEFINA HTG PK	Pacific Be
	FERNANDEZ ANTELMA HTG PK	Pacific Be
1986	FIERRO MARIA HTG PK	Pacific Be
1981	GUTIERREZ MARIA P HTG PK	Pacific Te
1971	Cheng Shu Lin	Pacific Te
1967	Gallegos G W	Pacific Te
	De Leon Manuel	Pacific Te
	De Leon Inez	Pacific Te
1962	Hodges T R	Pacific Te
1958	Hodges T R	Pacific Te

3081 E 60TH PL

<u>Year</u> <u>Uses</u> 2014 CESAR SANTAMARIA

2009	FABIOLA CASTILLOS	
2006	o CABANILLAS Sofla	
2004	NORMA ESPINOZA	
	PEDRO CABANILLAS	
	ANGEL MORA	
1999	FABIOLA CASTILLOS	
1990	HARRISON MELVIN L	HTG PK
1986	HARRISON MELVIN L	HTG PK
1981	HARRISON MELVIN L	HTG PK

Source

ormation Services lell lell lell lell Bell elephone elephone elephone elephone elephone elephone elephone

<u>Source</u>

Cole Information Services Cole Information Services Haines Company, Inc **Cole Information Services Cole Information Services Cole Information Services Cole Information Services** Pacific Bell Pacific Bell Pacific Telephone

<u>Year</u>	<u>Uses</u>
1971	Harrison Melvin L
1967	Harrison Melvin L
1962	Harrison Melvin L
1958	Harrison Melvin L
1933	Powers Alf locksmith

3083 E 60TH PL

<u>Year</u>	<u>Uses</u>
2014	JOSE GARCIA
2009	OCCUPANT UNKNOWN
2006	o RODRIGUEZ Roberto
2004	OCCUPANT UNKNOWN
1967	Harrison Charlene A
1958	Stephens Robt J

3085 E 60TH PL

<u>Year</u>	<u>Uses</u>
2014	JOSE MACIAS
2009	OSCAR AGUIRRE
2006	MACIAS Jc 8e
	AGUIRRE Oscar 323a
	AGUIRRE Oscar
2004	JOSE MACIAS
1999	OSCAR AGUIRRE
1981	FERGUSON JAS D HTG PK

3072A E 60TH PL

<u>Year</u>	<u>Uses</u>	
1990	PIMENTEL RUBEN J	HTG PK

3053 1/2 E 60TH PL

<u>Year</u>	<u>Uses</u>
1990	LACKO HORTENSIA HTG PK
	LACKO STEVEN GEO HTG PK

<u>E 61ST</u>

3067 E 61ST

<u>Year</u>	<u>Uses</u>		2
1981	BASCO DAVID R	HTG PK	F

<u>Source</u>

Pacific Telephone
Pacific Telephone
Pacific Telephone
Pacific Telephone
Los Angeles Directory Co.

<u>Source</u>

Cole Information Services
Cole Information Services
Haines Company, Inc
Cole Information Services
Pacific Telephone
Pacific Telephone

<u>Source</u>

Cole Information Services
Cole Information Services
Haines Company, Inc
Haines Company, Inc
Haines Company, Inc
Cole Information Services
Cole Information Services
Pacific Telephone

<u>Source</u>

Pacific Bell

<u>Source</u>

Pacific Bell Pacific Bell

<u>Source</u>

Pacific Telephone

<u>Year</u>	<u>Uses</u>	<u>Source</u>
1981	MARIN MARIA I HTG PK	Pacific Telephone
1971	Barragan Leandro	Pacific Telephone
	Greenfield Everett	Pacific Telephone
	Clarke Lillie M	Pacific Telephone
1962	Seals Chas	Pacific Telephone
	Barragan Leandro	Pacific Telephone
3072 E 61	ST	
<u>Year</u>	<u>Uses</u>	<u>Source</u>
1981	LEE L H HTG PK	Pacific Telephone
1971	Lee L H	Pacific Telephone
1962	Lee L H	Pacific Telephone
3073 E 61	ST	
<u>Year</u>	<u>Uses</u>	<u>Source</u>
1981	CORONA CARLOTA HTG PK	Pacific Telephone
1962	Costales Jean E	Pacific Telephone
3066 1/2 E	E 61ST	
<u>Year</u>	<u>Uses</u>	<u>Source</u>
<u>Year</u> 1981	<u>Uses</u> SOTO ROSARIO HTG PK	<u>Source</u> Pacific Telephone
	SOTO ROSARIO HTG PK	
1981	SOTO ROSARIO HTG PK	
1981 <u>E 61ST S</u>	SOTO ROSARIO HTG PK	
1981 <u>E 61ST S</u> 3073 E 61	SOTO ROSARIO HTG PK I ST ST	Pacific Telephone
1981 <u>E 61ST S</u> 3073 E 61 <u>Year</u>	SOTO ROSARIO HTG PK I ST ST <u>Uses</u> Self Vivian	Pacific Telephone
1981 <u>E 61ST S</u> 3073 E 61 <u>Year</u> 1958	SOTO ROSARIO HTG PK I ST ST <u>Uses</u> Self Vivian	Pacific Telephone
1981 E 61ST S 3073 E 61 <u>Year</u> 1958 3075 E 61	SOTO ROSARIO HTG PK I ST ST <u>Uses</u> Self Vivian ST ST	Pacific Telephone Source Pacific Telephone
1981 <u>E 61ST S</u> 3073 E 61 <u>Year</u> 1958 3075 E 61 <u>Year</u>	SOTO ROSARIO HTG PK I ST ST Uses Self Vivian ST ST Uses Gonzalez Narciso	Pacific Telephone Source Pacific Telephone Source
1981 <u>E 61ST S</u> 3073 E 61 <u>Year</u> 1958 3075 E 61 <u>Year</u> 1967	SOTO ROSARIO HTG PK I ST ST Uses Self Vivian ST ST Uses Gonzalez Narciso	Pacific Telephone Source Pacific Telephone Source
1981 <u>E 61ST S</u> 3073 E 61 <u>Year</u> 1958 3075 E 61 <u>Year</u> 1967 3080 E 61	SOTO ROSARIO HTG PK I ST ST Uses Self Vivian ST ST Uses Gonzalez Narciso ST ST	Pacific Telephone Source Pacific Telephone Source Pacific Telephone
1981 <u>E 61ST S</u> 3073 E 61 <u>Year</u> 1958 3075 E 61 <u>Year</u> 1967 3080 E 61 <u>Year</u>	SOTO ROSARIO HTG PK I ST ST Uses Gonzalez Narciso ST ST Uses Frawley M H	Pacific Telephone Source Pacific Telephone Source Pacific Telephone
1981 E 61ST S 3073 E 61 <u>Year</u> 1958 3075 E 61 <u>Year</u> 1967 3080 E 61 <u>Year</u> 1967	SOTO ROSARIO HTG PK I ST ST Uses Gonzalez Narciso ST ST Uses Frawley M H	Pacific Telephone Source Pacific Telephone Source Pacific Telephone
1981 <u>E 61ST S</u> 3073 E 61 <u>Year</u> 1958 3075 E 61 <u>Year</u> 1967 3080 E 61 <u>Year</u> 1967 3152 E 61	SOTO ROSARIO HTG PK I ST ST Uses Self Vivian ST ST Uses Gonzalez Narciso ST ST Uses Frawley M H ST ST	Pacific Telephone Source Pacific Telephone Source Pacific Telephone Source Pacific Telephone

S BOYLE AV VERNON

6000 S BOYLE AV VERNON

<u>Year</u>	<u>Uses</u>	<u>Source</u>
1942	Office	Los Angeles Directory Co.

S BOYLE AVE

5950 S BOYLE AVE

<u>Year</u>	<u>Uses</u>	<u>Source</u>
1981	LURIA BROS & CO INC	Pacific Telephone
	LURIA BROTHERS & CO INC SCRAP MTLS VER	Pacific Telephone
1976	LURIA BROTHERS & CO INC scrap mtls	Pacific Telephone
1971	LURIA BROTHERS & CO INC scrap mtls	Pacific Telephone
1970	LIPSETT STEEL PRODUCTS INC	Pacific Telephone
	LIPSETT STEEL PRODUCTS INC	Pacific Telephone
	LIPSETT STEEL PRODUCTS INC	Pacific Telephone
1965	LIPSETT STEEL PRODUCTS INC	Pacific Telephone
1964	LIPSETT STEET PRODUCTS INC	Pacific Telephone
1962	Lipsett Steel Products Inc	Pacific Telephone
	LSPSETT STEEL PRODUCTS INC	Pacific Telephone
	Lipsett Div Luria Bros & Co Inc	Pacific Telephone
	LIPSETT STEEL PRODUCTS INC	Pacific Telephone
1958	LIPSETT STEEL PRODUCTS INC	Pacific Telephone

6000 S BOYLE AVE

<u>Year</u>	<u>Uses</u>	<u>Source</u>
1958	BETHLEHEM PACIFIC COAST STEEL CORPORATION Plant Offices	Pacific Telephone
	Genl Sales Ofcs	Pacific Telephone
	BETHLEHEM PACIFIC COAST STEEL CORPORATION Plant Offices	Pacific Telephone
	Fabricating Sales	Pacific Telephone
	BETHLEHEM PACIFIC COAST STEEL CORPORATION Plant Offices	Pacific Telephone
	Fabricated Steel Construction Div Fabricating Sales	Pacific Telephone

6005 S BOYLE AVE

<u>Year</u>	<u>Uses</u>	<u>Source</u>
1929	SMITH Henry Ida gro	Los Angeles Directory Co.

6050 S BOYLE AVE

<u>Year</u>	<u>Uses</u>	<u>Source</u>
2014	REHRIG PACIFIC	Cole Information Services
6100 S B	OYLE AVE	
<u>Year</u>	<u>Uses</u>	<u>Source</u>
1964	STEEL CASTING CO A DIV OF SHAFFER TOOL WORKS	Pacific Telephone
1962	STEEL CASTING CO A DIV OF SHAFFER TOOL WORKS	Pacific Telephone
	STEEL CASTING CO A DIV OF SHAFFER TOOL WORK S	Pacific Telephone
	STEEL CASTING CO A DIV OF SHAFFER TOOL WORKS	Pacific Telephone
1960	L A STEEL CASTING CO	Pacific Telephone
1958	L A STEEL CASTING CO	Pacific Telephone
	L A STEEL CASTING CO	Pacific Telephone
1957	L A STEEL CASTING CO	Pacific Telephone
1956	L A STEEL CASTING CO	Pacific Telephone

<u>STATE</u>

5955 STATE

<u>Year</u>	<u>Uses</u>	<u>Source</u>
1990	ALLIED ALUMINUM CO	Pacific Bell
	ALL STAR COATINGS INC	Pacific Bell
1971	BRUMLEY DONALDSON CO Genl Ofc	Pacific Telephone
	Public Scales	Pacific Telephone
1967	BRUMLEY DONALDSON CO	Pacific Telephone
	Public Scales	Pacific Telephone
1962	BRUMLEY DONALDSON CO	Pacific Telephone
	Public Seales	Pacific Telephone

6001 STATE

<u>Year</u>	<u>Uses</u>	<u>Source</u>
1990	TACHOS AUTOMOTIVE SERVICE HTG PK	Pacific Bell
1986	TACHOS AUTOMOTIVE SERVICE HTG PK	Pacific Bell
1981	TACHOS AUTOMOTIVE SERVICE HTG PK	Pacific Telephone
1971	Belgrave Engine Repair	Pacific Telephone
1967	Belgrave Engine Repair	Pacific Telephone

<u>Year</u>	<u>Uses</u>	
1962	Belgrave Engine Repair	
6009 STA	TE	
<u>Year</u>	<u>Uses</u>	
1990	ORTEGA ANDREA HTG PK	
1967	Rowlett Harry	
1962	Messenger Evelyn	
	Messenger Carl	
	Canizales Anthony G	
6013 STATE		

<u>Source</u>

Pacific Telephone

ear	<u>Uses</u>	<u>Source</u>
90	ORTEGA ANDREA HTG PK	Pacific Bell
67	Rowlett Harry	Pacific Telephone
62	Messenger Evelyn	Pacific Telephone
	Messenger Carl	Pacific Telephone
	Canizales Anthony G	Pacific Telephone

60

<u>Year</u>	<u>Uses</u>	<u>Source</u>
1986	D & R INDUSTRIES HTG PK	Pacific Bell
1981	ALL ROUND MACHINE & GRIND HTG PK	Pacific Telephone
1971	Oedekerk Mold Co	Pacific Telephone
1967	Oedekerk Mold Co	Pacific Telephone
1962	Oedekerk Mold Co	Pacific Telephone

6015 STATE

<u>Year</u>	<u>Uses</u>	<u>Source</u>
1981	PODEGRACZ PLASTER MOLDS HTG PK	Pacific Telephone
1971	State Pattern Co	Pacific Telephone
	Podegracz Plaster Molds	Pacific Telephone
1967	State Pattern Co	Pacific Telephone
	Podegracz Plaster Molds	Pacific Telephone
1962	State Pattern Co	Pacific Telephone
	Podegracz Plaster Molds	Pacific Telephone

6021 STATE

<u>Year</u>	<u>Uses</u>	So
1981	LIO ROMY & ANITA T HTG PK	Pac
6023 ST	ATE	
<u>Year</u>	<u>Uses</u>	<u>So</u>
1986	DUERKSEN WESLEY E HTG PK	Pac
6031 STATE		
Year	Uses	So

<u>Year</u>	Uses	
1981	GARNICA PETER	HTG PK

<u>ource</u>

acific Telephone

<u>ource</u>

acific Bell

<u>Source</u> Pacific Telephone

6051 STATE

<u>Year</u>	<u>Uses</u>	<u>Source</u>
1986	OEDEKERK MOLD CO HTG PK	Pacific Bell
1981	OEDERERK MOLD CO HTG PK	Pacific Telephone
1971	SPACIFIC GEARS & PRODUCTS CO	Pacific Telephone
1967	SPACIFIC GEARS & PRODUCTS CO	Pacific Telephone
1962	Bouffard Micro Mach Co	Pacific Telephone
6057 ST	ATE	
<u>Year</u>	<u>Uses</u>	<u>Source</u>

Tear	0303	000100
1990	FLAME HARDENING CO OF CALIF INC HTG PK	Pacific Bell
	FLAME HARDENING CO OF CALIF HTG PK	Pacific Bell
1986	FLAME HARDENING CO OF CALIF HTG PK	Pacific Bell
	FLAME HARDENING CO OF CALIF INC HTG PK	Pacific Bell
1981	HARDENING CO OF CALIF HTG PK	Pacific Telephor
	HARDENING CO OF CALIF HTG PK	Pacific Telephor
1971	FLAME HARDENING CO OF California	Pacific Telephor
1967	FLAME HARDENING CO OF California See Columbia Industries Inc	Pacific Telephor
	COLUMBIA INDUSTRIES INC	Pacific Telephor
1962	COLUMBIA INDUSTRIES INC	Pacific Telephor

6059 STATE

<u>Year</u>	<u>Uses</u>	
1981	ROSCOS BODY SHOP	HTG PK

6069 STATE

<u>Year</u>	<u>Uses</u>		
1990	ROSCO S BODY SHOP	HTG PK	
1962	Baker L A pattrn makr		

6071 STATE

<u>Year</u>	<u>Uses</u>	2
1990	RUTH OF CALIF HTG PK	I
1981	LULY SPORTWEAR HTG PK	
1971	Johnnys Mobile Lubrication Service	
	Johnnys Fleet Service	
	JOHNNYS FLEET SERVICE	

one one one one

one one

<u>Source</u>

Pacific Telephone

Source

Pacific Bell Pacific Telephone

<u>Source</u>

Pacific Bell Pacific Telephone Pacific Telephone Pacific Telephone Pacific Telephone

<u>Year</u>	<u>Uses</u>	<u>Source</u>
1967	Johnnys Mobile Lubrication Serv	Pacific Telephone
	Johnnys Fleet Serv	Pacific Telephone
	JOHNNYS FLEET SERVICE	Pacific Telephone
6081 STA	TE	
<u>Year</u>	<u>Uses</u>	<u>Source</u>
1990	WALNUT PARK DIAL A RIDE HTG PK	Pacific Bell
6009 1/2	STATE	
<u>Year</u>	<u>Uses</u>	<u>Source</u>
1986	ORTEGA ANDREA HTG PK	Pacific Bell
<u>STATE S</u>	I	
5933 STA	TE ST	
<u>Year</u>	<u>Uses</u>	<u>Source</u>
2014	WABA GRILL	Cole Information Services
2009	ROMA JOES	Cole Information Services
5935 STA	TE ST	
<u>Year</u>	<u>Uses</u>	<u>Source</u>
2014	REYNAS BEAUTY SALON NAILS & SPA	Cole Information Services
2009	REYNAS FAMILY BEAUTY SALON NAILS &	Cole Information Services
5937 STA	TE ST	
<u>Year</u>	<u>Uses</u>	<u>Source</u>
2014	PGG ENTERPRISES CORPORATION	Cole Information Services
	PANDA GARDEN	Cole Information Services
5943 STA	TE ST	
<u>Year</u>	<u>Uses</u>	<u>Source</u>
2014	COSMOPROF	Cole Information Services
2009	COSMOPROF	Cole Information Services
	COSMO PROF 9501	Cole Information Services
5945 STA	TE ST	
<u>Year</u>	<u>Uses</u>	<u>Source</u>
2014	EDIBLE ARRANGEMENTS	Cole Information Services

5955 STATE ST

<u>Year</u>	<u>Uses</u>	<u>Source</u>
2000	ALLIED ALUMINUM CO	Haines & Company
	ALL STAR TRUCK WEIGHING	Haines & Company
	ALL STAR STORALL	Haines & Company
	ALL STAR ENTPRS	Haines & Company
	ALL STAR COATINGS	Haines & Company
	ALL STAR COATING	Haines & Company
1999	ALLIED ALUMINUM COMPANY	Cole Information Services
	ALL STAR COATING INCORPORATED	Cole Information Services
	ALL STAR COATINGS INCORPORATED	Cole Information Services
1994	ALL STAR STOR ALL	Cole Information Services
	RELIABLE IRON FOUNDRY	Cole Information Services
	ALL STAR COATING INC	Cole Information Services
	ALLIED ALUMINUM CO	Cole Information Services
	ALL STAR COATING	Cole Information Services
1976	BRUMLEY DONALDSON CO	Pacific Telephone
	Public Scales	Pacific Telephone
1958	Brumley Donaldson Co	Pacific Telephone
	Public Scales	Pacific Telephone

6001 STATE ST

<u>Year</u>	<u>Uses</u>	<u>Source</u>
2014	NAVEL AUTO REPAIR	Cole Informa
2009	LAGUNA SMOG CHECK	Cole Informa
2006	FAST & FAIR AUTO	Haines Com
	REPAIR	Haines Com
2000	IGLESIAS Anastasio	Haines & Co
	TACHOS AUTOMOTVE SV	Haines & Co
1999	TACHOS AUTOMOTIVE SERVICE	Cole Informa
1994	TACHOS AUTOMOTVE SV	Cole Informa
1976	Belgrave Engine Repair	Pacific Telep
1958	Korsoft Engineering Co	Pacific Telep

6003 STATE ST

<u>Year</u>	<u>Uses</u>	<u>Sour</u>
2000	XXXX	Haine
1958	Freestone Radiator Serv	Pacifi
1951	State HtgPrk Freestone Radiator Serv	Pacifi

ation Services ation Services mpany, Inc npany, Inc ompany ompany ation Services ation Services phone phone

_ <u>irce</u>

nes & Company fic Telephone fic Telephone & Telegraph Co.

6009 STATE ST

<u>Uses</u>	<u>Source</u>
/a MEJIA Francisco	Haines Company, Inc
ORTEGAAdnna	Haines Company, Inc
GRISELDA CARRERA	Cole Information Services
a 1/2 RAMIREZ B	Haines & Company
ORTEGA Guillermo	Haines & Company
Messenger Carl	Pacific Telephone
	/a MEJIA Francisco ORTEGAAdnna GRISELDA CARRERA a 1/2 RAMIREZ B ORTEGA Guillermo

6013 STATE ST

<u>Year</u>	<u>Uses</u>	<u>Source</u>
2000	JORDAN Joseph	Haines & Company
1976	Oedekerk Mold Co	Pacific Telephone
1958	Oedekrek Mold Co	Pacific Telephone
1951	State HtgPk Anchor Mold Co	Pacific Telephone & Telegraph Co.

6015 STATE ST

<u>Year</u>	<u>Uses</u>	<u>Source</u>
2014	B & W FURNACE SERVICE	Cole Information Services
2009	B & W FURNACE	Cole Information Services
	B & W AIR CONDITIONING HEATING & PLU	Cole Information Services
2006	HTG&PLBG SERV	Haines Company, Inc
	B&WAIRCNDTNNG	Haines Company, Inc
	PLUMBING	Haines Company, Inc
	B&WIHEATING& 323 S	Haines Company, Inc
2004	JAMES WHITE	Cole Information Services
	B & W FURNACE SERVICE	Cole Information Services
2000	B & W AIR CONDITIONING HTG & PLMBG	Haines & Company
	B & W HEATING & PLMBG	Haines & Company
1999	B & W AIR CONDITIONING HEATING & PLUMBING SERVICE	Cole Information Services
	B & W HEATING & PLUMBING	Cole Information Services
1994	B & W FURNACE SVC	Cole Information Services
1976	Podegracz Plaster Molds	Pacific Telephone
1958	State Pattern Co	Pacific Telephone
1951	State HtgPrk State Pattern Co	Pacific Telephone & Telegraph Co.

6021 STATE ST

<u>Year</u>	<u>Uses</u>
1976	Machado Felipe

6023 STATE ST

<u>Year</u>	<u>Uses</u>
2014	XIOMARA PALMA
2009	BEATRIZ GARCIA
	AGUSTIN ROSALES
	ROSALES RAMIREZ
2006	GARCIABeaatiz
	MANZO Bealriz
2000	DUERKSEN Wesley E
1999	ROSALES RAMIREZ
	BEATRIZ GARCIA
	AGUSTIN ROSALES
1994	DUERKSEN, WESLEY E
1951	State HtgPrk Gillespie Rex E r

6025 STATE ST

<u>Year</u>	<u>Uses</u>
2014	SALVADOR GARCIA
	IGNACIO MUNOZ
	OCCUPANT UNKNOWN
2009	IGNACIO MUNOZ
	OCCUPANT UNKNOWN
	ADVANCE MACHINE SHOP
2006	Va MUNOZ Ignacio
2004	ARCELIA MUNOZ
	ANA COTOM
1999	IGNACIO MUNOZ
1958	Varenas Stanley
	Tillotson Ada
1951	State HtgPrk Tillotson Ada r

6029 STATE ST

<u>Year</u>	<u>Uses</u>
2014	FLORES GLENDA
2009	JUAN NAVARRO
2006	NAVARRO Juan

<u>Source</u>

Pacific Telephone

<u>Source</u>

Cole Information Services Cole Information Services Cole Information Services Cole Information Services Haines Company, Inc Haines & Company Cole Information Services Cole Information Services Cole Information Services Cole Information Services Pacific Telephone & Telegraph Co.

Source

Cole Information Services Haines Company, Inc Cole Information Services Cole Information Services Cole Information Services Pacific Telephone Pacific Telephone Pacific Telephone & Telegraph Co.

<u>Source</u>

Cole Information Services Cole Information Services Haines Company, Inc

<u>Year</u>	<u>Uses</u>
2006	RODRIGUEZ LUI I
	Cartos
2004	LAURA ROJAS
2000	XXXX
1999	JUAN NAVARRO

6031 STATE ST

<u>Year</u>	<u>Uses</u>
2014	NEW MILLENIUM MORTGAGE
2006	NEWMILLENIUM
	MORTGAGE
2004	GENARO LARIOS
2000	XXXX

6034 STATE ST

<u>Year</u>	<u>Uses</u>	<u>Source</u>
2006	STEWARTJuana	Haines Company, Inc
	MENDOZASalvador	Haines Company, Inc
1976	Anderson Porter L	Pacific Telephone

6035 STATE ST

<u>Year</u>	<u>Uses</u>	<u>Sou</u>
1958	Halverson Theo	Pacif

6051 STATE ST

<u>Year</u>	<u>Uses</u>	<u>Source</u>
2009	OEDEKERK MOLD CO	Cole Information S
	ADVANTAGE AUTO DIAGNOSTIC	Cole Information S
2006	OEDEKERK MOLD	Haines Company,
2004	ADVATAGE AUTO DIAGNOSTIC	Cole Information S
	ADVANTAGE AUTO DIAGNOSTIC	Cole Information S
	CATHERINE OEDEKERK	Cole Information S
2000	MORA Richard 00 E OEDEKERK MOLD CO	Haines & Company
1999	OEDEKERK MOLD COMPANY	Cole Information S
1994	OEDEKERK MOLD CO	Cole Information S
1951	State HtgPrk Gaiety Cafe	Pacific Telephone

Source

Haines Company, Inc Haines Company, Inc **Cole Information Services** Haines & Company **Cole Information Services**

<u>Source</u>

Cole Information Services		
Haines Company, Inc		
Haines Company, Inc		
Cole Information Services		
Haines & Company		

<u>irce</u>

ific Telephone

Services Services y, Inc Services Services Services ny

Services Services & Telegraph Co.

6057 STATE ST

<u>Year</u>	<u>Uses</u>	<u>Source</u>
2014	ADVANTAGE AUTO REPAIR	Cole Information Services
2006	REPAIRS	Haines Company, Inc
	RALLYAUTO	Haines Company, Inc
	DIAGNOSTIC	Haines Company, Inc
	ADVANTAGE AUTO	Haines Company, Inc
2004	OCCUPANT UNKNOWN	Cole Information Services
	T & M FUTON MFG	Cole Information Services
	RALLY AUTO REPAIRS	Cole Information Services
2000	RALLY AUTO REPAIRS	Haines & Company
	GUTIERREZ Hector	Haines & Company
1994	FLAME HARDENING CO	Cole Information Services
1976	Flame Hardening Co Of Calif	Pacific Telephone
	FLAME HARDENING CO OF CALIF	Pacific Telephone
1958	COLUMBIA INDUSTRIES INC	Pacific Telephone
1951	State HtgPrk Columbia Industries	Pacific Telephone & Telegraph Co.

6061 STATE ST

<u>Year</u>	<u>Uses</u>	<u>Source</u>
2006	E & N BUSINESS	Haines Compa
	CANON ASSOCIATE	Haines Compa
	PRIVATE SECRTY	Haines Compa
2004	JC AUTO REGISTRATION SERVICES	Cole Information
	JC AUTO REGISTRATION SERVICES	Cole Information
	STAR WIRELESS	Cole Information
2000	DEREGIL Olinda	Haines & Com
1951	State HtgPrk Fire Retardent Chemical Serv	Pacific Telepho
	State HtgPrk Walder Zeke Fire Retardent Chemical Serv	Pacific Telepho

6063 STATE ST

<u>Year</u>	<u>Uses</u>	<u>Sour</u>
1951	State HtgPk Cain H F r	Pacifi
6065 STATE ST		

<u>Year</u>	<u>Uses</u>	<u>s</u>
2014	JOSE CASTILLO	С
2009	OCCUPANT UNKNOWN	С
2006	GUT 1 ERREZ Maria	Н

bany, Inc bany, Inc bany, Inc ion Services ion Services ion Services npany one & Telegraph Co.

one & Telegraph Co.

rce

fic Telephone & Telegraph Co.

<u>Source</u>

Cole Information Services Cole Information Services Haines Company, Inc

<u>Year</u>	<u>Uses</u>
2004	OCCUPANT UNKNOWN
1976	Hernandez Guadalupe
1958	Slavenski Jos

6069 STATE ST

<u>Year</u>	<u>Uses</u>	<u>Source</u>
2009	CARICO DE HUNTINGTON PARK	Cole Information Services
2004	SUPPORT MAINTENANCE INC	Cole Information Services
	OCCUPANT UNKNOWN	Cole Information Services
2000	XXXX	Haines & Company
1994	GUTIERREZ ISMAEL	Cole Information Services
	A A COLLISION REPAIR	Cole Information Services
1976	Roscos Body Shop	Pacific Telephone
1958	Richardson Pattern & mfg Co	Pacific Telephone
	Baker L A pattrn makr	Pacific Telephone
1951	State HtgPrk Richardson Pattern & Mfg Co	Pacific Telephone & Telegraph

6071 STATE ST

<u>Year</u>	<u>Uses</u>
2014	J & M HOBBIES
2006	JOCELINE JUMPERS
2004	JOCELINE JUMPERS
	PHOTOGRAPHICS
	OCCUPANT UNKNOWN
2000	J & F CUTTING SERVICE
	ARGUMEDO Elsa
1994	RUTH OF CALIFORNIA
1976	Luly Sportswear

6073 STATE ST

<u>Year</u>	<u>Uses</u>
1958	Rays Mach Shop
1951	State HtgPrk C A Mfg Co

6077 STATE ST

<u>Year</u>	<u>Uses</u>
1958	Turner M F
1951	State HtgPrk Shaffer Dorothy M r
	State HtgPrk Shaffer Joe r

<u>Source</u>

Cole Information Services Pacific Telephone Pacific Telephone

Co.

<u>Source</u>

Cole Information Services Haines Company, Inc **Cole Information Services Cole Information Services Cole Information Services** Haines & Company Haines & Company **Cole Information Services** Pacific Telephone

Source

Pacific Telephone Pacific Telephone & Telegraph Co.

Source

Pacific Telephone Pacific Telephone & Telegraph Co. Pacific Telephone & Telegraph Co.

6081 STATE ST		
<u>Year</u>	<u>Uses</u>	<u>Source</u>
2009	MUSCLE NUTRITIONAL SUPPLEMENTS	Cole Information Services
6083 STA	ATE ST	
<u>Year</u>	<u>Uses</u>	<u>Source</u>
2014	HUNTINGTON PARK DOG & CAT HOSPITAL	Cole Information Services
2006	ROX& GUS	Haines Company, Inc
	CLOTHING	Haines Company, Inc
6085 STATE ST		
<u>Year</u>	<u>Uses</u>	<u>Source</u>
2006	YULIAN FOOD MART	Haines Company, Inc
6087 STA	ATE ST	
<u>Year</u>	<u>Uses</u>	<u>Source</u>
2014	CORONAS PHOTO	Cole Information Services
6200 STATE ST		
<u>Year</u>	<u>Uses</u>	<u>Source</u>
1951	State HtgPrk Dodwell A D	Pacific Telephone & Telegraph Co.
<u>W SLAU</u>	SON AVE	

3100 W SLAUSON AVE

<u>Year</u>	<u>Uses</u>	<u>Source</u>
2014	DAVID SULLIVAN	Cole Information Services
2009	OCCUPANT UNKNOWN	Cole Information Services
2004	OCCUPANT UNKNOWN	Cole Information Services
1999	OCCUPANT UNKNOWN	Cole Information Services
1994	ADAMS, C	Cole Information Services

ADJOINING PROPERTY: ADDRESSES NOT IDENTIFIED IN RESEARCH SOURCE

The following Adjoining Property addresses were researched for this report, and the addresses were not identified in research source.

Address Researched	Address Not Identified in Research Source
3047 60TH PL	2014, 2009, 2006, 2004, 2003, 2001, 2000, 1999, 1996, 1995, 1994, 1992, 1991, 1990, 1986, 1985, 1981, 1980, 1975, 1972, 1971, 1970, 1969, 1967, 1966, 1965, 1964, 1963, 1962, 1961, 1960, 1958, 1957, 1956, 1955, 1954, 1952, 1951, 1950, 1949, 1948, 1947, 1946, 1945, 1944, 1942, 1940, 1939, 1938, 1937, 1936, 1935, 1934, 1933, 1932, 1931, 1930, 1929, 1928, 1927, 1926, 1925, 1924, 1923, 1921, 1920
3047 60TH PL E	2014, 2009, 2006, 2004, 2003, 2001, 1999, 1996, 1995, 1994, 1992, 1991, 1990, 1986, 1985, 1981, 1980, 1976, 1975, 1972, 1971, 1970, 1969, 1967, 1966, 1965, 1964, 1963, 1962, 1961, 1960, 1958, 1957, 1956, 1955, 1954, 1952, 1951, 1950, 1949, 1948, 1947, 1946, 1945, 1944, 1942, 1940, 1939, 1938, 1937, 1936, 1935, 1934, 1933, 1932, 1931, 1930, 1929, 1928, 1927, 1926, 1925, 1924, 1923, 1921, 1920
3047 E 60TH PL	2014, 2009, 2006, 2004, 2003, 2001, 2000, 1999, 1996, 1995, 1994, 1992, 1991, 1985, 1980, 1976, 1975, 1972, 1970, 1969, 1966, 1965, 1964, 1963, 1961, 1960, 1957, 1956, 1955, 1954, 1952, 1951, 1950, 1949, 1948, 1947, 1946, 1945, 1944, 1942, 1940, 1939, 1938, 1937, 1936, 1935, 1934, 1933, 1932, 1931, 1930, 1929, 1928, 1927, 1926, 1925, 1924, 1923, 1921, 1920
3047 E 60TH PL	2006, 2003, 2001, 2000, 1996, 1995, 1994, 1992, 1991, 1990, 1986, 1985, 1981, 1980, 1976, 1975, 1972, 1971, 1970, 1969, 1967, 1966, 1965, 1964, 1963, 1962, 1961, 1960, 1958, 1957, 1956, 1955, 1954, 1952, 1951, 1950, 1949, 1948, 1947, 1946, 1945, 1944, 1942, 1940, 1939, 1938, 1937, 1936, 1935, 1934, 1933, 1932, 1931, 1930, 1929, 1928, 1927, 1926, 1925, 1924, 1923, 1921, 1920
3048 60TH PL E	2014, 2009, 2006, 2004, 2003, 2001, 1999, 1996, 1995, 1994, 1992, 1991, 1990, 1986, 1985, 1981, 1980, 1976, 1975, 1972, 1971, 1970, 1969, 1967, 1966, 1965, 1964, 1963, 1962, 1961, 1960, 1958, 1957, 1956, 1955, 1954, 1952, 1951, 1950, 1949, 1948, 1947, 1946, 1945, 1944, 1942, 1940, 1939, 1938, 1937, 1936, 1935, 1934, 1933, 1932, 1931, 1930, 1929, 1928, 1927, 1926, 1925, 1924, 1923, 1921, 1920
3048 E 60TH PL	2014, 2009, 2004, 2003, 2001, 2000, 1999, 1996, 1995, 1994, 1992, 1991, 1985, 1981, 1980, 1976, 1975, 1972, 1970, 1969, 1966, 1965, 1964, 1963, 1961, 1960, 1957, 1956, 1955, 1954, 1952, 1951, 1950, 1949, 1948, 1947, 1946, 1945, 1944, 1942, 1940, 1939, 1938, 1937, 1936, 1935, 1934, 1933, 1932, 1931, 1930, 1929, 1928, 1927, 1926, 1925, 1924, 1923, 1921, 1920
3048 E 60TH PL	2006, 2003, 2001, 2000, 1996, 1995, 1992, 1991, 1990, 1986, 1985, 1981, 1980, 1976, 1975, 1972, 1971, 1970, 1969, 1967, 1966, 1965, 1964, 1963, 1962, 1961, 1960, 1958, 1957, 1956, 1955, 1954, 1952, 1951, 1950, 1949, 1948, 1947, 1946, 1945, 1944, 1942, 1940, 1939, 1938, 1937, 1936, 1935, 1934, 1933, 1932, 1931, 1930, 1929, 1928, 1927, 1926, 1925, 1924, 1923, 1921, 1920
3053 1/2 E 60TH PL	2014, 2009, 2006, 2004, 2003, 2001, 2000, 1999, 1996, 1995, 1994, 1992, 1991, 1986, 1985, 1981, 1980, 1976, 1975, 1972, 1971, 1970, 1969, 1967, 1966, 1965, 1964, 1963, 1962, 1961, 1960, 1958, 1957, 1956, 1955, 1954, 1952, 1951, 1950, 1949, 1948, 1947, 1946, 1945, 1944, 1942, 1940, 1939, 1938, 1937, 1936, 1935, 1934, 1933, 1932, 1931, 1930, 1929, 1928, 1927, 1926, 1925, 1924, 1923, 1921, 1920

Address Researched	Address Not Identified in Research Source
3053 60TH PL	2014, 2009, 2006, 2004, 2003, 2001, 2000, 1999, 1996, 1995, 1994, 1992, 1991, 1990, 1986, 1985, 1981, 1980, 1975, 1972, 1971, 1970, 1969, 1967, 1966, 1965, 1964, 1963, 1962, 1961, 1960, 1958, 1957, 1956, 1955, 1954, 1952, 1951, 1950, 1949, 1948, 1947, 1946, 1945, 1944, 1942, 1940, 1939, 1938, 1937, 1936, 1935, 1934, 1933, 1932, 1931, 1930, 1929, 1928, 1927, 1926, 1925, 1924, 1923, 1921, 1920
3053 60TH PL E	2014, 2009, 2006, 2004, 2003, 2001, 1999, 1996, 1995, 1994, 1992, 1991, 1990, 1986, 1985, 1981, 1980, 1976, 1975, 1972, 1971, 1970, 1969, 1967, 1966, 1965, 1964, 1963, 1962, 1961, 1960, 1958, 1957, 1956, 1955, 1954, 1952, 1950, 1949, 1948, 1947, 1946, 1945, 1944, 1942, 1940, 1939, 1938, 1937, 1936, 1935, 1934, 1933, 1932, 1931, 1930, 1929, 1928, 1927, 1926, 1925, 1924, 1923, 1921, 1920
3053 E 60TH PL	2014, 2009, 2004, 2003, 2001, 2000, 1999, 1996, 1995, 1994, 1992, 1991, 1986, 1985, 1981, 1980, 1976, 1975, 1972, 1970, 1969, 1966, 1965, 1964, 1963, 1961, 1960, 1957, 1956, 1955, 1954, 1952, 1951, 1950, 1949, 1948, 1947, 1946, 1945, 1944, 1942, 1940, 1939, 1938, 1937, 1936, 1935, 1934, 1933, 1932, 1931, 1930, 1929, 1928, 1927, 1926, 1925, 1924, 1923, 1921, 1920
3053 E 60TH PL	2006, 2003, 2001, 2000, 1996, 1995, 1992, 1991, 1990, 1986, 1985, 1981, 1980, 1976, 1975, 1972, 1971, 1970, 1969, 1967, 1966, 1965, 1964, 1963, 1962, 1961, 1960, 1958, 1957, 1956, 1955, 1954, 1952, 1951, 1950, 1949, 1948, 1947, 1946, 1945, 1944, 1942, 1940, 1939, 1938, 1937, 1936, 1935, 1934, 1933, 1932, 1931, 1930, 1929, 1928, 1927, 1926, 1925, 1924, 1923, 1921, 1920
3054 60TH PL E	2014, 2009, 2006, 2004, 2003, 2001, 1999, 1996, 1995, 1994, 1992, 1991, 1990, 1986, 1985, 1981, 1980, 1976, 1975, 1972, 1971, 1970, 1969, 1967, 1966, 1965, 1964, 1963, 1962, 1961, 1960, 1958, 1957, 1956, 1955, 1954, 1952, 1950, 1949, 1948, 1947, 1946, 1945, 1944, 1942, 1940, 1939, 1938, 1937, 1936, 1935, 1934, 1933, 1932, 1931, 1930, 1929, 1928, 1927, 1926, 1925, 1924, 1923, 1921, 1920
3054 BELGRAVE AVE	2014, 2009, 2006, 2004, 2003, 2001, 1999, 1996, 1995, 1994, 1992, 1991, 1990, 1986, 1985, 1981, 1980, 1976, 1975, 1972, 1971, 1970, 1969, 1967, 1966, 1965, 1964, 1963, 1962, 1961, 1960, 1957, 1956, 1955, 1954, 1952, 1950, 1949, 1948, 1947, 1946, 1945, 1944, 1942, 1940, 1939, 1938, 1937, 1936, 1935, 1934, 1933, 1932, 1931, 1930, 1929, 1928, 1927, 1926, 1925, 1924, 1923, 1921, 1920
3054 E 60TH PL	2014, 2009, 2004, 2003, 2001, 2000, 1999, 1996, 1995, 1994, 1992, 1991, 1985, 1980, 1976, 1975, 1972, 1971, 1970, 1969, 1966, 1965, 1964, 1963, 1961, 1960, 1957, 1956, 1955, 1954, 1952, 1951, 1950, 1949, 1948, 1947, 1946, 1945, 1944, 1942, 1940, 1939, 1938, 1937, 1936, 1935, 1934, 1933, 1932, 1931, 1930, 1929, 1928, 1927, 1926, 1925, 1924, 1923, 1921, 1920
3054 E 60TH PL	2006, 2004, 2003, 2001, 2000, 1996, 1995, 1994, 1992, 1991, 1990, 1986, 1985, 1981, 1980, 1976, 1975, 1972, 1971, 1970, 1969, 1967, 1966, 1965, 1964, 1963, 1962, 1961, 1960, 1958, 1957, 1956, 1955, 1954, 1952, 1951, 1950, 1949, 1948, 1947, 1946, 1945, 1944, 1942, 1940, 1939, 1938, 1937, 1936, 1935, 1934, 1933, 1932, 1931, 1930, 1929, 1928, 1927, 1926, 1925, 1924, 1923, 1921, 1920
3056 60TH PL	2014, 2009, 2006, 2004, 2003, 2001, 2000, 1999, 1996, 1995, 1994, 1992, 1991, 1990, 1986, 1985, 1981, 1980, 1975, 1972, 1971, 1970, 1969, 1967, 1966, 1965, 1964, 1963, 1962, 1961, 1960, 1958, 1957, 1956, 1955, 1954, 1952, 1951, 1950, 1949, 1948, 1947, 1946, 1945, 1944, 1942, 1940, 1939, 1938, 1937, 1936, 1935, 1934, 1933, 1932, 1931, 1930, 1929, 1928, 1927, 1926, 1925, 1924, 1923, 1921, 1920
3056 60TH PL E	2014, 2009, 2006, 2004, 2003, 2001, 1999, 1996, 1995, 1994, 1992, 1991, 1990, 1986, 1985, 1981, 1980, 1976, 1975, 1972, 1971, 1970, 1969, 1967, 1966, 1965, 1964, 1963, 1962, 1961, 1960, 1958, 1957, 1956, 1955, 1954, 1952, 1950, 1949, 1948, 1947, 1946, 1945, 1944, 1942, 1940, 1939, 1938, 1937, 1936, 1935, 1934, 1933, 1932, 1931, 1930, 1929, 1928, 1927, 1926, 1925, 1924, 1923, 1921, 1920

Address Researched	Address Not Identified in Research Source
3056 BELGRAVE AVE	2014, 2009, 2006, 2004, 2003, 2001, 2000, 1999, 1996, 1995, 1994, 1992, 1991, 1990, 1986, 1985, 1980, 1975, 1972, 1971, 1970, 1969, 1967, 1966, 1965, 1964, 1963, 1962, 1961, 1960, 1958, 1957, 1956, 1955, 1954, 1952, 1950, 1949, 1948, 1947, 1946, 1945, 1944, 1942, 1940, 1939, 1938, 1937, 1936, 1935, 1934, 1933, 1932, 1931, 1930, 1929, 1928, 1927, 1926, 1925, 1924, 1923, 1921, 1920
3056 E 60TH PL	2014, 2009, 2004, 2003, 2001, 2000, 1999, 1996, 1995, 1994, 1992, 1991, 1990, 1985, 1980, 1976, 1975, 1972, 1970, 1969, 1966, 1965, 1964, 1963, 1961, 1960, 1957, 1956, 1955, 1954, 1952, 1951, 1950, 1949, 1948, 1947, 1946, 1945, 1944, 1942, 1940, 1939, 1938, 1937, 1936, 1935, 1934, 1933, 1932, 1931, 1930, 1929, 1928, 1927, 1926, 1925, 1924, 1923, 1921, 1920
3056 E 60TH PL	2006, 2004, 2003, 2001, 2000, 1996, 1995, 1994, 1992, 1991, 1990, 1986, 1985, 1981, 1980, 1976, 1975, 1972, 1971, 1970, 1969, 1967, 1966, 1965, 1964, 1963, 1962, 1961, 1960, 1958, 1957, 1956, 1955, 1954, 1952, 1951, 1950, 1949, 1948, 1947, 1946, 1945, 1944, 1942, 1940, 1939, 1938, 1937, 1936, 1935, 1934, 1933, 1932, 1931, 1930, 1929, 1928, 1927, 1926, 1925, 1924, 1923, 1921, 1920
3060 60TH PL	2014, 2009, 2006, 2004, 2003, 2001, 2000, 1999, 1996, 1995, 1994, 1992, 1991, 1990, 1986, 1985, 1981, 1980, 1975, 1972, 1971, 1970, 1969, 1966, 1965, 1964, 1963, 1962, 1961, 1960, 1958, 1957, 1956, 1955, 1954, 1952, 1951, 1950, 1949, 1948, 1947, 1946, 1945, 1944, 1942, 1940, 1939, 1938, 1937, 1936, 1935, 1934, 1933, 1932, 1931, 1930, 1929, 1928, 1927, 1926, 1925, 1924, 1923, 1921, 1920
3060 60TH PL E	2014, 2009, 2006, 2004, 2003, 2001, 1999, 1996, 1995, 1994, 1992, 1991, 1990, 1986, 1985, 1981, 1980, 1976, 1975, 1972, 1971, 1970, 1969, 1967, 1966, 1965, 1964, 1963, 1962, 1961, 1960, 1958, 1957, 1956, 1955, 1954, 1952, 1950, 1949, 1948, 1947, 1946, 1945, 1944, 1942, 1940, 1939, 1938, 1937, 1936, 1935, 1934, 1933, 1932, 1931, 1930, 1929, 1928, 1927, 1926, 1925, 1924, 1923, 1921, 1920
3060 BELGRAVE AVE	2014, 2009, 2006, 2004, 2003, 2001, 2000, 1999, 1996, 1995, 1994, 1992, 1991, 1990, 1986, 1985, 1980, 1975, 1972, 1971, 1970, 1969, 1967, 1966, 1965, 1964, 1963, 1962, 1961, 1960, 1957, 1956, 1955, 1954, 1952, 1950, 1949, 1948, 1947, 1946, 1945, 1944, 1942, 1940, 1939, 1938, 1937, 1936, 1935, 1934, 1933, 1932, 1931, 1930, 1929, 1928, 1927, 1926, 1925, 1924, 1923, 1921, 1920
3060 E 60TH PL	2014, 2009, 2004, 2003, 2001, 2000, 1999, 1996, 1995, 1994, 1992, 1991, 1985, 1980, 1976, 1975, 1972, 1970, 1969, 1966, 1965, 1964, 1963, 1961, 1960, 1957, 1956, 1955, 1954, 1952, 1951, 1950, 1949, 1948, 1947, 1946, 1945, 1944, 1942, 1940, 1939, 1938, 1937, 1936, 1935, 1934, 1933, 1932, 1931, 1930, 1929, 1928, 1927, 1926, 1925, 1924, 1923, 1921, 1920
3060 E 60TH PL	2006, 2003, 2001, 2000, 1996, 1995, 1992, 1991, 1990, 1986, 1985, 1981, 1980, 1976, 1975, 1972, 1971, 1970, 1969, 1967, 1966, 1965, 1964, 1963, 1962, 1961, 1960, 1958, 1957, 1956, 1955, 1954, 1952, 1951, 1950, 1949, 1948, 1947, 1946, 1945, 1944, 1942, 1940, 1939, 1938, 1937, 1936, 1935, 1934, 1933, 1932, 1931, 1930, 1929, 1928, 1927, 1926, 1925, 1924, 1923, 1921, 1920
3061 60TH PL	2014, 2009, 2006, 2004, 2003, 2001, 2000, 1999, 1996, 1995, 1994, 1992, 1991, 1990, 1986, 1985, 1981, 1980, 1975, 1972, 1971, 1970, 1969, 1967, 1966, 1965, 1964, 1963, 1962, 1961, 1960, 1958, 1957, 1956, 1955, 1954, 1952, 1951, 1950, 1949, 1948, 1947, 1946, 1945, 1944, 1942, 1940, 1939, 1938, 1937, 1936, 1935, 1934, 1933, 1932, 1931, 1930, 1929, 1928, 1927, 1926, 1925, 1924, 1923, 1921, 1920
3061 60TH PL E	2014, 2009, 2006, 2004, 2003, 2001, 1999, 1996, 1995, 1994, 1992, 1991, 1990, 1986, 1985, 1981, 1980, 1976, 1975, 1972, 1971, 1970, 1969, 1967, 1966, 1965, 1964, 1963, 1962, 1961, 1960, 1958, 1957, 1956, 1955, 1954, 1952, 1951, 1950, 1949, 1948, 1947, 1946, 1945, 1944, 1942, 1940, 1939, 1938, 1937, 1936, 1935, 1934, 1933, 1932, 1931, 1930, 1929, 1928, 1927, 1926, 1925, 1924, 1923, 1921, 1920

Address Researched	Address Not Identified in Research Source
3061 E 60TH PL	2014, 2009, 2004, 2003, 2001, 2000, 1999, 1996, 1995, 1994, 1992, 1991, 1985, 1980, 1976, 1975, 1972, 1970, 1969, 1966, 1965, 1964, 1963, 1961, 1960, 1958, 1957, 1956, 1955, 1954, 1952, 1951, 1950, 1949, 1948, 1947, 1946, 1945, 1944, 1942, 1940, 1939, 1938, 1937, 1936, 1935, 1934, 1933, 1932, 1931, 1930, 1929, 1928, 1927, 1926, 1925, 1924, 1923, 1921, 1920
3061 E 60TH PL	2006, 2003, 2001, 2000, 1996, 1995, 1992, 1991, 1990, 1986, 1985, 1981, 1980, 1976, 1975, 1972, 1971, 1970, 1969, 1967, 1966, 1965, 1964, 1963, 1962, 1961, 1960, 1958, 1957, 1956, 1955, 1954, 1952, 1951, 1950, 1949, 1948, 1947, 1946, 1945, 1944, 1942, 1940, 1939, 1938, 1937, 1936, 1935, 1934, 1933, 1932, 1931, 1930, 1929, 1928, 1927, 1926, 1925, 1924, 1923, 1921, 1920
3066 1/2 E 61ST	2014, 2009, 2006, 2004, 2003, 2001, 2000, 1999, 1996, 1995, 1994, 1992, 1991, 1990, 1986, 1985, 1980, 1976, 1975, 1972, 1971, 1970, 1969, 1967, 1966, 1965, 1964, 1963, 1962, 1961, 1960, 1958, 1957, 1956, 1955, 1954, 1952, 1951, 1950, 1949, 1948, 1947, 1946, 1945, 1944, 1942, 1940, 1939, 1938, 1937, 1936, 1935, 1934, 1933, 1932, 1931, 1930, 1929, 1928, 1927, 1926, 1925, 1924, 1923, 1921, 1920
3066 60TH PL	2014, 2009, 2006, 2004, 2003, 2001, 2000, 1999, 1996, 1995, 1994, 1992, 1991, 1990, 1986, 1985, 1981, 1980, 1975, 1972, 1971, 1970, 1969, 1967, 1966, 1965, 1964, 1963, 1962, 1961, 1960, 1958, 1957, 1956, 1955, 1954, 1952, 1951, 1950, 1949, 1948, 1947, 1946, 1945, 1944, 1942, 1940, 1939, 1938, 1937, 1936, 1935, 1934, 1933, 1932, 1931, 1930, 1929, 1928, 1927, 1926, 1925, 1924, 1923, 1921, 1920
3066 60TH PL E	2014, 2009, 2006, 2004, 2003, 2001, 1999, 1996, 1995, 1994, 1992, 1991, 1990, 1986, 1985, 1981, 1980, 1976, 1975, 1972, 1971, 1970, 1969, 1967, 1966, 1965, 1964, 1963, 1962, 1961, 1960, 1958, 1957, 1956, 1955, 1954, 1952, 1950, 1949, 1948, 1947, 1946, 1945, 1944, 1942, 1940, 1939, 1938, 1937, 1936, 1935, 1934, 1933, 1932, 1931, 1930, 1929, 1928, 1927, 1926, 1925, 1924, 1923, 1921, 1920
3066 BELGRAVE AVE	2014, 2009, 2006, 2004, 2003, 2001, 2000, 1999, 1996, 1995, 1994, 1992, 1991, 1990, 1986, 1985, 1980, 1976, 1975, 1972, 1971, 1970, 1969, 1967, 1966, 1965, 1964, 1963, 1962, 1961, 1960, 1957, 1956, 1955, 1954, 1952, 1950, 1949, 1948, 1947, 1946, 1945, 1944, 1942, 1940, 1939, 1938, 1937, 1936, 1935, 1934, 1933, 1932, 1931, 1930, 1929, 1928, 1927, 1926, 1925, 1924, 1923, 1921, 1920
3066 E 60TH PL	2014, 2009, 2004, 2003, 2001, 2000, 1999, 1996, 1995, 1994, 1992, 1991, 1985, 1980, 1976, 1975, 1972, 1970, 1969, 1966, 1965, 1964, 1963, 1961, 1960, 1957, 1956, 1955, 1954, 1952, 1951, 1950, 1949, 1948, 1947, 1946, 1945, 1944, 1942, 1940, 1939, 1938, 1937, 1936, 1935, 1934, 1933, 1932, 1931, 1930, 1929, 1928, 1927, 1926, 1925, 1924, 1923, 1921, 1920
3066 E 60TH PL	2006, 2004, 2003, 2001, 2000, 1996, 1995, 1992, 1991, 1990, 1986, 1985, 1981, 1980, 1976, 1975, 1972, 1971, 1970, 1969, 1967, 1966, 1965, 1964, 1963, 1962, 1961, 1960, 1958, 1957, 1956, 1955, 1954, 1952, 1951, 1950, 1949, 1948, 1947, 1946, 1945, 1944, 1942, 1940, 1939, 1938, 1937, 1936, 1935, 1934, 1933, 1932, 1931, 1930, 1929, 1928, 1927, 1926, 1925, 1924, 1923, 1921, 1920
3067 60TH PL	2014, 2009, 2006, 2004, 2003, 2001, 2000, 1999, 1996, 1995, 1994, 1992, 1991, 1990, 1986, 1985, 1981, 1980, 1975, 1972, 1971, 1970, 1969, 1966, 1965, 1964, 1963, 1962, 1961, 1960, 1958, 1957, 1956, 1955, 1954, 1952, 1951, 1950, 1949, 1948, 1947, 1946, 1945, 1944, 1942, 1940, 1939, 1938, 1937, 1936, 1935, 1934, 1933, 1932, 1931, 1930, 1929, 1928, 1927, 1926, 1925, 1924, 1923, 1921, 1920
3067 60TH PL E	2014, 2009, 2006, 2004, 2003, 2001, 1999, 1996, 1995, 1994, 1992, 1991, 1990, 1986, 1985, 1981, 1980, 1976, 1975, 1972, 1971, 1970, 1969, 1967, 1966, 1965, 1964, 1963, 1962, 1961, 1960, 1958, 1957, 1956, 1955, 1954, 1952, 1950, 1949, 1948, 1947, 1946, 1945, 1944, 1942, 1940, 1939, 1938, 1937, 1936, 1935, 1934, 1933, 1932, 1931, 1930, 1929, 1928, 1927, 1926, 1925, 1924, 1923, 1921, 1920

Address Researched	Address Not Identified in Research Source
3067 E 60TH PL	2014, 2009, 2004, 2003, 2001, 2000, 1999, 1996, 1995, 1994, 1992, 1991, 1985, 1980, 1976, 1975, 1972, 1970, 1969, 1966, 1965, 1964, 1963, 1961, 1960, 1958, 1957, 1956, 1955, 1954, 1952, 1951, 1950, 1949, 1948, 1947, 1946, 1945, 1944, 1942, 1940, 1939, 1938, 1937, 1936, 1935, 1934, 1933, 1932, 1931, 1930, 1929, 1928, 1927, 1926, 1925, 1924, 1923, 1921, 1920
3067 E 60TH PL	2006, 2003, 2001, 2000, 1996, 1995, 1992, 1991, 1990, 1986, 1985, 1981, 1980, 1976, 1975, 1972, 1971, 1970, 1969, 1967, 1966, 1965, 1964, 1963, 1962, 1961, 1960, 1958, 1957, 1956, 1955, 1954, 1952, 1951, 1950, 1949, 1948, 1947, 1946, 1945, 1944, 1942, 1940, 1939, 1938, 1937, 1936, 1935, 1934, 1933, 1932, 1931, 1930, 1929, 1928, 1927, 1926, 1925, 1924, 1923, 1921, 1920
3067 E 61ST	2014, 2009, 2006, 2004, 2003, 2001, 2000, 1999, 1996, 1995, 1994, 1992, 1991, 1990, 1986, 1985, 1980, 1976, 1975, 1972, 1970, 1969, 1967, 1966, 1965, 1964, 1963, 1961, 1960, 1958, 1957, 1956, 1955, 1954, 1952, 1951, 1950, 1949, 1948, 1947, 1946, 1945, 1944, 1942, 1940, 1939, 1938, 1937, 1936, 1935, 1934, 1933, 1932, 1931, 1930, 1929, 1928, 1927, 1926, 1925, 1924, 1923, 1921, 1920
3071 BELGRAVE AVE	2014, 2009, 2006, 2004, 2003, 2001, 2000, 1999, 1996, 1995, 1994, 1992, 1991, 1986, 1985, 1981, 1980, 1976, 1975, 1972, 1971, 1970, 1969, 1967, 1966, 1965, 1964, 1963, 1962, 1961, 1960, 1958, 1957, 1956, 1955, 1954, 1952, 1951, 1950, 1949, 1948, 1947, 1946, 1945, 1944, 1942, 1940, 1939, 1938, 1937, 1936, 1935, 1934, 1933, 1932, 1931, 1930, 1929, 1928, 1927, 1926, 1925, 1924, 1923, 1921, 1920
3072 60TH PL	2014, 2009, 2006, 2004, 2003, 2001, 2000, 1999, 1996, 1995, 1994, 1992, 1991, 1990, 1986, 1985, 1981, 1980, 1975, 1972, 1971, 1970, 1969, 1967, 1966, 1965, 1964, 1963, 1962, 1961, 1960, 1958, 1957, 1956, 1955, 1954, 1952, 1951, 1950, 1949, 1948, 1947, 1946, 1945, 1944, 1942, 1940, 1939, 1938, 1937, 1936, 1935, 1934, 1933, 1932, 1931, 1930, 1929, 1928, 1927, 1926, 1925, 1924, 1923, 1921, 1920
3072 60TH PL E	2014, 2009, 2006, 2004, 2003, 2001, 1999, 1996, 1995, 1994, 1992, 1991, 1990, 1986, 1985, 1981, 1980, 1976, 1975, 1972, 1971, 1970, 1969, 1967, 1966, 1965, 1964, 1963, 1962, 1961, 1960, 1958, 1957, 1956, 1955, 1954, 1952, 1950, 1949, 1948, 1947, 1946, 1945, 1944, 1942, 1940, 1939, 1938, 1937, 1936, 1935, 1934, 1933, 1932, 1931, 1930, 1929, 1928, 1927, 1926, 1925, 1924, 1923, 1921, 1920
3072 E 60TH PL	2014, 2009, 2004, 2003, 2001, 2000, 1999, 1996, 1995, 1994, 1992, 1991, 1990, 1986, 1985, 1980, 1976, 1975, 1972, 1970, 1969, 1966, 1965, 1964, 1963, 1961, 1960, 1957, 1956, 1955, 1954, 1952, 1951, 1950, 1949, 1948, 1947, 1946, 1945, 1944, 1942, 1940, 1939, 1938, 1937, 1936, 1935, 1934, 1933, 1932, 1931, 1930, 1929, 1928, 1927, 1926, 1925, 1924, 1923, 1921, 1920
3072 E 60TH PL	2006, 2003, 2001, 2000, 1996, 1995, 1992, 1991, 1990, 1986, 1985, 1981, 1980, 1976, 1975, 1972, 1971, 1970, 1969, 1967, 1966, 1965, 1964, 1963, 1962, 1961, 1960, 1958, 1957, 1956, 1955, 1954, 1952, 1951, 1950, 1949, 1948, 1947, 1946, 1945, 1944, 1942, 1940, 1939, 1938, 1937, 1936, 1935, 1934, 1933, 1932, 1931, 1930, 1929, 1928, 1927, 1926, 1925, 1924, 1923, 1921, 1920
3072 E 61ST	2014, 2009, 2006, 2004, 2003, 2001, 2000, 1999, 1996, 1995, 1994, 1992, 1991, 1990, 1986, 1985, 1980, 1976, 1975, 1972, 1970, 1969, 1967, 1966, 1965, 1964, 1963, 1961, 1960, 1958, 1957, 1956, 1955, 1954, 1952, 1951, 1950, 1949, 1948, 1947, 1946, 1945, 1944, 1942, 1940, 1939, 1938, 1937, 1936, 1935, 1934, 1933, 1932, 1931, 1930, 1929, 1928, 1927, 1926, 1925, 1924, 1923, 1921, 1920
3072A E 60TH PL	2014, 2009, 2006, 2004, 2003, 2001, 2000, 1999, 1996, 1995, 1994, 1992, 1991, 1986, 1985, 1981, 1980, 1976, 1975, 1972, 1971, 1970, 1969, 1967, 1966, 1965, 1964, 1963, 1962, 1961, 1960, 1958, 1957, 1956, 1955, 1954, 1952, 1951, 1950, 1949, 1948, 1947, 1946, 1945, 1944, 1942, 1940, 1939, 1938, 1937, 1936, 1935, 1934, 1933, 1932, 1931, 1930, 1929, 1928, 1927, 1926, 1925, 1924, 1923, 1921, 1920

Address Researched	Address Not Identified in Research Source
3073 60TH PL	2014, 2009, 2006, 2004, 2003, 2001, 2000, 1999, 1996, 1995, 1994, 1992, 1991, 1990, 1986, 1985, 1981, 1980, 1975, 1972, 1971, 1970, 1969, 1967, 1966, 1965, 1964, 1963, 1962, 1961, 1960, 1958, 1957, 1956, 1955, 1954, 1952, 1951, 1950, 1949, 1948, 1947, 1946, 1945, 1944, 1942, 1940, 1939, 1938, 1937, 1936, 1935, 1934, 1933, 1932, 1931, 1930, 1929, 1928, 1927, 1926, 1925, 1924, 1923, 1921, 1920
3073 60TH PL E	2014, 2009, 2006, 2004, 2003, 2001, 1999, 1996, 1995, 1994, 1992, 1991, 1990, 1986, 1985, 1981, 1980, 1976, 1975, 1972, 1971, 1970, 1969, 1967, 1966, 1965, 1964, 1963, 1962, 1961, 1960, 1958, 1957, 1956, 1955, 1954, 1952, 1950, 1949, 1948, 1947, 1946, 1945, 1944, 1942, 1940, 1939, 1938, 1937, 1936, 1935, 1934, 1933, 1932, 1931, 1930, 1929, 1928, 1927, 1926, 1925, 1924, 1923, 1921, 1920
3073 61ST ST	2014, 2009, 2006, 2004, 2003, 2001, 2000, 1999, 1996, 1995, 1994, 1992, 1991, 1990, 1986, 1985, 1981, 1980, 1975, 1972, 1971, 1970, 1969, 1967, 1966, 1965, 1964, 1963, 1962, 1961, 1960, 1958, 1957, 1956, 1955, 1954, 1952, 1951, 1950, 1949, 1948, 1947, 1946, 1945, 1944, 1942, 1940, 1939, 1938, 1937, 1936, 1935, 1934, 1933, 1932, 1931, 1930, 1929, 1928, 1927, 1926, 1925, 1924, 1923, 1921, 1920
3073 E 60TH PL	2014, 2009, 2004, 2003, 2001, 2000, 1999, 1996, 1995, 1994, 1992, 1991, 1985, 1980, 1976, 1975, 1972, 1970, 1969, 1966, 1965, 1964, 1963, 1961, 1960, 1957, 1956, 1955, 1954, 1952, 1951, 1950, 1949, 1948, 1947, 1946, 1945, 1944, 1942, 1940, 1939, 1938, 1937, 1936, 1935, 1934, 1933, 1932, 1931, 1930, 1929, 1928, 1927, 1926, 1925, 1924, 1923, 1921, 1920
3073 E 60TH PL	2006, 2003, 2001, 2000, 1996, 1995, 1992, 1991, 1990, 1986, 1985, 1981, 1980, 1976, 1975, 1972, 1971, 1970, 1969, 1967, 1966, 1965, 1964, 1963, 1962, 1961, 1960, 1958, 1957, 1956, 1955, 1954, 1952, 1951, 1950, 1949, 1948, 1947, 1946, 1945, 1944, 1942, 1940, 1939, 1938, 1937, 1936, 1935, 1934, 1933, 1932, 1931, 1930, 1929, 1928, 1927, 1926, 1925, 1924, 1923, 1921, 1920
3073 E 61ST	2014, 2009, 2006, 2004, 2003, 2001, 2000, 1999, 1996, 1995, 1994, 1992, 1991, 1990, 1986, 1985, 1980, 1976, 1975, 1972, 1971, 1970, 1969, 1967, 1966, 1965, 1964, 1963, 1961, 1960, 1958, 1957, 1956, 1955, 1954, 1952, 1951, 1950, 1949, 1948, 1947, 1946, 1945, 1944, 1942, 1940, 1939, 1938, 1937, 1936, 1935, 1934, 1933, 1932, 1931, 1930, 1929, 1928, 1927, 1926, 1925, 1924, 1923, 1921, 1920
3073 E 61ST ST	2014, 2009, 2006, 2004, 2003, 2001, 2000, 1999, 1996, 1995, 1994, 1992, 1991, 1990, 1986, 1985, 1981, 1980, 1976, 1975, 1972, 1971, 1970, 1969, 1967, 1966, 1965, 1964, 1963, 1962, 1961, 1960, 1957, 1956, 1955, 1954, 1952, 1951, 1950, 1949, 1948, 1947, 1946, 1945, 1944, 1942, 1940, 1939, 1938, 1937, 1936, 1935, 1934, 1933, 1932, 1931, 1930, 1929, 1928, 1927, 1926, 1925, 1924, 1923, 1921, 1920
3074 BELGRAVE AVE	2014, 2009, 2006, 2004, 2003, 2001, 2000, 1999, 1996, 1995, 1994, 1992, 1991, 1990, 1986, 1985, 1980, 1975, 1972, 1971, 1970, 1969, 1967, 1966, 1965, 1964, 1963, 1962, 1961, 1960, 1958, 1957, 1956, 1955, 1954, 1952, 1950, 1949, 1948, 1947, 1946, 1945, 1944, 1942, 1940, 1939, 1938, 1937, 1936, 1935, 1934, 1933, 1932, 1931, 1930, 1929, 1928, 1927, 1926, 1925, 1924, 1923, 1921, 1920
3075 E 61ST ST	2014, 2009, 2006, 2004, 2003, 2001, 2000, 1999, 1996, 1995, 1994, 1992, 1991, 1990, 1986, 1985, 1981, 1980, 1976, 1975, 1972, 1971, 1970, 1969, 1966, 1965, 1964, 1963, 1962, 1961, 1960, 1958, 1957, 1956, 1955, 1954, 1952, 1951, 1950, 1949, 1948, 1947, 1946, 1945, 1944, 1942, 1940, 1939, 1938, 1937, 1936, 1935, 1934, 1933, 1932, 1931, 1930, 1929, 1928, 1927, 1926, 1925, 1924, 1923, 1921, 1920
3080 E 61ST ST	2014, 2009, 2006, 2004, 2003, 2001, 2000, 1999, 1996, 1995, 1994, 1992, 1991, 1990, 1986, 1985, 1981, 1980, 1976, 1975, 1972, 1971, 1970, 1969, 1966, 1965, 1964, 1963, 1962, 1961, 1960, 1958, 1957, 1956, 1955, 1954, 1952, 1951, 1950, 1949, 1948, 1947, 1946, 1945, 1944, 1942, 1940, 1939, 1938, 1937, 1936, 1935, 1934, 1933, 1932, 1931, 1930, 1929, 1928, 1927, 1926, 1925, 1924, 1923, 1921, 1920

Address Researched	Address Not Identified in Research Source
3081 60TH PL	2014, 2009, 2006, 2004, 2003, 2001, 2000, 1999, 1996, 1995, 1994, 1992, 1991, 1990, 1986, 1985, 1981, 1980, 1975, 1972, 1971, 1970, 1969, 1967, 1966, 1965, 1964, 1963, 1962, 1961, 1960, 1958, 1957, 1956, 1955, 1954, 1952, 1951, 1950, 1949, 1948, 1947, 1946, 1945, 1944, 1942, 1940, 1939, 1938, 1937, 1936, 1935, 1934, 1933, 1932, 1931, 1930, 1929, 1928, 1927, 1926, 1925, 1924, 1923, 1921, 1920
3081 60TH PL E	2014, 2009, 2006, 2004, 2003, 2001, 2000, 1999, 1996, 1995, 1994, 1992, 1991, 1990, 1986, 1985, 1981, 1980, 1976, 1975, 1972, 1971, 1970, 1969, 1967, 1966, 1965, 1964, 1963, 1962, 1961, 1960, 1958, 1957, 1956, 1955, 1954, 1952, 1950, 1949, 1948, 1947, 1946, 1945, 1944, 1942, 1940, 1939, 1938, 1937, 1936, 1935, 1934, 1933, 1932, 1931, 1930, 1929, 1928, 1927, 1926, 1925, 1924, 1923, 1921, 1920
3081 E 60TH PL	2014, 2009, 2004, 2003, 2001, 2000, 1999, 1996, 1995, 1994, 1992, 1991, 1985, 1980, 1976, 1975, 1972, 1970, 1969, 1966, 1965, 1964, 1963, 1961, 1960, 1957, 1956, 1955, 1954, 1952, 1951, 1950, 1949, 1948, 1947, 1946, 1945, 1944, 1942, 1940, 1939, 1938, 1937, 1936, 1935, 1934, 1932, 1931, 1930, 1929, 1928, 1927, 1926, 1925, 1924, 1923, 1921, 1920
3081 E 60TH PL	2006, 2003, 2001, 2000, 1996, 1995, 1994, 1992, 1991, 1990, 1986, 1985, 1981, 1980, 1976, 1975, 1972, 1971, 1970, 1969, 1967, 1966, 1965, 1964, 1963, 1962, 1961, 1960, 1958, 1957, 1956, 1955, 1954, 1952, 1951, 1950, 1949, 1948, 1947, 1946, 1945, 1944, 1942, 1940, 1939, 1938, 1937, 1936, 1935, 1934, 1933, 1932, 1931, 1930, 1929, 1928, 1927, 1926, 1925, 1924, 1923, 1921, 1920
3083 60TH PL E	2014, 2009, 2006, 2004, 2003, 2001, 2000, 1999, 1996, 1995, 1994, 1992, 1991, 1990, 1986, 1985, 1981, 1980, 1976, 1975, 1972, 1971, 1970, 1969, 1967, 1966, 1965, 1964, 1963, 1962, 1961, 1960, 1958, 1957, 1956, 1955, 1954, 1952, 1950, 1949, 1948, 1947, 1946, 1945, 1944, 1942, 1940, 1939, 1938, 1937, 1936, 1935, 1934, 1933, 1932, 1931, 1930, 1929, 1928, 1927, 1926, 1925, 1924, 1923, 1921, 1920
3083 E 60TH PL	2014, 2009, 2004, 2003, 2001, 2000, 1999, 1996, 1995, 1994, 1992, 1991, 1990, 1986, 1985, 1981, 1980, 1976, 1975, 1972, 1971, 1970, 1969, 1966, 1965, 1964, 1963, 1962, 1961, 1960, 1957, 1956, 1955, 1954, 1952, 1951, 1950, 1949, 1948, 1947, 1946, 1945, 1944, 1942, 1940, 1939, 1938, 1937, 1936, 1935, 1934, 1933, 1932, 1931, 1930, 1929, 1928, 1927, 1926, 1925, 1924, 1923, 1921, 1920
3083 E 60TH PL	2006, 2003, 2001, 2000, 1999, 1996, 1995, 1994, 1992, 1991, 1990, 1986, 1985, 1981, 1980, 1976, 1975, 1972, 1971, 1970, 1969, 1967, 1966, 1965, 1964, 1963, 1962, 1961, 1960, 1958, 1957, 1956, 1955, 1954, 1952, 1951, 1950, 1949, 1948, 1947, 1946, 1945, 1944, 1942, 1940, 1939, 1938, 1937, 1936, 1935, 1934, 1933, 1932, 1931, 1930, 1929, 1928, 1927, 1926, 1925, 1924, 1923, 1921, 1920
3085 60TH PL E	2014, 2009, 2006, 2004, 2003, 2001, 1999, 1996, 1995, 1994, 1992, 1991, 1990, 1986, 1985, 1981, 1980, 1976, 1975, 1972, 1971, 1970, 1969, 1967, 1966, 1965, 1964, 1963, 1962, 1961, 1960, 1958, 1957, 1956, 1955, 1954, 1952, 1951, 1950, 1949, 1948, 1947, 1946, 1945, 1944, 1942, 1940, 1939, 1938, 1937, 1936, 1935, 1934, 1933, 1932, 1931, 1930, 1929, 1928, 1927, 1926, 1925, 1924, 1923, 1921, 1920
3085 E 60TH PL	2014, 2009, 2004, 2003, 2001, 2000, 1999, 1996, 1995, 1994, 1992, 1991, 1990, 1986, 1985, 1980, 1976, 1975, 1972, 1971, 1970, 1969, 1967, 1966, 1965, 1964, 1963, 1962, 1961, 1960, 1958, 1957, 1956, 1955, 1954, 1952, 1951, 1950, 1949, 1948, 1947, 1946, 1945, 1944, 1942, 1940, 1939, 1938, 1937, 1936, 1935, 1934, 1933, 1932, 1931, 1930, 1929, 1928, 1927, 1926, 1925, 1924, 1923, 1921, 1920
3085 E 60TH PL	2006, 2003, 2001, 2000, 1996, 1995, 1994, 1992, 1991, 1990, 1986, 1985, 1981, 1980, 1976, 1975, 1972, 1971, 1970, 1969, 1967, 1966, 1965, 1964, 1963, 1962, 1961, 1960, 1958, 1957, 1956, 1955, 1954, 1952, 1951, 1950, 1949, 1948, 1947, 1946, 1945, 1944, 1942, 1940, 1939, 1938, 1937, 1936, 1935, 1934, 1933, 1932, 1931, 1930, 1929, 1928, 1927, 1926, 1925, 1924, 1923, 1921, 1920

Address Researched	Address Not Identified in Research Source
3100 W SLAUSON AVE	2014, 2009, 2006, 2004, 2003, 2001, 2000, 1999, 1996, 1995, 1992, 1991, 1990, 1986, 1985, 1981, 1980, 1976, 1975, 1972, 1971, 1970, 1969, 1967, 1966, 1965, 1964, 1963, 1962, 1961, 1960, 1958, 1957, 1956, 1955, 1954, 1952, 1951, 1950, 1949, 1948, 1947, 1946, 1945, 1944, 1942, 1940, 1939, 1938, 1937, 1936, 1935, 1934, 1933, 1932, 1931, 1930, 1929, 1928, 1927, 1926, 1925, 1924, 1923, 1921, 1920
3100 W SLAUSON AVE	2014, 2009, 2006, 2004, 2003, 2001, 2000, 1996, 1995, 1994, 1992, 1991, 1990, 1986, 1985, 1981, 1980, 1976, 1975, 1972, 1971, 1970, 1969, 1967, 1966, 1965, 1964, 1963, 1962, 1961, 1960, 1958, 1957, 1956, 1955, 1954, 1952, 1951, 1950, 1949, 1948, 1947, 1946, 1945, 1944, 1942, 1940, 1939, 1938, 1937, 1936, 1935, 1934, 1933, 1932, 1931, 1930, 1929, 1928, 1927, 1926, 1925, 1924, 1923, 1921, 1920
3100 W SLAUSON AVE	2014, 2006, 2003, 2001, 2000, 1999, 1996, 1995, 1994, 1992, 1991, 1990, 1986, 1985, 1981, 1980, 1976, 1975, 1972, 1971, 1970, 1969, 1967, 1966, 1965, 1964, 1963, 1962, 1961, 1960, 1958, 1957, 1956, 1955, 1954, 1952, 1951, 1950, 1949, 1948, 1947, 1946, 1945, 1944, 1942, 1940, 1939, 1938, 1937, 1936, 1935, 1934, 1933, 1932, 1931, 1930, 1929, 1928, 1927, 1926, 1925, 1924, 1923, 1921, 1920
3100 W SLAUSON AVE	2009, 2006, 2004, 2003, 2001, 2000, 1999, 1996, 1995, 1994, 1992, 1991, 1990, 1986, 1985, 1981, 1980, 1976, 1975, 1972, 1971, 1970, 1969, 1967, 1966, 1965, 1964, 1963, 1962, 1961, 1960, 1958, 1957, 1956, 1955, 1954, 1952, 1951, 1950, 1949, 1948, 1947, 1946, 1945, 1944, 1942, 1940, 1939, 1938, 1937, 1936, 1935, 1934, 1933, 1932, 1931, 1930, 1929, 1928, 1927, 1926, 1925, 1924, 1923, 1921, 1920
3152 E 61ST ST	2014, 2009, 2006, 2003, 2001, 2000, 1999, 1996, 1995, 1994, 1992, 1991, 1990, 1986, 1985, 1981, 1980, 1976, 1975, 1972, 1971, 1970, 1969, 1967, 1966, 1965, 1964, 1963, 1962, 1961, 1960, 1958, 1957, 1956, 1955, 1954, 1952, 1951, 1950, 1949, 1948, 1947, 1946, 1945, 1944, 1942, 1940, 1939, 1938, 1937, 1936, 1935, 1934, 1933, 1932, 1931, 1930, 1929, 1928, 1927, 1926, 1925, 1924, 1923, 1921, 1920
5933 STATE ST	2006, 2004, 2003, 2001, 2000, 1999, 1996, 1995, 1994, 1992, 1991, 1990, 1986, 1985, 1981, 1980, 1976, 1975, 1972, 1971, 1970, 1969, 1967, 1966, 1965, 1964, 1963, 1962, 1961, 1960, 1958, 1957, 1956, 1955, 1954, 1952, 1951, 1950, 1949, 1948, 1947, 1946, 1945, 1944, 1942, 1940, 1939, 1938, 1937, 1936, 1935, 1934, 1933, 1932, 1931, 1930, 1929, 1928, 1927, 1926, 1925, 1924, 1923, 1921, 1920
5935 STATE ST	2006, 2004, 2003, 2001, 2000, 1999, 1996, 1995, 1994, 1992, 1991, 1990, 1986, 1985, 1981, 1980, 1976, 1975, 1972, 1971, 1970, 1969, 1967, 1966, 1965, 1964, 1963, 1962, 1961, 1960, 1958, 1957, 1956, 1955, 1954, 1952, 1951, 1950, 1949, 1948, 1947, 1946, 1945, 1944, 1942, 1940, 1939, 1938, 1937, 1936, 1935, 1934, 1933, 1932, 1931, 1930, 1929, 1928, 1927, 1926, 1925, 1924, 1923, 1921, 1920
5937 STATE ST	2009, 2006, 2004, 2003, 2001, 2000, 1999, 1996, 1995, 1994, 1992, 1991, 1990, 1986, 1985, 1981, 1980, 1976, 1975, 1972, 1971, 1970, 1969, 1967, 1966, 1965, 1964, 1963, 1962, 1961, 1960, 1958, 1957, 1956, 1955, 1954, 1952, 1951, 1950, 1949, 1948, 1947, 1946, 1945, 1944, 1942, 1940, 1939, 1938, 1937, 1936, 1935, 1934, 1933, 1932, 1931, 1930, 1929, 1928, 1927, 1926, 1925, 1924, 1923, 1921, 1920
5943 STATE ST	2006, 2004, 2003, 2001, 2000, 1999, 1996, 1995, 1994, 1992, 1991, 1990, 1986, 1985, 1981, 1980, 1976, 1975, 1972, 1971, 1970, 1969, 1967, 1966, 1965, 1964, 1963, 1962, 1961, 1960, 1958, 1957, 1956, 1955, 1954, 1952, 1951, 1950, 1949, 1948, 1947, 1946, 1945, 1944, 1942, 1940, 1939, 1938, 1937, 1936, 1935, 1934, 1933, 1932, 1931, 1930, 1929, 1928, 1927, 1926, 1925, 1924, 1923, 1921, 1920

Address Researched	Address Not Identified in Research Source
5945 STATE ST	2009, 2006, 2004, 2003, 2001, 2000, 1999, 1996, 1995, 1994, 1992, 1991, 1990, 1986, 1985, 1981, 1980, 1976, 1975, 1972, 1971, 1970, 1969, 1967, 1966, 1965, 1964, 1963, 1962, 1961, 1960, 1958, 1957, 1956, 1955, 1954, 1952, 1951, 1950, 1949, 1948, 1947, 1946, 1945, 1944, 1942, 1940, 1939, 1938, 1937, 1936, 1935, 1934, 1933, 1932, 1931, 1930, 1929, 1928, 1927, 1926, 1925, 1924, 1923, 1921, 1920
5950 S BOYLE AVE	2014, 2009, 2006, 2004, 2003, 2001, 2000, 1999, 1996, 1995, 1994, 1992, 1991, 1990, 1986, 1985, 1980, 1975, 1972, 1969, 1967, 1966, 1963, 1961, 1960, 1957, 1956, 1955, 1954, 1952, 1951, 1950, 1949, 1948, 1947, 1946, 1945, 1944, 1942, 1940, 1939, 1938, 1937, 1936, 1935, 1934, 1933, 1932, 1931, 1930, 1929, 1928, 1927, 1926, 1925, 1924, 1923, 1921, 1920
5955 STATE	2014, 2009, 2006, 2004, 2003, 2001, 2000, 1999, 1996, 1995, 1994, 1992, 1991, 1986, 1985, 1981, 1980, 1976, 1975, 1972, 1970, 1969, 1966, 1965, 1964, 1963, 1961, 1960, 1958, 1957, 1956, 1955, 1954, 1952, 1951, 1950, 1949, 1948, 1947, 1946, 1945, 1944, 1942, 1940, 1939, 1938, 1937, 1936, 1935, 1934, 1933, 1932, 1931, 1930, 1929, 1928, 1927, 1926, 1925, 1924, 1923, 1921, 1920
5955 STATE ST	2014, 2009, 2006, 2004, 2003, 2001, 1999, 1996, 1995, 1994, 1992, 1991, 1990, 1986, 1985, 1981, 1980, 1975, 1972, 1971, 1970, 1969, 1967, 1966, 1965, 1964, 1963, 1962, 1961, 1960, 1957, 1956, 1955, 1954, 1952, 1951, 1950, 1949, 1948, 1947, 1946, 1945, 1944, 1942, 1940, 1939, 1938, 1937, 1936, 1935, 1934, 1933, 1932, 1931, 1930, 1929, 1928, 1927, 1926, 1925, 1924, 1923, 1921, 1920
5955 STATE ST	2014, 2009, 2006, 2004, 2003, 2001, 2000, 1996, 1995, 1992, 1991, 1990, 1986, 1985, 1981, 1980, 1976, 1975, 1972, 1971, 1970, 1969, 1967, 1966, 1965, 1964, 1963, 1962, 1961, 1960, 1958, 1957, 1956, 1955, 1954, 1952, 1951, 1950, 1949, 1948, 1947, 1946, 1945, 1944, 1942, 1940, 1939, 1938, 1937, 1936, 1935, 1934, 1933, 1932, 1931, 1930, 1929, 1928, 1927, 1926, 1925, 1924, 1923, 1921, 1920
6000 S BOYLE AV VERNON	2014, 2009, 2006, 2004, 2003, 2001, 2000, 1999, 1996, 1995, 1994, 1992, 1991, 1990, 1986, 1985, 1981, 1980, 1976, 1975, 1972, 1971, 1970, 1969, 1967, 1966, 1965, 1964, 1963, 1962, 1961, 1960, 1958, 1957, 1956, 1955, 1954, 1952, 1951, 1950, 1949, 1948, 1947, 1946, 1945, 1944, 1940, 1939, 1938, 1937, 1936, 1935, 1934, 1933, 1932, 1931, 1930, 1929, 1928, 1927, 1926, 1925, 1924, 1923, 1921, 1920
6000 S BOYLE AVE	2014, 2009, 2006, 2004, 2003, 2001, 2000, 1999, 1996, 1995, 1994, 1992, 1991, 1990, 1986, 1985, 1981, 1980, 1976, 1975, 1972, 1971, 1970, 1969, 1967, 1966, 1965, 1964, 1963, 1962, 1961, 1960, 1957, 1956, 1955, 1954, 1952, 1951, 1950, 1949, 1948, 1947, 1946, 1945, 1944, 1942, 1940, 1939, 1938, 1937, 1936, 1935, 1934, 1933, 1932, 1931, 1930, 1929, 1928, 1927, 1926, 1925, 1924, 1923, 1921, 1920
6001 STATE	2014, 2009, 2006, 2004, 2003, 2001, 2000, 1999, 1996, 1995, 1994, 1992, 1991, 1985, 1980, 1976, 1975, 1972, 1970, 1969, 1966, 1965, 1964, 1963, 1961, 1960, 1958, 1957, 1956, 1955, 1954, 1952, 1951, 1950, 1949, 1948, 1947, 1946, 1945, 1944, 1942, 1940, 1939, 1938, 1937, 1936, 1935, 1934, 1933, 1932, 1931, 1930, 1929, 1928, 1927, 1926, 1925, 1924, 1923, 1921, 1920
6001 STATE ST	2014, 2009, 2004, 2003, 2001, 1999, 1996, 1995, 1994, 1992, 1991, 1990, 1986, 1985, 1981, 1980, 1975, 1972, 1971, 1970, 1969, 1967, 1966, 1965, 1964, 1963, 1962, 1961, 1960, 1957, 1956, 1955, 1954, 1952, 1951, 1950, 1949, 1948, 1947, 1946, 1945, 1944, 1942, 1940, 1939, 1938, 1937, 1936, 1935, 1934, 1933, 1932, 1931, 1930, 1929, 1928, 1927, 1926, 1925, 1924, 1923, 1921, 1920
6001 STATE ST	2006, 2004, 2003, 2001, 2000, 1996, 1995, 1992, 1991, 1990, 1986, 1985, 1981, 1980, 1976, 1975, 1972, 1971, 1970, 1969, 1967, 1966, 1965, 1964, 1963, 1962, 1961, 1960, 1958, 1957, 1956, 1955, 1954, 1952, 1951, 1950, 1949, 1948, 1947, 1946, 1945, 1944, 1942, 1940, 1939, 1938, 1937, 1936, 1935, 1934, 1933, 1932, 1931, 1930, 1929, 1928, 1927, 1926, 1925, 1924, 1923, 1921, 1920

Address Researched	Address Not Identified in Research Source
6003 STATE ST	2014, 2009, 2006, 2004, 2003, 2001, 1999, 1996, 1995, 1994, 1992, 1991, 1990, 1986, 1985, 1981, 1980, 1976, 1975, 1972, 1971, 1970, 1969, 1967, 1966, 1965, 1964, 1963, 1962, 1961, 1960, 1957, 1956, 1955, 1954, 1952, 1950, 1949, 1948, 1947, 1946, 1945, 1944, 1942, 1940, 1939, 1938, 1937, 1936, 1935, 1934, 1933, 1932, 1931, 1930, 1929, 1928, 1927, 1926, 1925, 1924, 1923, 1921, 1920
6005 S BOYLE AVE	2014, 2009, 2006, 2004, 2003, 2001, 2000, 1999, 1996, 1995, 1994, 1992, 1991, 1990, 1986, 1985, 1981, 1980, 1976, 1975, 1972, 1971, 1970, 1969, 1967, 1966, 1965, 1964, 1963, 1962, 1961, 1960, 1958, 1957, 1956, 1955, 1954, 1952, 1951, 1950, 1949, 1948, 1947, 1946, 1945, 1944, 1942, 1940, 1939, 1938, 1937, 1936, 1935, 1934, 1933, 1932, 1931, 1930, 1928, 1927, 1926, 1925, 1924, 1923, 1921, 1920
6009 1/2 STATE	2014, 2009, 2006, 2004, 2003, 2001, 2000, 1999, 1996, 1995, 1994, 1992, 1991, 1990, 1985, 1981, 1980, 1976, 1975, 1972, 1971, 1970, 1969, 1967, 1966, 1965, 1964, 1963, 1962, 1961, 1960, 1958, 1957, 1956, 1955, 1954, 1952, 1951, 1950, 1949, 1948, 1947, 1946, 1945, 1944, 1942, 1940, 1939, 1938, 1937, 1936, 1935, 1934, 1933, 1932, 1931, 1930, 1929, 1928, 1927, 1926, 1925, 1924, 1923, 1921, 1920
6009 STATE	2014, 2009, 2006, 2004, 2003, 2001, 2000, 1999, 1996, 1995, 1994, 1992, 1991, 1986, 1985, 1981, 1980, 1976, 1975, 1972, 1971, 1970, 1969, 1966, 1965, 1964, 1963, 1961, 1960, 1958, 1957, 1956, 1955, 1954, 1952, 1951, 1950, 1949, 1948, 1947, 1946, 1945, 1944, 1942, 1940, 1939, 1938, 1937, 1936, 1935, 1934, 1933, 1932, 1931, 1930, 1929, 1928, 1927, 1926, 1925, 1924, 1923, 1921, 1920
6009 STATE ST	2014, 2009, 2004, 2003, 2001, 1999, 1996, 1995, 1994, 1992, 1991, 1990, 1986, 1985, 1981, 1980, 1976, 1975, 1972, 1971, 1970, 1969, 1967, 1966, 1965, 1964, 1963, 1962, 1961, 1960, 1957, 1956, 1955, 1954, 1952, 1951, 1950, 1949, 1948, 1947, 1946, 1945, 1944, 1942, 1940, 1939, 1938, 1937, 1936, 1935, 1934, 1933, 1932, 1931, 1930, 1929, 1928, 1927, 1926, 1925, 1924, 1923, 1921, 1920
6009 STATE ST	2014, 2009, 2006, 2003, 2001, 2000, 1999, 1996, 1995, 1994, 1992, 1991, 1990, 1986, 1985, 1981, 1980, 1976, 1975, 1972, 1971, 1970, 1969, 1967, 1966, 1965, 1964, 1963, 1962, 1961, 1960, 1958, 1957, 1956, 1955, 1954, 1952, 1951, 1950, 1949, 1948, 1947, 1946, 1945, 1944, 1942, 1940, 1939, 1938, 1937, 1936, 1935, 1934, 1933, 1932, 1931, 1930, 1929, 1928, 1927, 1926, 1925, 1924, 1923, 1921, 1920
6013 STATE	2014, 2009, 2006, 2004, 2003, 2001, 2000, 1999, 1996, 1995, 1994, 1992, 1991, 1990, 1985, 1980, 1976, 1975, 1972, 1970, 1969, 1966, 1965, 1964, 1963, 1961, 1960, 1958, 1957, 1956, 1955, 1954, 1952, 1951, 1950, 1949, 1948, 1947, 1946, 1945, 1944, 1942, 1940, 1939, 1938, 1937, 1936, 1935, 1934, 1933, 1932, 1931, 1930, 1929, 1928, 1927, 1926, 1925, 1924, 1923, 1921, 1920
6013 STATE ST	2014, 2009, 2006, 2004, 2003, 2001, 1999, 1996, 1995, 1994, 1992, 1991, 1990, 1986, 1985, 1981, 1980, 1975, 1972, 1971, 1970, 1969, 1967, 1966, 1965, 1964, 1963, 1962, 1961, 1960, 1957, 1956, 1955, 1954, 1952, 1950, 1949, 1948, 1947, 1946, 1945, 1944, 1942, 1940, 1939, 1938, 1937, 1936, 1935, 1934, 1933, 1932, 1931, 1930, 1929, 1928, 1927, 1926, 1925, 1924, 1923, 1921, 1920
6015 STATE	2014, 2009, 2006, 2004, 2003, 2001, 2000, 1999, 1996, 1995, 1994, 1992, 1991, 1990, 1986, 1985, 1980, 1976, 1975, 1972, 1970, 1969, 1966, 1965, 1964, 1963, 1961, 1960, 1958, 1957, 1956, 1955, 1954, 1952, 1951, 1950, 1949, 1948, 1947, 1946, 1945, 1944, 1942, 1940, 1939, 1938, 1937, 1936, 1935, 1934, 1933, 1932, 1931, 1930, 1929, 1928, 1927, 1926, 1925, 1924, 1923, 1921, 1920
6015 STATE ST	2014, 2009, 2004, 2003, 2001, 1999, 1996, 1995, 1994, 1992, 1991, 1990, 1986, 1985, 1981, 1980, 1975, 1972, 1971, 1970, 1969, 1967, 1966, 1965, 1964, 1963, 1962, 1961, 1960, 1957, 1956, 1955, 1954, 1952, 1950, 1949, 1948, 1947, 1946, 1945, 1944, 1942, 1940, 1939, 1938, 1937, 1936, 1935, 1934, 1933, 1932, 1931, 1930, 1929, 1928, 1927, 1926, 1925, 1924, 1923, 1921, 1920

Address Researched	Address Not Identified in Research Source
6015 STATE ST	2006, 2003, 2001, 2000, 1996, 1995, 1992, 1991, 1990, 1986, 1985, 1981, 1980, 1976, 1975, 1972, 1971, 1970, 1969, 1967, 1966, 1965, 1964, 1963, 1962, 1961, 1960, 1958, 1957, 1956, 1955, 1954, 1952, 1951, 1950, 1949, 1948, 1947, 1946, 1945, 1944, 1942, 1940, 1939, 1938, 1937, 1936, 1935, 1934, 1933, 1932, 1931, 1930, 1929, 1928, 1927, 1926, 1925, 1924, 1923, 1921, 1920
6021 STATE	2014, 2009, 2006, 2004, 2003, 2001, 2000, 1999, 1996, 1995, 1994, 1992, 1991, 1990, 1986, 1985, 1980, 1976, 1975, 1972, 1971, 1970, 1969, 1967, 1966, 1965, 1964, 1963, 1962, 1961, 1960, 1958, 1957, 1956, 1955, 1954, 1952, 1951, 1950, 1949, 1948, 1947, 1946, 1945, 1944, 1942, 1940, 1939, 1938, 1937, 1936, 1935, 1934, 1933, 1932, 1931, 1930, 1929, 1928, 1927, 1926, 1925, 1924, 1923, 1921, 1920
6021 STATE ST	2014, 2009, 2006, 2004, 2003, 2001, 2000, 1999, 1996, 1995, 1994, 1992, 1991, 1990, 1986, 1985, 1981, 1980, 1975, 1972, 1971, 1970, 1969, 1967, 1966, 1965, 1964, 1963, 1962, 1961, 1960, 1958, 1957, 1956, 1955, 1954, 1952, 1951, 1950, 1949, 1948, 1947, 1946, 1945, 1944, 1942, 1940, 1939, 1938, 1937, 1936, 1935, 1934, 1933, 1932, 1931, 1930, 1929, 1928, 1927, 1926, 1925, 1924, 1923, 1921, 1920
6023 STATE	2014, 2009, 2006, 2004, 2003, 2001, 2000, 1999, 1996, 1995, 1994, 1992, 1991, 1990, 1985, 1981, 1980, 1976, 1975, 1972, 1971, 1970, 1969, 1967, 1966, 1965, 1964, 1963, 1962, 1961, 1960, 1958, 1957, 1956, 1955, 1954, 1952, 1951, 1950, 1949, 1948, 1947, 1946, 1945, 1944, 1942, 1940, 1939, 1938, 1937, 1936, 1935, 1934, 1933, 1932, 1931, 1930, 1929, 1928, 1927, 1926, 1925, 1924, 1923, 1921, 1920
6023 STATE ST	2014, 2009, 2004, 2003, 2001, 1999, 1996, 1995, 1994, 1992, 1991, 1990, 1986, 1985, 1981, 1980, 1976, 1975, 1972, 1971, 1970, 1969, 1967, 1966, 1965, 1964, 1963, 1962, 1961, 1960, 1958, 1957, 1956, 1955, 1954, 1952, 1950, 1949, 1948, 1947, 1946, 1945, 1944, 1942, 1940, 1939, 1938, 1937, 1936, 1935, 1934, 1933, 1932, 1931, 1930, 1929, 1928, 1927, 1926, 1925, 1924, 1923, 1921, 1920
6023 STATE ST	2006, 2004, 2003, 2001, 2000, 1996, 1995, 1992, 1991, 1990, 1986, 1985, 1981, 1980, 1976, 1975, 1972, 1971, 1970, 1969, 1967, 1966, 1965, 1964, 1963, 1962, 1961, 1960, 1958, 1957, 1956, 1955, 1954, 1952, 1951, 1950, 1949, 1948, 1947, 1946, 1945, 1944, 1942, 1940, 1939, 1938, 1937, 1936, 1935, 1934, 1933, 1932, 1931, 1930, 1929, 1928, 1927, 1926, 1925, 1924, 1923, 1921, 1920
6025 STATE ST	2006, 2003, 2001, 2000, 1996, 1995, 1994, 1992, 1991, 1990, 1986, 1985, 1981, 1980, 1976, 1975, 1972, 1971, 1970, 1969, 1967, 1966, 1965, 1964, 1963, 1962, 1961, 1960, 1958, 1957, 1956, 1955, 1954, 1952, 1951, 1950, 1949, 1948, 1947, 1946, 1945, 1944, 1942, 1940, 1939, 1938, 1937, 1936, 1935, 1934, 1933, 1932, 1931, 1930, 1929, 1928, 1927, 1926, 1925, 1924, 1923, 1921, 1920
6025 STATE ST	2014, 2009, 2004, 2003, 2001, 2000, 1999, 1996, 1995, 1994, 1992, 1991, 1990, 1986, 1985, 1981, 1980, 1976, 1975, 1972, 1971, 1970, 1969, 1967, 1966, 1965, 1964, 1963, 1962, 1961, 1960, 1957, 1956, 1955, 1954, 1952, 1950, 1949, 1948, 1947, 1946, 1945, 1944, 1942, 1940, 1939, 1938, 1937, 1936, 1935, 1934, 1933, 1932, 1931, 1930, 1929, 1928, 1927, 1926, 1925, 1924, 1923, 1921, 1920
6029 STATE ST	2014, 2009, 2004, 2003, 2001, 1999, 1996, 1995, 1994, 1992, 1991, 1990, 1986, 1985, 1981, 1980, 1976, 1975, 1972, 1971, 1970, 1969, 1967, 1966, 1965, 1964, 1963, 1962, 1961, 1960, 1958, 1957, 1956, 1955, 1954, 1952, 1951, 1950, 1949, 1948, 1947, 1946, 1945, 1944, 1942, 1940, 1939, 1938, 1937, 1936, 1935, 1934, 1933, 1932, 1931, 1930, 1929, 1928, 1927, 1926, 1925, 1924, 1923, 1921, 1920
6029 STATE ST	2006, 2003, 2001, 2000, 1996, 1995, 1994, 1992, 1991, 1990, 1986, 1985, 1981, 1980, 1976, 1975, 1972, 1971, 1970, 1969, 1967, 1966, 1965, 1964, 1963, 1962, 1961, 1960, 1958, 1957, 1956, 1955, 1954, 1952, 1951, 1950, 1949, 1948, 1947, 1946, 1945, 1944, 1942, 1940, 1939, 1938, 1937, 1936, 1935, 1934, 1933, 1932, 1931, 1930, 1929, 1928, 1927, 1926, 1925, 1924, 1923, 1921, 1920

Address Researched	Address Not Identified in Research Source
6031 STATE	2014, 2009, 2006, 2004, 2003, 2001, 2000, 1999, 1996, 1995, 1994, 1992, 1991, 1990, 1986, 1985, 1980, 1976, 1975, 1972, 1971, 1970, 1969, 1967, 1966, 1965, 1964, 1963, 1962, 1961, 1960, 1958, 1957, 1956, 1955, 1954, 1952, 1951, 1950, 1949, 1948, 1947, 1946, 1945, 1944, 1942, 1940, 1939, 1938, 1937, 1936, 1935, 1934, 1933, 1932, 1931, 1930, 1929, 1928, 1927, 1926, 1925, 1924, 1923, 1921, 1920
6031 STATE ST	2014, 2009, 2004, 2003, 2001, 1999, 1996, 1995, 1994, 1992, 1991, 1990, 1986, 1985, 1981, 1980, 1976, 1975, 1972, 1971, 1970, 1969, 1967, 1966, 1965, 1964, 1963, 1962, 1961, 1960, 1958, 1957, 1956, 1955, 1954, 1952, 1951, 1950, 1949, 1948, 1947, 1946, 1945, 1944, 1942, 1940, 1939, 1938, 1937, 1936, 1935, 1934, 1933, 1932, 1931, 1930, 1929, 1928, 1927, 1926, 1925, 1924, 1923, 1921, 1920
6031 STATE ST	2009, 2006, 2003, 2001, 2000, 1999, 1996, 1995, 1994, 1992, 1991, 1990, 1986, 1985, 1981, 1980, 1976, 1975, 1972, 1971, 1970, 1969, 1967, 1966, 1965, 1964, 1963, 1962, 1961, 1960, 1958, 1957, 1956, 1955, 1954, 1952, 1951, 1950, 1949, 1948, 1947, 1946, 1945, 1944, 1942, 1940, 1939, 1938, 1937, 1936, 1935, 1934, 1933, 1932, 1931, 1930, 1929, 1928, 1927, 1926, 1925, 1924, 1923, 1921, 1920
6034 STATE ST	2014, 2009, 2004, 2003, 2001, 2000, 1999, 1996, 1995, 1994, 1992, 1991, 1990, 1986, 1985, 1981, 1980, 1975, 1972, 1971, 1970, 1969, 1967, 1966, 1965, 1964, 1963, 1962, 1961, 1960, 1958, 1957, 1956, 1955, 1954, 1952, 1951, 1950, 1949, 1948, 1947, 1946, 1945, 1944, 1942, 1940, 1939, 1938, 1937, 1936, 1935, 1934, 1933, 1932, 1931, 1930, 1929, 1928, 1927, 1926, 1925, 1924, 1923, 1921, 1920
6035 STATE ST	2014, 2009, 2006, 2004, 2003, 2001, 2000, 1999, 1996, 1995, 1994, 1992, 1991, 1990, 1986, 1985, 1981, 1980, 1976, 1975, 1972, 1971, 1970, 1969, 1967, 1966, 1965, 1964, 1963, 1962, 1961, 1960, 1957, 1956, 1955, 1954, 1952, 1951, 1950, 1949, 1948, 1947, 1946, 1945, 1944, 1942, 1940, 1939, 1938, 1937, 1936, 1935, 1934, 1933, 1932, 1931, 1930, 1929, 1928, 1927, 1926, 1925, 1924, 1923, 1921, 1920
6050 S BOYLE AVE	2009, 2006, 2004, 2003, 2001, 2000, 1999, 1996, 1995, 1994, 1992, 1991, 1990, 1986, 1985, 1981, 1980, 1976, 1975, 1972, 1971, 1970, 1969, 1967, 1966, 1965, 1964, 1963, 1962, 1961, 1960, 1958, 1957, 1956, 1955, 1954, 1952, 1951, 1950, 1949, 1948, 1947, 1946, 1945, 1944, 1942, 1940, 1939, 1938, 1937, 1936, 1935, 1934, 1933, 1932, 1931, 1930, 1929, 1928, 1927, 1926, 1925, 1924, 1923, 1921, 1920
6051 STATE	2014, 2009, 2006, 2004, 2003, 2001, 2000, 1999, 1996, 1995, 1994, 1992, 1991, 1990, 1985, 1980, 1976, 1975, 1972, 1970, 1969, 1966, 1965, 1964, 1963, 1961, 1960, 1958, 1957, 1956, 1955, 1954, 1952, 1951, 1950, 1949, 1948, 1947, 1946, 1945, 1944, 1942, 1940, 1939, 1938, 1937, 1936, 1935, 1934, 1933, 1932, 1931, 1930, 1929, 1928, 1927, 1926, 1925, 1924, 1923, 1921, 1920
6051 STATE ST	2014, 2009, 2004, 2003, 2001, 1999, 1996, 1995, 1994, 1992, 1991, 1990, 1986, 1985, 1981, 1980, 1976, 1975, 1972, 1971, 1970, 1969, 1967, 1966, 1965, 1964, 1963, 1962, 1961, 1960, 1958, 1957, 1956, 1955, 1954, 1952, 1950, 1949, 1948, 1947, 1946, 1945, 1944, 1942, 1940, 1939, 1938, 1937, 1936, 1935, 1934, 1933, 1932, 1931, 1930, 1929, 1928, 1927, 1926, 1925, 1924, 1923, 1921, 1920
6051 STATE ST	2014, 2006, 2003, 2001, 2000, 1996, 1995, 1992, 1991, 1990, 1986, 1985, 1981, 1980, 1976, 1975, 1972, 1971, 1970, 1969, 1967, 1966, 1965, 1964, 1963, 1962, 1961, 1960, 1958, 1957, 1956, 1955, 1954, 1952, 1951, 1950, 1949, 1948, 1947, 1946, 1945, 1944, 1942, 1940, 1939, 1938, 1937, 1936, 1935, 1934, 1933, 1932, 1931, 1930, 1929, 1928, 1927, 1926, 1925, 1924, 1923, 1921, 1920
6057 STATE	2014, 2009, 2006, 2004, 2003, 2001, 2000, 1999, 1996, 1995, 1994, 1992, 1991, 1985, 1980, 1976, 1975, 1972, 1970, 1969, 1966, 1965, 1964, 1963, 1961, 1960, 1958, 1957, 1956, 1955, 1954, 1952, 1951, 1950, 1949, 1948, 1947, 1946, 1945, 1944, 1942, 1940, 1939, 1938, 1937, 1936, 1935, 1934, 1933, 1932, 1931, 1930, 1929, 1928, 1927, 1926, 1925, 1924, 1923, 1921, 1920

Address Researched	Address Not Identified in Research Source
6057 STATE ST	2014, 2009, 2004, 2003, 2001, 1999, 1996, 1995, 1994, 1992, 1991, 1990, 1986, 1985, 1981, 1980, 1975, 1972, 1971, 1970, 1969, 1967, 1966, 1965, 1964, 1963, 1962, 1961, 1960, 1957, 1956, 1955, 1954, 1952, 1950, 1949, 1948, 1947, 1946, 1945, 1944, 1942, 1940, 1939, 1938, 1937, 1936, 1935, 1934, 1933, 1932, 1931, 1930, 1929, 1928, 1927, 1926, 1925, 1924, 1923, 1921, 1920
6057 STATE ST	2009, 2006, 2003, 2001, 2000, 1999, 1996, 1995, 1992, 1991, 1990, 1986, 1985, 1981, 1980, 1976, 1975, 1972, 1971, 1970, 1969, 1967, 1966, 1965, 1964, 1963, 1962, 1961, 1960, 1958, 1957, 1956, 1955, 1954, 1952, 1951, 1950, 1949, 1948, 1947, 1946, 1945, 1944, 1942, 1940, 1939, 1938, 1937, 1936, 1935, 1934, 1933, 1932, 1931, 1930, 1929, 1928, 1927, 1926, 1925, 1924, 1923, 1921, 1920
6059 STATE	2014, 2009, 2006, 2004, 2003, 2001, 2000, 1999, 1996, 1995, 1994, 1992, 1991, 1990, 1986, 1985, 1980, 1976, 1975, 1972, 1971, 1970, 1969, 1967, 1966, 1965, 1964, 1963, 1962, 1961, 1960, 1958, 1957, 1956, 1955, 1954, 1952, 1951, 1950, 1949, 1948, 1947, 1946, 1945, 1944, 1942, 1940, 1939, 1938, 1937, 1936, 1935, 1934, 1933, 1932, 1931, 1930, 1929, 1928, 1927, 1926, 1925, 1924, 1923, 1921, 1920
6061 STATE ST	2014, 2009, 2004, 2003, 2001, 1999, 1996, 1995, 1994, 1992, 1991, 1990, 1986, 1985, 1981, 1980, 1976, 1975, 1972, 1971, 1970, 1969, 1967, 1966, 1965, 1964, 1963, 1962, 1961, 1960, 1958, 1957, 1956, 1955, 1954, 1952, 1950, 1949, 1948, 1947, 1946, 1945, 1944, 1942, 1940, 1939, 1938, 1937, 1936, 1935, 1934, 1933, 1932, 1931, 1930, 1929, 1928, 1927, 1926, 1925, 1924, 1923, 1921, 1920
6061 STATE ST	2014, 2009, 2006, 2003, 2001, 2000, 1999, 1996, 1995, 1994, 1992, 1991, 1990, 1986, 1985, 1981, 1980, 1976, 1975, 1972, 1971, 1970, 1969, 1967, 1966, 1965, 1964, 1963, 1962, 1961, 1960, 1958, 1957, 1956, 1955, 1954, 1952, 1951, 1950, 1949, 1948, 1947, 1946, 1945, 1944, 1942, 1940, 1939, 1938, 1937, 1936, 1935, 1934, 1933, 1932, 1931, 1930, 1929, 1928, 1927, 1926, 1925, 1924, 1923, 1921, 1920
6063 STATE ST	2014, 2009, 2006, 2004, 2003, 2001, 2000, 1999, 1996, 1995, 1994, 1992, 1991, 1990, 1986, 1985, 1981, 1980, 1976, 1975, 1972, 1971, 1970, 1969, 1967, 1966, 1965, 1964, 1963, 1962, 1961, 1960, 1958, 1957, 1956, 1955, 1954, 1952, 1950, 1949, 1948, 1947, 1946, 1945, 1944, 1942, 1940, 1939, 1938, 1937, 1936, 1935, 1934, 1933, 1932, 1931, 1930, 1929, 1928, 1927, 1926, 1925, 1924, 1923, 1921, 1920
6065 STATE ST	2014, 2009, 2004, 2003, 2001, 2000, 1999, 1996, 1995, 1994, 1992, 1991, 1990, 1986, 1985, 1981, 1980, 1975, 1972, 1971, 1970, 1969, 1967, 1966, 1965, 1964, 1963, 1962, 1961, 1960, 1957, 1956, 1955, 1954, 1952, 1951, 1950, 1949, 1948, 1947, 1946, 1945, 1944, 1942, 1940, 1939, 1938, 1937, 1936, 1935, 1934, 1933, 1932, 1931, 1930, 1929, 1928, 1927, 1926, 1925, 1924, 1923, 1921, 1920
6065 STATE ST	2006, 2003, 2001, 2000, 1999, 1996, 1995, 1994, 1992, 1991, 1990, 1986, 1985, 1981, 1980, 1976, 1975, 1972, 1971, 1970, 1969, 1967, 1966, 1965, 1964, 1963, 1962, 1961, 1960, 1958, 1957, 1956, 1955, 1954, 1952, 1951, 1950, 1949, 1948, 1947, 1946, 1945, 1944, 1942, 1940, 1939, 1938, 1937, 1936, 1935, 1934, 1933, 1932, 1931, 1930, 1929, 1928, 1927, 1926, 1925, 1924, 1923, 1921, 1920
6069 STATE	2014, 2009, 2006, 2004, 2003, 2001, 2000, 1999, 1996, 1995, 1994, 1992, 1991, 1986, 1985, 1981, 1980, 1976, 1975, 1972, 1971, 1970, 1969, 1967, 1966, 1965, 1964, 1963, 1961, 1960, 1958, 1957, 1956, 1955, 1954, 1952, 1951, 1950, 1949, 1948, 1947, 1946, 1945, 1944, 1942, 1940, 1939, 1938, 1937, 1936, 1935, 1934, 1933, 1932, 1931, 1930, 1929, 1928, 1927, 1926, 1925, 1924, 1923, 1921, 1920
6069 STATE ST	2014, 2009, 2006, 2004, 2003, 2001, 1999, 1996, 1995, 1994, 1992, 1991, 1990, 1986, 1985, 1981, 1980, 1975, 1972, 1971, 1970, 1969, 1967, 1966, 1965, 1964, 1963, 1962, 1961, 1960, 1957, 1956, 1955, 1954, 1952, 1950, 1949, 1948, 1947, 1946, 1945, 1944, 1942, 1940, 1939, 1938, 1937, 1936, 1935, 1934, 1933, 1932, 1931, 1930, 1929, 1928, 1927, 1926, 1925, 1924, 1923, 1921, 1920

Address Researched	Address Not Identified in Research Source
6069 STATE ST	2014, 2006, 2003, 2001, 2000, 1999, 1996, 1995, 1992, 1991, 1990, 1986, 1985, 1981, 1980, 1976, 1975, 1972, 1971, 1970, 1969, 1967, 1966, 1965, 1964, 1963, 1962, 1961, 1960, 1958, 1957, 1956, 1955, 1954, 1952, 1951, 1950, 1949, 1948, 1947, 1946, 1945, 1944, 1942, 1940, 1939, 1938, 1937, 1936, 1935, 1934, 1933, 1932, 1931, 1930, 1929, 1928, 1927, 1926, 1925, 1924, 1923, 1921, 1920
6071 STATE	2014, 2009, 2006, 2004, 2003, 2001, 2000, 1999, 1996, 1995, 1994, 1992, 1991, 1986, 1985, 1980, 1976, 1975, 1972, 1970, 1969, 1966, 1965, 1964, 1963, 1962, 1961, 1960, 1958, 1957, 1956, 1955, 1954, 1952, 1951, 1950, 1949, 1948, 1947, 1946, 1945, 1944, 1942, 1940, 1939, 1938, 1937, 1936, 1935, 1934, 1933, 1932, 1931, 1930, 1929, 1928, 1927, 1926, 1925, 1924, 1923, 1921, 1920
6071 STATE ST	2014, 2009, 2004, 2003, 2001, 1999, 1996, 1995, 1994, 1992, 1991, 1990, 1986, 1985, 1981, 1980, 1975, 1972, 1971, 1970, 1969, 1967, 1966, 1965, 1964, 1963, 1962, 1961, 1960, 1958, 1957, 1956, 1955, 1954, 1952, 1951, 1950, 1949, 1948, 1947, 1946, 1945, 1944, 1942, 1940, 1939, 1938, 1937, 1936, 1935, 1934, 1933, 1932, 1931, 1930, 1929, 1928, 1927, 1926, 1925, 1924, 1923, 1921, 1920
6071 STATE ST	2009, 2006, 2003, 2001, 2000, 1999, 1996, 1995, 1992, 1991, 1990, 1986, 1985, 1981, 1980, 1976, 1975, 1972, 1971, 1970, 1969, 1967, 1966, 1965, 1964, 1963, 1962, 1961, 1960, 1958, 1957, 1956, 1955, 1954, 1952, 1951, 1950, 1949, 1948, 1947, 1946, 1945, 1944, 1942, 1940, 1939, 1938, 1937, 1936, 1935, 1934, 1933, 1932, 1931, 1930, 1929, 1928, 1927, 1926, 1925, 1924, 1923, 1921, 1920
6073 STATE ST	2014, 2009, 2006, 2004, 2003, 2001, 2000, 1999, 1996, 1995, 1994, 1992, 1991, 1990, 1986, 1985, 1981, 1980, 1976, 1975, 1972, 1971, 1970, 1969, 1967, 1966, 1965, 1964, 1963, 1962, 1961, 1960, 1957, 1956, 1955, 1954, 1952, 1950, 1949, 1948, 1947, 1946, 1945, 1944, 1942, 1940, 1939, 1938, 1937, 1936, 1935, 1934, 1933, 1932, 1931, 1930, 1929, 1928, 1927, 1926, 1925, 1924, 1923, 1921, 1920
6077 STATE ST	2014, 2009, 2006, 2004, 2003, 2001, 2000, 1999, 1996, 1995, 1994, 1992, 1991, 1990, 1986, 1985, 1981, 1980, 1976, 1975, 1972, 1971, 1970, 1969, 1967, 1966, 1965, 1964, 1963, 1962, 1961, 1960, 1957, 1956, 1955, 1954, 1952, 1950, 1949, 1948, 1947, 1946, 1945, 1944, 1942, 1940, 1939, 1938, 1937, 1936, 1935, 1934, 1933, 1932, 1931, 1930, 1929, 1928, 1927, 1926, 1925, 1924, 1923, 1921, 1920
6081 STATE	2014, 2009, 2006, 2004, 2003, 2001, 2000, 1999, 1996, 1995, 1994, 1992, 1991, 1986, 1985, 1981, 1980, 1976, 1975, 1972, 1971, 1970, 1969, 1967, 1966, 1965, 1964, 1963, 1962, 1961, 1960, 1958, 1957, 1956, 1955, 1954, 1952, 1951, 1950, 1949, 1948, 1947, 1946, 1945, 1944, 1942, 1940, 1939, 1938, 1937, 1936, 1935, 1934, 1933, 1932, 1931, 1930, 1929, 1928, 1927, 1926, 1925, 1924, 1923, 1921, 1920
6081 STATE ST	2014, 2006, 2004, 2003, 2001, 2000, 1999, 1996, 1995, 1994, 1992, 1991, 1990, 1986, 1985, 1981, 1980, 1976, 1975, 1972, 1971, 1970, 1969, 1967, 1966, 1965, 1964, 1963, 1962, 1961, 1960, 1958, 1957, 1956, 1955, 1954, 1952, 1951, 1950, 1949, 1948, 1947, 1946, 1945, 1944, 1942, 1940, 1939, 1938, 1937, 1936, 1935, 1934, 1933, 1932, 1931, 1930, 1929, 1928, 1927, 1926, 1925, 1924, 1923, 1921, 1920
6083 STATE ST	2009, 2006, 2004, 2003, 2001, 2000, 1999, 1996, 1995, 1994, 1992, 1991, 1990, 1986, 1985, 1981, 1980, 1976, 1975, 1972, 1971, 1970, 1969, 1967, 1966, 1965, 1964, 1963, 1962, 1961, 1960, 1958, 1957, 1956, 1955, 1954, 1952, 1951, 1950, 1949, 1948, 1947, 1946, 1945, 1944, 1942, 1940, 1939, 1938, 1937, 1936, 1935, 1934, 1933, 1932, 1931, 1930, 1929, 1928, 1927, 1926, 1925, 1924, 1923, 1921, 1920
6083 STATE ST	2014, 2009, 2004, 2003, 2001, 2000, 1999, 1996, 1995, 1994, 1992, 1991, 1990, 1986, 1985, 1981, 1980, 1976, 1975, 1972, 1971, 1970, 1969, 1967, 1966, 1965, 1964, 1963, 1962, 1961, 1960, 1958, 1957, 1956, 1955, 1954, 1952, 1951, 1950, 1949, 1948, 1947, 1946, 1945, 1944, 1942, 1940, 1939, 1938, 1937, 1936, 1935, 1934, 1933, 1932, 1931, 1930, 1929, 1928, 1927, 1926, 1925, 1924, 1923, 1921, 1920

Address Researched	Address Not Identified in Research Source
6085 STATE ST	2014, 2009, 2004, 2003, 2001, 2000, 1999, 1996, 1995, 1994, 1992, 1991, 1990, 1986, 1985, 1981, 1980, 1976, 1975, 1972, 1971, 1970, 1969, 1967, 1966, 1965, 1964, 1963, 1962, 1961, 1960, 1958, 1957, 1956, 1955, 1954, 1952, 1951, 1950, 1949, 1948, 1947, 1946, 1945, 1944, 1942, 1940, 1939, 1938, 1937, 1936, 1935, 1934, 1933, 1932, 1931, 1930, 1929, 1928, 1927, 1926, 1925, 1924, 1923, 1921, 1920
6087 STATE ST	2009, 2006, 2004, 2003, 2001, 2000, 1999, 1996, 1995, 1994, 1992, 1991, 1990, 1986, 1985, 1981, 1980, 1976, 1975, 1972, 1971, 1970, 1969, 1967, 1966, 1965, 1964, 1963, 1962, 1961, 1960, 1958, 1957, 1956, 1955, 1954, 1952, 1951, 1950, 1949, 1948, 1947, 1946, 1945, 1944, 1942, 1940, 1939, 1938, 1937, 1936, 1935, 1934, 1933, 1932, 1931, 1930, 1929, 1928, 1927, 1926, 1925, 1924, 1923, 1921, 1920
6100 S BOYLE AVE	2014, 2009, 2006, 2004, 2003, 2001, 2000, 1999, 1996, 1995, 1994, 1992, 1991, 1990, 1986, 1985, 1981, 1980, 1976, 1975, 1972, 1971, 1970, 1969, 1967, 1966, 1965, 1963, 1961, 1955, 1954, 1952, 1951, 1950, 1949, 1948, 1947, 1946, 1945, 1944, 1942, 1940, 1939, 1938, 1937, 1936, 1935, 1934, 1933, 1932, 1931, 1930, 1929, 1928, 1927, 1926, 1925, 1924, 1923, 1921, 1920
6200 STATE ST	2014, 2009, 2006, 2004, 2003, 2001, 2000, 1999, 1996, 1995, 1994, 1992, 1991, 1990, 1986, 1985, 1981, 1980, 1976, 1975, 1972, 1971, 1970, 1969, 1967, 1966, 1965, 1964, 1963, 1962, 1961, 1960, 1958, 1957, 1956, 1955, 1954, 1952, 1950, 1949, 1948, 1947, 1946, 1945, 1944, 1942, 1940, 1939, 1938, 1937, 1936, 1935, 1934, 1933, 1932, 1931, 1930, 1929, 1928, 1927, 1926, 1925, 1924, 1923, 1921, 1920

TARGET PROPERTY: ADDRESS NOT IDENTIFIED IN RESEARCH SOURCE

The following Target Property addresses were researched for this report, and the addresses were not identified in the research source.

Address Researched

Address Not Identified in Research Source

3100-3188 E Slauson & 6152-6190 Boyle Ave. 2003, 2001, 1996, 1995, 1992, 1991, 1986, 1985, 1981, 1980, 1976, 1975, 1972, 1971, 1970, 1969, 1967, 1966, 1965, 1964, 1963, 1962, 1961, 1960, 1957, 1956, 1955, 1954, 1952, 1951, 1950, 1949, 1948, 1947, 1946, 1945, 1944, 1942, 1940, 1939, 1938, 1936, 1935, 1934, 1933, 1932, 1931, 1930, 1928, 1927, 1926, 1925, 1924, 1923, 1921, 1920

TP 2014 6172 S BOYLE AVE M TEXTILE INC	
TP 2014 6170 S BOYLE AVE DEL THO INDUSTRI	ES INC
TP 2014 6152 S BOYLE AVE AMBIANCE APPARE	EL
TP 2014 6152 S BOYLE AVE SCOTT T LOCKS	
TP 2014 3188 E SLAUSON AVE ROMAS R US	
TP 2009 6172 S BOYLE AVE UNITED FOOD GRO	UP LLC
TP 2009 6170 S BOYLE AVE PEP BOYS AUTOMO	DTIVE
TP 2009 6170 S BOYLE AVE PJ GROUP INC	
TP 2009 6170 S BOYLE AVE WEST COAST DISTR	IBUTION
TP 2009 6152 S BOYLE AVE DEL THO INDUSTRI	ES INC
TP 2009 3188 E SLAUSON AVE TRADE SUPPLIES IN	C
TP 2009 3100 E SLAUSON AVE CASA WAREHO	
TP 2006 6172 S BOYLE AVE UNITD FOOD GROU	JP
TP 2006 6170 S BOYLE AVE DISTRIBUTION	
TP 2006 6170 S BOYLE AVE DISTRIBUTORS	
TP 2006 6170 S BOYLE AVE PJ GROUP INC	
TP20066170S BOYLE AVETRANSPORTATION	
TP 2006 6170 S BOYLE AVE TRIUMPH	
TP 2006 6170 S BOYLE AVE WEST COAST	
TP 2006 6152 S BOYLE AVE DELTHO	
TP 2006 6152 S BOYLE AVE INDUSTRIES INC	
TP 2006 3188 E Slauson TRADE SUPPLIES	
TP 2004 3188 E SLAUSON AVE OCCUPANT UNKNO) WN
TP 2004 3188 E SLAUSON AVE TRADE SUPPLIES	
TP 2004 3100 E SLAUSON AVE CASA WAREHOUSE	
TP 2004 3100 E SLAUSON AVE OCCUPANT UNKNO)WN
TP20003188E SlausonTRADE SUPPLIES	
TP 2000 3100 E Slauson UNICORN DISTRIBU	JTOR INC
TP19993188E SLAUSON AVETRADE SUPPLIES	
TP 1999 3100 E SLAUSON AVE UNICORN DISTRIBU	JTOR INCORPC
TP19946170S BOYLE AVEPEP BOYS TIRE WAI	REHOUSE
TP19943188E SLAUSON AVEHOME DISCOUNT	
TP19943188E SLAUSON AVETRADE SUPPLIES	
TP19943100E SLAUSON AVETREASURE HUNT	
TP 1990 3100 E Slauson TREASURE HUNT	
TP 1958 6160 S BOYLE AVE Axelson Manufactu	iring Company
TP19376160S BOYLE AVEAXELSON MANUFA	CTURING CON
TP19293100E SlausonSisters of St Joseph	of Corondelet
ADJ 2014 6087 STATE ST CORONAS PHOTO	
ADJ 2014 6083 STATE ST HUNTINGTON PARI	K DOG & CAT I
ADJ 2014 6071 STATE ST J & M HOBBIES	
ADJ 2014 6065 STATE ST JOSE CASTILLO	
ADJ 2014 6057 STATE ST ADVANTAGE AUTO	REPAIR
ADJ 2014 6050 S BOYLE AVE REHRIG PACIFIC	
ADJ 2014 6031 STATE ST NEW MILLENIUM N	/IORTGAGE
ADJ 2014 6029 STATE ST FLORES GLENDA	
ADJ 2014 6025 STATE ST SALVADOR GARCIA	

ADJ	2014	6025	STATE ST	IGNACIO MUNOZ
ADJ	2014	6025	STATE ST	OCCUPANT UNKNOWN
ADJ	2014	6023	STATE ST	XIOMARA PALMA
ADJ	2014	6015	STATE ST	B & W FURNACE SERVICE
ADJ	2014	6001	STATE ST	NAVEL AUTO REPAIR
ADJ	2014	5945	STATE ST	EDIBLE ARRANGEMENTS
ADJ	2014	5943	STATE ST	COSMOPROF
ADJ	2014	5937	STATE ST	PGG ENTERPRISES CORPORATION
ADJ	2014	5937	STATE ST	PANDA GARDEN
ADJ	2014	5935	STATE ST	REYNAS BEAUTY SALON NAILS &
ADJ		5933		WABA GRILL
	2014		STATE ST W SLAUSON AVE	
ADJ	2014	3100		
ADJ	2014	3085	E 60TH PL	JOSE MACIAS
ADJ	2014	3083	E 60TH PL	JOSE GARCIA
ADJ	2014	3081	E 60TH PL	CESAR SANTAMARIA
ADJ	2014	3073	E 60TH PL	MARIA RENTERIA
ADJ	2014	3073	E 60TH PL	JAIME BARRAGAN
ADJ	2014	3073	E 60TH PL	VIRGINIA CANTU
ADJ	2014	3073	E 60TH PL	BERNARDO RODRIGUEZ
ADJ	2014	3073	E 60TH PL	MIGUEL MAGALLON
ADJ	2014	3073	E 60TH PL	MANUEL MEZA
ADJ	2014	3073	E 60TH PL	FLORENCIO JIMENEZ
ADJ	2014	3072	E 60TH PL	OCCUPANT UNKNOWN
ADJ	2014	3072	E 60TH PL	PEDRO MIRANDA
ADJ	2014	3072	E 60TH PL	JUAN TAPIA
ADJ	2014	3072	E 60TH PL	HECTOR HERNANDEZ
ADJ	2014	3067	E 60TH PL	MANUEL ORELLANA
ADJ	2014	3067	E 60TH PL	JACINTO VILLANUEVA
ADJ	2014	3067	E 60TH PL	MARTHA GUERRERO
ADJ	2014	3067	E 60TH PL	GRISELDA LARA
ADJ	2014	3067	E 60TH PL	JESUS MEDINA
ADJ	2014	3067	E 60TH PL	ELIEZER ROJAS
ADJ	2014	3066	E 60TH PL	GLORIA DOMINGUEZ
ADJ	2014	3066	E 60TH PL	AOLIVAMA MEDINA
ADJ	2014	3066	E 60TH PL	MONICA RODRIGUEZ
ADJ	2014	3066	E 60TH PL	LUIS RAMIREZ
ADJ	2014	3066	E 60TH PL	ERIKA LOZANO
ADJ	2014	3066	E 60TH PL	MARIO IBARRA
ADJ	2014	3061	E 60TH PL	DIANA BANUELOS
ADJ	2014	3061	E 60TH PL	MARTIN CUSTODIO
ADJ	2014	3061	E 60TH PL	JANETT NUNEZ
ADJ	2014	3061	E 60TH PL	ALEXANDRA COLLAO
ADJ	2014	3061	E 60TH PL	TOMAZA CASTRO
ADJ	2014	3060	E 60TH PL	CESAR ALFARO
ADJ	2014	3060	E 60TH PL	LUIS MURILLO
ADJ	2014	3060	E 60TH PL	VALENCIA CESAR
ADJ	2014	3060	E 60TH PL	SILVIA VALDIVIA
ADJ	2014	3060	E 60TH PL	B ANDRADE
	2014	5000	LOUTTE	

ADJ	2014	3060	E 60TH PL	CORINA PEREZ
ADJ	2014	3056	E 60TH PL	RAMIRO NOLASCO
ADJ	2014	3056	E 60TH PL	RAUL BAYARDO
ADJ	2014	3056	E 60TH PL	OLIVIA REYES
ADJ	2014	3054	E 60TH PL	JOSE AYALA
ADJ	2014	3053	E 60TH PL	OCCUPANT UNKNOWN
ADJ	2014	3053	E 60TH PL	MANUEL IGLESIAS
ADJ	2014	3048	E 60TH PL	DAYSI MORENO
ADJ	2014	3048	E 60TH PL	ERNESTINA HERNANDEZ
ADJ	2014	3048	E 60TH PL	YAILA GARCIA
ADJ	2014	3048	E 60TH PL	MARIA VELEZ
ADJ	2014	3048 3047	E 60TH PL	ABADESA BARRERA
ADJ ADJ	2014	3047	E 60TH PL	LUZ MEJIA
				CLARA CASTRO
ADJ	2014	3047	E 60TH PL	
ADJ	2009	6081	STATE ST	MUSCLE NUTRITIONAL SUPPLEM
ADJ	2009	6069	STATE ST	CARICO DE HUNTINGTON PARK
ADJ	2009	6065	STATE ST	OCCUPANT UNKNOWN
ADJ	2009	6051	STATE ST	OEDEKERK MOLD CO
ADJ	2009	6051	STATE ST	ADVANTAGE AUTO DIAGNOSTIC
ADJ	2009	6029	STATE ST	JUAN NAVARRO
ADJ	2009	6025	STATE ST	IGNACIO MUNOZ
ADJ	2009	6025	STATE ST	OCCUPANT UNKNOWN
ADJ	2009	6025	STATE ST	ADVANCE MACHINE SHOP
ADJ	2009	6023	STATE ST	BEATRIZ GARCIA
ADJ	2009	6023	STATE ST	AGUSTIN ROSALES
ADJ	2009	6023	STATE ST	ROSALES RAMIREZ
ADJ	2009	6015	STATE ST	B & W FURNACE
ADJ	2009	6015	STATE ST	B & W AIR CONDITIONING HEATI
ADJ	2009	6001	STATE ST	LAGUNA SMOG CHECK
ADJ	2009	5943	STATE ST	COSMOPROF
ADJ	2009	5943	STATE ST	COSMO PROF 9501
ADJ	2009	5935	STATE ST	REYNAS FAMILY BEAUTY SALON I
ADJ	2009	5933	STATE ST	ROMA JOES
ADJ	2009	3100	W SLAUSON AVE	OCCUPANT UNKNOWN
ADJ	2009	3085	E 60TH PL	OSCAR AGUIRRE
ADJ	2009	3083	E 60TH PL	OCCUPANT UNKNOWN
ADJ	2009	3081	E 60TH PL	FABIOLA CASTILLOS
ADJ	2009	3073	E 60TH PL	NANCY SIMENTAL
ADJ	2009	3073	E 60TH PL	BERENICE ALDRETE
ADJ	2009	3073	E 60TH PL	ROSA CRUZ
ADJ	2009	3073	E 60TH PL	KARLA TORRES
ADJ	2009	3073	E 60TH PL	MERCEDES HERNANDEZ
ADJ	2009	3073	E 60TH PL	FLORENCIO JIMENEZ
ADJ	2009	3073	E 60TH PL	MIGUEL MAGALLON
ADJ	2009	3073	E 60TH PL	GUSTAVO CARRILLO
ADJ	2009	3072	E 60TH PL	APOLINAR HERNANDEZ
ADJ	2009	3072	E 60TH PL	FLORENTINO QUINTERO
ADJ	2005	3072	E 60TH PL	OCCUPANT UNKNOWN
	2005	5072		

ADJ	2009	3067	E 60TH PL	STONE CREATIONS
ADJ	2009	3067	E 60TH PL	JACINTO VILLANUEVA
ADJ	2009	3067	E 60TH PL	LAURA RAMIREZ
ADJ	2009	3067	E 60TH PL	JESUS MEDINA
ADJ	2009	3067	E 60TH PL	ELIEZER ROJAS
ADJ	2009	3066	E 60TH PL	AOLIVAMA MEDINA
ADJ	2009	3066	E 60TH PL	ERIKA LOZANO
ADJ	2009	3066	E 60TH PL	VAZQUEZ CONSTRUCTION
ADJ	2009	3066	E 60TH PL	FETROCINO ALVARADO
ADJ	2009	3061	E 60TH PL	MARIA CUSTODIO
ADJ	2009	3061	E 60TH PL	JUAN DIAZ
ADJ	2009	3061	E 60TH PL	CARLOS COLLAO
ADJ	2009	3061	E 60TH PL	RITA CASTANEDA
ADJ	2009	3061	E 60TH PL	DIANA BANUELOS
ADJ	2009	3060	E 60TH PL	D LARIS
ADJ	2009	3060	E 60TH PL	CESAR ALFARO
ADJ	2009	3060	E 60TH PL	LUIS MURILLO
ADJ ADJ	2009	3060	E 60TH PL	B ANDRADE
ADJ	2009		E 60TH PL	VALENCIA CESAR
		3060	E 60TH PL	
ADJ	2009	3060 3056		CYNTHIA ESQUIVEL
ADJ	2009	3056	E 60TH PL	RAUL BAYARDO
ADJ	2009	3054	E 60TH PL	JOSE BEJARANO
ADJ	2009	3053	E 60TH PL	CARMEN GOMEZ
ADJ	2009	3053	E 60TH PL	MANUEL IGLESIAS
ADJ	2009	3053	E 60TH PL	MARGARITO FLORES
ADJ	2009	3048	E 60TH PL	NANCY TELLEZ
ADJ	2009	3048	E 60TH PL	ERNESTINA HERNANDEZ
ADJ	2009	3048	E 60TH PL	JOSE GARCIA
ADJ	2009	3047	E 60TH PL	ORLANDO AGUILA
ADJ	2009	3047	E 60TH PL	ABADESA BARRERA
ADJ	2009	3047	E 60TH PL	YESENIA MORALES
ADJ	2006	6085	STATE ST	YULIAN FOOD MART
ADJ	2006	6083	STATE ST	ROX& GUS
ADJ	2006	6083	STATE ST	CLOTHING
ADJ	2006	6071	STATE ST	JOCELINE JUMPERS
ADJ	2006	6065	STATE ST	GUT 1 ERREZ Maria
ADJ	2006	6061	STATE ST	E & N BUSINESS
ADJ	2006	6061	STATE ST	CANON ASSOCIATE
ADJ	2006	6061	STATE ST	PRIVATE SECRTY
ADJ	2006	6057	STATE ST	REPAIRS
ADJ	2006	6057	STATE ST	RALLYAUTO
ADJ	2006	6057	STATE ST	DIAGNOSTIC
ADJ	2006	6057	STATE ST	ADVANTAGE AUTO
ADJ	2006	6051	STATE ST	OEDEKERK MOLD
ADJ	2006	6034	STATE ST	STEWARTJuana
ADJ	2006	6034	STATE ST	MENDOZASalvador
ADJ	2006	6031	STATE ST	NEWMILLENIUM
ADJ	2006	6031	STATE ST	MORTGAGE

ADJ	2006	6029	STATE ST	NAVARRO Juan
ADJ	2006	6029	STATE ST	RODRIGUEZ LUI I
ADJ	2006	6029	STATE ST	Cartos
ADJ	2006	6025	STATE ST	Va MUNOZ Ignacio
ADJ	2006	6023	STATE ST	GARCIABeaatiz
ADJ	2006	6023	STATE ST	MANZO Bealriz
ADJ	2006	6015	STATE ST	HTG&PLBG SERV
ADJ	2006	6015	STATE ST	B&WAIRCNDTNNG
ADJ	2006	6015	STATE ST	PLUMBING
ADJ	2006	6015	STATE ST	B&WIHEATING& 323 S
ADJ	2006	6009	STATE ST	/a MEJIA Francisco
ADJ	2006	6009	STATE ST	ORTEGAAdnna
ADJ	2006	6001	STATE ST	FAST & FAIR AUTO
ADJ	2006	6001	STATE ST	REPAIR
ADJ	2006	3085	E 60TH PL	MACIAS Jc 8e
ADJ	2006	3085	E 60TH PL	AGUIRRE Oscar 323a
ADJ	2006	3085	E 60TH PL	AGUIRRE Oscar
ADJ	2006	3083	E 60TH PL	o RODRIGUEZ Roberto
ADJ	2006	3081	E 60TH PL	o CABANILLAS Sofla
ADJ	2006	3073	E 60TH PL	VAZQUEZ Miguel
ADJ	2006	3073	E 60TH PL	JIMENEZ Florencto
	2006		E 60TH PL	
ADJ		3073		Memcedes
ADJ	2006	3073	E 60TH PL	
ADJ	2006	3073	E 60TH PL	GARCIA Efaln 3 Z
ADJ	2006	3073	E 60TH PL	CARRILLO Gustavo 323 583 9602
ADJ	2006	3073	E 60TH PL	ALDRETE Berenice
ADJ	2006	3073	E 60TH PL	APARTMENTS
ADJ	2006	3072	E 60TH PL	HERNANDEZ Hecdor
ADJ	2006	3067	E 60TH PL	RAMIREZJullo 323 585 7992 D
ADJ	2006	3067	E 60TH PL	ROJAS Ellezer
ADJ	2006	3066	E 60TH PL	RODRIGUEZ Celeste
ADJ	2006	3066	E 60TH PL	LARIS Juan
ADJ	2006	3061	E 60TH PL	A CASTANEDARita
ADJ	2006	3061	E 60TH PL	JIMENEZ Rafael
ADJ	2006	3060	E 60TH PL	O ANDRADE B
ADJ	2006	3056	E 60TH PL	No Current Listing
ADJ	2006	3054	E 60TH PL	BEJARANO Jose Luis 323 Z
ADJ	2006	3054	E 60TH PL	AYALA Jose
ADJ	2006	3053	E 60TH PL	IGLESIAS Manuel
ADJ	2006	3048	E 60TH PL	MALDONADO LLE
ADJ	2006	3048	E 60TH PL	B GARCLA Hermellnda
ADJ	2004	6071	STATE ST	JOCELINE JUMPERS
ADJ	2004	6071	STATE ST	PHOTOGRAPHICS
ADJ	2004	6071	STATE ST	OCCUPANT UNKNOWN
ADJ	2004	6069	STATE ST	SUPPORT MAINTENANCE INC
ADJ	2004	6069	STATE ST	OCCUPANT UNKNOWN
ADJ	2004	6065	STATE ST	OCCUPANT UNKNOWN
ADJ	2004	6061	STATE ST	JC AUTO REGISTRATION SERVICES

ADJ	2004	6061	STATE ST	JC AUTO REGISTRATION SERVICES
ADJ	2004	6061	STATE ST	STAR WIRELESS
ADJ	2004	6057	STATE ST	OCCUPANT UNKNOWN
ADJ	2004	6057	STATE ST	T & M FUTON MFG
ADJ	2004	6057	STATE ST	RALLY AUTO REPAIRS
ADJ	2004	6051	STATE ST	ADVATAGE AUTO DIAGNOSTIC
ADJ	2004	6051	STATE ST	ADVANTAGE AUTO DIAGNOSTIC
ADJ	2004	6051	STATE ST	CATHERINE OEDEKERK
ADJ	2004	6031	STATE ST	GENARO LARIOS
ADJ	2004	6029	STATE ST	LAURA ROJAS
ADJ	2004	6025	STATE ST	ARCELIA MUNOZ
ADJ	2004	6025	STATE ST	ANA COTOM
ADJ	2004	6015	STATE ST	JAMES WHITE
ADJ	2004	6015	STATE ST	B & W FURNACE SERVICE
ADJ	2004	6009	STATE ST	GRISELDA CARRERA
ADJ	2004	3152	E 61ST ST	BENJAMIN HERNANDEZ
ADJ	2004	3100	W SLAUSON AVE	OCCUPANT UNKNOWN
ADJ	2004	3085	E 60TH PL	JOSE MACIAS
ADJ	2004	3083	E 60TH PL	OCCUPANT UNKNOWN
ADJ	2004	3081	E 60TH PL	NORMA ESPINOZA
ADJ	2004	3081	E 60TH PL	PEDRO CABANILLAS
ADJ	2004	3081	E 60TH PL	ANGEL MORA
ADJ	2004	3073	E 60TH PL	JUAN PLACENCIA
ADJ	2004	3073	E 60TH PL	GEORGINA AMADO
ADJ	2004	3073	E 60TH PL	MIGUEL VASQUEZ
ADJ	2004	3073	E 60TH PL	GUSTAVO CARRILLO
ADJ	2004	3073	E 60TH PL	MERCEDES HERNANDEZ
ADJ	2004	3072	E 60TH PL	HECTOR HERNANDEZ
ADJ	2004	3072	E 60TH PL	GABRIELA ESQUIVEL
ADJ	2004	3072	E 60TH PL	MARCO CIFUENTES
ADJ	2004	3072	E 60TH PL	OCTAVIO CENDEJAS
ADJ	2004	3067	E 60TH PL	ELIEZER ROJAS
ADJ	2004	3067	E 60TH PL	JULIO RAMIREZ
ADJ	2004	3067	E 60TH PL	JESUS MEDINA
ADJ	2004	3067	E 60TH PL	MARTHA GUERRERO
ADJ	2004	3061	E 60TH PL	ERICA CORZO
ADJ	2004	3061	E 60TH PL	RAFAEL ROSAS
ADJ	2004	3061	E 60TH PL	MARIA CUSTODIO
ADJ	2004	3061	E 60TH PL	RITA CASTANEDA
ADJ	2004	3061	E 60TH PL	NANCY BEAUTY SUPPLY
ADJ	2004	3061	E 60TH PL	SECRETS OF HOLLYWOOD
ADJ	2004	3060	E 60TH PL	B ANDRADE
ADJ	2004	3060	E 60TH PL	IRMA AYON
ADJ	2004	3060	E 60TH PL	EUSTOLIA CONTRERAS
ADJ	2004	3053	E 60TH PL	EVANGELINA ALFARO
ADJ	2004	3053	E 60TH PL	MIGUEL SANTAMARIA
ADJ	2004	3053	E 60TH PL	FRANCISCO CALDERON
ADJ	2004	3053	E 60TH PL	LUIS RAMIREZ

ADJ	2004	3048	E 60TH PL	HERMELINDA GARCIA
ADJ	2004	3048	E 60TH PL	JESUS MALDONADO
ADJ	2004	3048	E 60TH PL	JUAN MENA
ADJ	2004	3047	E 60TH PL	JOSEFINA TORRES
ADJ	2004	3047	E 60TH PL	IVAN MENDOZA
ADJ	2000	6071	STATE ST	J & F CUTTING SERVICE
ADJ	2000	6071	STATE ST	ARGUMEDO Elsa
ADJ	2000	6069	STATE ST	XXXX
ADJ	2000	6061	STATE ST	DEREGIL Olinda
ADJ	2000	6057	STATE ST	RALLY AUTO REPAIRS
ADJ	2000	6057	STATE ST	GUTIERREZ Hector
ADJ	2000	6051	STATE ST	MORA Richard 00 E OEDEKERK M
ADJ	2000	6031	STATE ST	XXXX
ADJ	2000	6029	STATE ST	XXXX
ADJ	2000	6023	STATE ST	DUERKSEN Wesley E
ADJ	2000	6015	STATE ST	B & W AIR CONDITIONING HTG &
ADJ	2000	6015	STATE ST	B & W HEATING & PLMBG
ADJ	2000	6013	STATE ST	JORDAN Joseph
ADJ	2000	6009	STATE ST	a 1/2 RAMIREZ B
ADJ	2000	6009	STATE ST	ORTEGA Guillermo
ADJ	2000	6003	STATE ST	XXXX
ADJ	2000	6001	STATE ST	IGLESIAS Anastasio
ADJ	2000	6001	STATE ST	TACHOS AUTOMOTVE SV
ADJ	2000	5955	STATE ST	ALLIED ALUMINUM CO
ADJ	2000	5955	STATE ST	ALL STAR TRUCK WEIGHING
ADJ	2000	5955	STATE ST	ALL STAR STORALL
ADJ	2000	5955	STATE ST	ALL STAR ENTPRS
ADJ	2000	5955	STATE ST	ALL STAR COATINGS
ADJ	2000	5955	STATE ST	ALL STAR COATING
ADJ	2000	3085	60TH PL E	XXXX
ADJ	2000	3073	60TH PL E	ALDANA Amulfo
ADJ	2000	3073	60TH PL E	FONSECA Manuel
ADJ	2000	3072	60TH PL E	HERNANDEZ Hector
ADJ	2000	3072	60TH PL E	CHAVEZ Brenda
ADJ	2000	3067	60TH PL E	VILLANUEVA Jacinto
ADJ	2000	3067	60TH PL E	RAMIREZ Julio
ADJ	2000	3067	60TH PL E	FIGUEROA Gurillermo
ADJ	2000	3066	60TH PL E	DELEON Mike
ADJ	2000	3061	60TH PL E	GONZALEZ Manuel
ADJ	2000	3060	60TH PL E	MARTIZ Felix
ADJ	2000	3060	60TH PL E	CONTRERAS Eustolia
ADJ	2000	3060	60TH PL E	AYON Irma
ADJ	2000	3056	60TH PL E	RIVERA Enrique
ADJ	2000	3056	60TH PL E	DELACRUZ Moises
ADJ	2000	3054	60TH PL E	HERNANDEZ Erika
ADJ	2000	3054	60TH PL E	AYALA Jose
ADJ	2000	3054	BELGRAVE AVE	XXXX
ADJ	2000	3053	60TH PL E	RAMIREZ Maria G
	2000	2000		

ADJ	2000	3048	60TH PL E	MALDONADO Carlos
			OOTHTEE	MALDONADO CANOS
ADJ	2000	3047	60TH PL E	TORRES Josefina
ADJ	2000	3047	60TH PL E	AGUILA Orlanda
ADJ	1999	6051	STATE ST	OEDEKERK MOLD COMPANY
ADJ	1999	6029	STATE ST	JUAN NAVARRO
ADJ	1999	6025	STATE ST	IGNACIO MUNOZ
ADJ	1999	6023	STATE ST	ROSALES RAMIREZ
ADJ	1999	6023	STATE ST	BEATRIZ GARCIA
ADJ	1999	6023	STATE ST	AGUSTIN ROSALES
ADJ	1999	6015	STATE ST	B & W AIR CONDITIONING HEATI
ADJ	1999	6015	STATE ST	B & W HEATING & PLUMBING
ADJ	1999	6001	STATE ST	TACHOS AUTOMOTIVE SERVICE
ADJ	1999	5955	STATE ST	ALLIED ALUMINUM COMPANY
ADJ	1999	5955	STATE ST	ALL STAR COATING INCORPORAT
ADJ	1999	5955	STATE ST	ALL STAR COATINGS INCORPORA
ADJ	1999	3100	W SLAUSON AVE	OCCUPANT UNKNOWN
ADJ	1999	3085	E 60TH PL	OSCAR AGUIRRE
ADJ	1999	3081	E 60TH PL	FABIOLA CASTILLOS
ADJ	1999	3073	E 60TH PL	MERCEDES HERNANDEZ
ADJ	1999	3073	E 60TH PL	FLORENCIO JIMENEZ
ADJ	1999	3073	E 60TH PL	KARLA TORRES
ADJ	1999	3073	E 60TH PL	ROSA CRUZ
ADJ	1999	3073	E 60TH PL	BERENICE ALDRETE
ADJ	1999	3073	E 60TH PL	MIGUEL MAGALLON
ADJ	1999	3073	E 60TH PL	NANCY SIMENTAL
ADJ	1999	3073	E 60TH PL	GUSTAVO CARRILLO
ADJ	1999	3073	E 60TH PL	APOLINAR HERNANDEZ
ADJ	1999	3072	E 60TH PL	FLORENTINO QUINTERO
ADJ	1999	3072	E 60TH PL	OCCUPANT UNKNOWN
ADJ	1999	3072	E 60TH PL	LAURA RAMIREZ
ADJ	1999	3067	E 60TH PL	JESUS MEDINA
	1999	3067	E 60TH PL	ELIEZER ROJAS
ADJ				JACINTO VILLANUEVA
ADJ	1999	3067	E 60TH PL	
ADJ	1999	3066 3066	E 60TH PL	FETROCINO ALVARADO
ADJ	1999		E 60TH PL	
ADJ	1999	3066	E 60TH PL	
ADJ	1999	3061	E 60TH PL	
ADJ	1999	3061	E 60TH PL	
ADJ	1999	3061	E 60TH PL	RITA CASTANEDA
ADJ	1999	3061	E 60TH PL	
ADJ	1999	3061	E 60TH PL	JUAN DIAZ
ADJ	1999	3061	E 60TH PL	CARLOS COLLAO
ADJ	1999	3060	E 60TH PL	D LARIS
ADJ	1999	3060	E 60TH PL	CESAR ALFARO
ADJ	1999	3060	E 60TH PL	B ANDRADE
ADJ	1999	3060	E 60TH PL	VALENCIA CESAR
ADJ	1999	3060	E 60TH PL	CYNTHIA ESQUIVEL
ADJ	1999	3060	E 60TH PL	LUIS MURILLO

ADJ	1999	3056	E 60TH PL	RAUL BAYARDO
ADJ	1999	3054	E 60TH PL	JOSE BEJARANO
ADJ	1999	3053	E 60TH PL	MANUEL IGLESIAS
ADJ	1999	3053	E 60TH PL	CARMEN GOMEZ
ADJ	1999	3053	E 60TH PL	MARGARITO FLORES
ADJ	1999	3048	E 60TH PL	JOSE GARCIA
ADJ	1999	3048	E 60TH PL	ERNESTINA HERNANDEZ
ADJ	1999	3048	E 60TH PL	NANCY TELLEZ
ADJ	1999	3047	E 60TH PL	YESENIA MORALES
ADJ	1999	3047	E 60TH PL	ORLANDO AGUILA
ADJ	1999	3047	E 60TH PL	ABADESA BARRERA
ADJ	1994	6071	STATE ST	RUTH OF CALIFORNIA
ADJ	1994	6069	STATE ST	GUTIERREZ ISMAEL
ADJ	1994	6069	STATE ST	A A COLLISION REPAIR
ADJ	1994	6057	STATE ST	FLAME HARDENING CO
ADJ	1994	6051	STATE ST	OEDEKERK MOLD CO
ADJ	1994	6023	STATE ST	DUERKSEN, WESLEY E
ADJ	1994	6015	STATE ST	B & W FURNACE SVC
ADJ	1994	6001	STATE ST	TACHOS AUTOMOTVE SV
ADJ	1994	5955	STATE ST	ALL STAR STOR ALL
ADJ ADJ	1994	5955	STATE ST	RELIABLE IRON FOUNDRY
ADJ ADJ				ALL STAR COATING INC
	1994	5955	STATE ST	
ADJ	1994	5955	STATE ST	ALLIED ALUMINUM CO ALL STAR COATING
ADJ	1994	5955	STATE ST	
ADJ	1994	3100	W SLAUSON AVE	ADAMS, C
ADJ	1994	3073	E 60TH PL	ZARAGOZA, LUZ E
ADJ	1994	3072	E 60TH PL	PIMENTEL, RUBEN J
ADJ	1994	3067	E 60TH PL	FIGUEROA, G
ADJ	1994	3067	E 60TH PL	MEJIA, JUAN C
ADJ	1994 1994	3067 3066	E 60TH PL	DELEON, MIKE
ADJ ADJ	1994 1994 1994	3067 3066 3061	E 60TH PL E 60TH PL	DELEON, MIKE TORRES, J
ADJ ADJ ADJ	1994 1994 1994 1994	3067 3066 3061 3060	E 60TH PL E 60TH PL E 60TH PL	DELEON, MIKE TORRES, J CONTRERAS, E
ADJ ADJ ADJ ADJ	1994 1994 1994 1994 1994	3067 3066 3061 3060 3053	E 60TH PL E 60TH PL E 60TH PL E 60TH PL	DELEON, MIKE TORRES, J CONTRERAS, E LACKO, H
ADJ ADJ ADJ ADJ ADJ	1994 1994 1994 1994 1994 1994	3067 3066 3061 3060 3053 3048	E 60TH PL E 60TH PL E 60TH PL E 60TH PL E 60TH PL	DELEON, MIKE TORRES, J CONTRERAS, E LACKO, H MAAT, JESSIE
ADJ ADJ ADJ ADJ ADJ ADJ	1994 1994 1994 1994 1994 1994 1990	3067 3066 3061 3060 3053 3048 6081	E 60TH PL E 60TH PL E 60TH PL E 60TH PL E 60TH PL STATE	DELEON, MIKE TORRES, J CONTRERAS, E LACKO, H MAAT, JESSIE WALNUT PARK DIAL A RIDE HT(
ADJ ADJ ADJ ADJ ADJ ADJ ADJ	1994 1994 1994 1994 1994 1994 1990 1990	3067 3066 3061 3060 3053 3048 6081 6071	E 60TH PL E 60TH PL E 60TH PL E 60TH PL E 60TH PL STATE STATE	DELEON, MIKE TORRES, J CONTRERAS, E LACKO, H MAAT, JESSIE WALNUT PARK DIAL A RIDE HTC RUTH OF CALIF HTG PK
ADJ ADJ ADJ ADJ ADJ ADJ ADJ ADJ	1994 1994 1994 1994 1994 1994 1990 1990	3067 3066 3061 3060 3053 3048 6081 6071 6069	E 60TH PL E 60TH PL E 60TH PL E 60TH PL E 60TH PL STATE STATE STATE	DELEON, MIKE TORRES, J CONTRERAS, E LACKO, H MAAT, JESSIE WALNUT PARK DIAL A RIDE HTC RUTH OF CALIF HTG PK ROSCO S BODY SHOP HTG PK
ADJ ADJ ADJ ADJ ADJ ADJ ADJ ADJ ADJ	1994 1994 1994 1994 1994 1990 1990 1990	3067 3066 3061 3060 3053 3048 6081 6071 6069 6057	E 60TH PL E 60TH PL E 60TH PL E 60TH PL E 60TH PL STATE STATE STATE STATE STATE	DELEON, MIKE TORRES, J CONTRERAS, E LACKO, H MAAT, JESSIE WALNUT PARK DIAL A RIDE HT(RUTH OF CALIF HTG PK ROSCO S BODY SHOP HTG PK FLAME HARDENING CO OF CALIF
ADJ ADJ ADJ ADJ ADJ ADJ ADJ ADJ ADJ ADJ	1994 1994 1994 1994 1994 1990 1990 1990	3067 3066 3061 3053 3048 6081 6071 6069 6057 6057	E 60TH PL E 60TH PL E 60TH PL E 60TH PL E 60TH PL STATE STATE STATE STATE STATE STATE	DELEON, MIKE TORRES, J CONTRERAS, E LACKO, H MAAT, JESSIE WALNUT PARK DIAL A RIDE HTC RUTH OF CALIF HTG PK ROSCO S BODY SHOP HTG PK FLAME HARDENING CO OF CALIF FLAME HARDENING CO OF CALIF
ADJ ADJ ADJ ADJ ADJ ADJ ADJ ADJ ADJ ADJ	1994 1994 1994 1994 1994 1990 1990 1990	3067 3066 3061 3060 3053 3048 6081 6071 6069 6057 6057 6057 6009	E 60TH PL E 60TH PL E 60TH PL E 60TH PL E 60TH PL STATE STATE STATE STATE STATE STATE STATE STATE	DELEON, MIKE TORRES, J CONTRERAS, E LACKO, H MAAT, JESSIE WALNUT PARK DIAL A RIDE HTC RUTH OF CALIF HTG PK ROSCO S BODY SHOP HTG PK FLAME HARDENING CO OF CALIF FLAME HARDENING CO OF CALIF ORTEGA ANDREA HTG PK
ADJ ADJ ADJ ADJ ADJ ADJ ADJ ADJ ADJ ADJ	1994 1994 1994 1994 1994 1990 1990 1990	3067 3066 3061 3060 3053 3048 6081 6071 6069 6057 6057 6009 6001	E 60TH PL E 60TH PL E 60TH PL E 60TH PL STATE STATE STATE STATE STATE STATE STATE STATE STATE STATE	DELEON, MIKE TORRES, J CONTRERAS, E LACKO, H MAAT, JESSIE WALNUT PARK DIAL A RIDE HTC RUTH OF CALIF HTG PK ROSCO S BODY SHOP HTG PK FLAME HARDENING CO OF CALIF FLAME HARDENING CO OF CALIF ORTEGA ANDREA HTG PK TACHOS AUTOMOTIVE SERVICE
ADJ ADJ ADJ ADJ ADJ ADJ ADJ ADJ ADJ ADJ	1994 1994 1994 1994 1994 1990 1990 1990	3067 3066 3061 3060 3053 3048 6081 6071 6069 6057 6057 6057 6009 6001 5955	E 60TH PL E 60TH PL E 60TH PL E 60TH PL E 60TH PL STATE STATE STATE STATE STATE STATE STATE STATE STATE STATE STATE	DELEON, MIKE TORRES, J CONTRERAS, E LACKO, H MAAT, JESSIE WALNUT PARK DIAL A RIDE HTC RUTH OF CALIF HTG PK ROSCO S BODY SHOP HTG PK FLAME HARDENING CO OF CALIF FLAME HARDENING CO OF CALIF ORTEGA ANDREA HTG PK TACHOS AUTOMOTIVE SERVICE ALLIED ALUMINUM CO
ADJ ADJ ADJ ADJ ADJ ADJ ADJ ADJ ADJ ADJ	1994 1994 1994 1994 1994 1990 1990 1990	3067 3066 3061 3060 3053 3048 6081 6071 6069 6057 6057 6057 6009 6001 5955 5955	E 60TH PL E 60TH PL E 60TH PL E 60TH PL E 60TH PL STATE STATE STATE STATE STATE STATE STATE STATE STATE STATE STATE STATE	DELEON, MIKE TORRES, J CONTRERAS, E LACKO, H MAAT, JESSIE WALNUT PARK DIAL A RIDE HT(RUTH OF CALIF HTG PK ROSCO S BODY SHOP HTG PK FLAME HARDENING CO OF CALIF FLAME HARDENING CO OF CALIF ORTEGA ANDREA HTG PK TACHOS AUTOMOTIVE SERVICE ALLIED ALUMINUM CO ALL STAR COATINGS INC
ADJ ADJ ADJ ADJ ADJ ADJ ADJ ADJ ADJ ADJ	1994 1994 1994 1994 1994 1990 1990 1990	3067 3066 3061 3060 3053 3048 6081 6071 6069 6057 6057 6057 6009 6001 5955 5955 3081	E 60TH PL E 60TH PL E 60TH PL E 60TH PL E 60TH PL STATE STATE STATE STATE STATE STATE STATE STATE STATE STATE STATE STATE STATE E 60TH PL	DELEON, MIKE TORRES, J CONTRERAS, E LACKO, H MAAT, JESSIE WALNUT PARK DIAL A RIDE HTC RUTH OF CALIF HTG PK ROSCO S BODY SHOP HTG PK FLAME HARDENING CO OF CALIF FLAME HARDENING CO OF CALIF ORTEGA ANDREA HTG PK TACHOS AUTOMOTIVE SERVICE ALLIED ALUMINUM CO ALL STAR COATINGS INC HARRISON MELVIN L HTG PK
ADJ ADJ ADJ ADJ ADJ ADJ ADJ ADJ ADJ ADJ	1994 1994 1994 1994 1994 1990 1990 1990	3067 3066 3061 3060 3053 3048 6081 6071 6069 6057 6057 6057 6057 6009 6001 5955 5955 3081 3073	E 60TH PL E 60TH PL E 60TH PL E 60TH PL E 60TH PL STATE STATE STATE STATE STATE STATE STATE STATE STATE STATE STATE STATE STATE E 60TH PL E 60TH PL	DELEON, MIKE TORRES, J CONTRERAS, E LACKO, H MAAT, JESSIE WALNUT PARK DIAL A RIDE HTC RUTH OF CALIF HTG PK ROSCO S BODY SHOP HTG PK FLAME HARDENING CO OF CALIF FLAME HARDENING CO OF CALIF ORTEGA ANDREA HTG PK TACHOS AUTOMOTIVE SERVICE ALLIED ALUMINUM CO ALL STAR COATINGS INC HARRISON MELVIN L HTG PK LOPEZ LUZ HTG PK
ADJ ADJ ADJ ADJ ADJ ADJ ADJ ADJ ADJ ADJ	1994 1994 1994 1994 1994 1990 1990 1990	3067 3066 3061 3053 3048 6081 6071 6069 6057 6057 6057 6009 6001 5955 5955 3081 3073	E 60TH PL E 60TH PL E 60TH PL E 60TH PL E 60TH PL STATE STATE STATE STATE STATE STATE STATE STATE STATE STATE STATE E 60TH PL E 60TH PL	DELEON, MIKE TORRES, J CONTRERAS, E LACKO, H MAAT, JESSIE WALNUT PARK DIAL A RIDE HTC RUTH OF CALIF HTG PK ROSCO S BODY SHOP HTG PK FLAME HARDENING CO OF CALIF FLAME HARDENING CO OF CALIF ORTEGA ANDREA HTG PK TACHOS AUTOMOTIVE SERVICE ALLIED ALUMINUM CO ALL STAR COATINGS INC HARRISON MELVIN L HTG PK LOPEZ LUZ HTG PK
ADJ ADJ ADJ ADJ ADJ ADJ ADJ ADJ ADJ ADJ	1994 1994 1994 1994 1994 1990 1990 1990	3067 3066 3061 3060 3053 3048 6081 6071 6069 6057 6057 6057 6009 6001 5955 5955 3081 3073 3073	E 60TH PL E 60TH PL E 60TH PL E 60TH PL E 60TH PL STATE STATE STATE STATE STATE STATE STATE STATE STATE STATE STATE E 60TH PL E 60TH PL E 60TH PL	DELEON, MIKE TORRES, J CONTRERAS, E LACKO, H MAAT, JESSIE WALNUT PARK DIAL A RIDE HTC RUTH OF CALIF HTG PK ROSCO S BODY SHOP HTG PK FLAME HARDENING CO OF CALIF FLAME HARDENING CO OF CALIF ORTEGA ANDREA HTG PK TACHOS AUTOMOTIVE SERVICE ALLIED ALUMINUM CO ALL STAR COATINGS INC HARRISON MELVIN L HTG PK LOPEZ LUZ HTG PK VALENZUELA OLGA HTG PK
ADJ ADJ ADJ ADJ ADJ ADJ ADJ ADJ ADJ ADJ	1994 1994 1994 1994 1994 1990 1990 1990	3067 3066 3061 3053 3048 6081 6071 6069 6057 6057 6057 6009 6001 5955 5955 3081 3073	E 60TH PL E 60TH PL E 60TH PL E 60TH PL E 60TH PL STATE STATE STATE STATE STATE STATE STATE STATE STATE STATE STATE E 60TH PL E 60TH PL	DELEON, MIKE TORRES, J CONTRERAS, E LACKO, H MAAT, JESSIE WALNUT PARK DIAL A RIDE HTC RUTH OF CALIF HTG PK ROSCO S BODY SHOP HTG PK FLAME HARDENING CO OF CALIF FLAME HARDENING CO OF CALIF ORTEGA ANDREA HTG PK TACHOS AUTOMOTIVE SERVICE ALLIED ALUMINUM CO ALL STAR COATINGS INC HARRISON MELVIN L HTG PK LOPEZ LUZ HTG PK

ADJ	1990	3072A	E 60TH PL	PIMENTEL RUBEN J HTG PK
ADJ	1990	3071	BELGRAVE AVE	ALL STAR STOR-ALL HTG PK
ADJ	1990	3067	E 60TH PL	FIGUEROA GUILLERMO HTG PK
ADJ	1990	3066	E 60TH PL	DE LEON MIKE HTG PK
ADJ	1990	3061	E 60TH PL	TORRES JOSEFINA HTG PK
ADJ	1990	3061	E 60TH PL	VASQUEZ BALTAZAR HTG PK
ADJ	1990	3060	E 60TH PL	CONTRERAS EUSTOLIA HTG PK
ADJ	1990	3060	E 60TH PL	VERA ALFONSO HTG PK
ADJ	1990	3054	E 60TH PL	PACHECO FRANCISCO HTG PK
ADJ	1990	3053 1/2	E 60TH PL	LACKO HORTENSIA HTG PK
ADJ	1990	3053 1/2	E 60TH PL	LACKO STEVEN GEO HTG PK
ADJ	1990	3053	E 60TH PL	LOPEZ A HTG PK
ADJ	1990	3048	E 60TH PL	CAMBERO MARIA DEL SOCORRO
ADJ	1990	3048	E 60TH PL	CASTOR JOE & CONNIE HTG PK
ADJ	1990	3048	E 60TH PL	LOPEZ JESUS T HTG PK
ADJ	1990	3047	E 60TH PL	GARCIA TOMAS HTG PK
ADJ	1986	6057	STATE	FLAME HARDENING CO OF CALIF
ADJ	1986	6057	STATE	FLAME HARDENING CO OF CALIF
ADJ	1986	6051	STATE	OEDEKERK MOLD CO HTG PK
ADJ	1986	6023	STATE	DUERKSEN WESLEY E HTG PK
ADJ	1986	6013	STATE	D & R INDUSTRIES HTG PK
ADJ	1986	6009 1/2	STATE	ORTEGA ANDREA HTG PK
ADJ	1986	6001	STATE	TACHOS AUTOMOTIVE SERVICE
ADJ	1986	3081	E 60TH PL	HARRISON MELVIN L HTG PK
ADJ	1986	3073	E 60TH PL	FIERRO MARIA HTG PK
ADJ	1986	3067	E 60TH PL	FIGUEROA GUILLERMO HTG PK
ADJ	1986	3067	E 60TH PL	LIRA ALMA R HTG PK
ADJ	1986	3067	E 60TH PL	NAVARRO FERNANDO HTG PK
ADJ	1986	3066	E 60TH PL	DE LEON MIKE HTG PK
ADJ	1986	3061	E 60TH PL	ARCE ANTONIO P HTG PK
ADJ	1986	3061	E 60TH PL	LLAMAS GREGORIO HTG PK
ADJ	1986	3061	E 60TH PL	TORRES JOSEFINA HTG PK
ADJ	1986	3060	E 60TH PL	CONTRERAS EUSTOLIA HTG PK
ADJ	1986	3060	E 60TH PL	HERNANDEZ FERDINANDO HTG
ADJ	1986	3056	E 60TH PL	HIERRO GEO HTG PK
ADJ	1986	3054	E 60TH PL	PACHECO FRANCISCO HTG PK
ADJ	1986	3048	E 60TH PL	CAMBERO MARIA DEL SOCORRO
ADJ	1986	3048	E 60TH PL	CASTOR JOE & CONNIE HTG PK
ADJ	1986	3048	E 60TH PL	LOPEZ JESUS T HTG PK
ADJ	1986	3047	E 60TH PL	MARTINEZ FIDENCIA HTG PK
ADJ	1981	6071	STATE	LULY SPORTWEAR HTG PK
ADJ	1981	6059	STATE	ROSCOS BODY SHOP HTG PK
ADJ	1981	6057	STATE	HARDENING CO OF CALIF HTG F
ADJ	1981	6057	STATE	HARDENING CO OF CALIF HTG F
ADJ ADJ	1981	6051	STATE	OEDERERK MOLD CO HTG PK
ADJ	1981	6031	STATE	GARNICA PETER HTG PK
ADJ	1981	6021	STATE	LIO ROMY & ANITA T HTG PK
ADJ ADJ	1981	6015	STATE	PODEGRACZ PLASTER MOLDS H
ADJ	1901	0013	JIAIE	

ADJ	1981	6013	STATE	ALL ROUND MACHINE & GRIND
ADJ	1981	6001	STATE	TACHOS AUTOMOTIVE SERVICE
ADJ	1981	5950	S BOYLE AVE	LURIA BROS & CO INC
ADJ	1981	5950	S BOYLE AVE	LURIA BROTHERS & CO INC SCRA
ADJ	1981	3085	E 60TH PL	FERGUSON JAS D HTG PK
ADJ	1981	3081	E 60TH PL	HARRISON MELVIN L HTG PK
ADJ	1981	3074	BELGRAVE AVE	GARCIA ANN HTG PK
ADJ	1981	3073	E 60TH PL	GUTIERREZ MARIA P HTG PK
ADJ	1981	3073	E 61ST	CORONA CARLOTA HTG PK
ADJ	1981	3072	E 60TH PL	BARLAGE FRANK HTG PK
ADJ	1981	3072	E 61ST	LEE L H HTG PK
ADJ	1981	3067	E 60TH PL	PONCE DEBBIE L HTG PK
ADJ	1981	3067	E 60TH PL	FIGUEROA GUILLERMO HTG PK
ADJ	1981	3067	E 60TH PL	SILLAS MIGUEL A HTG PK
ADJ	1981	3067	E 61ST	BASCO DAVID R HTG PK
ADJ	1981	3067	E 61ST	MARIN MARIA I HTG PK
ADJ	1981	3066 1/2	E 61ST	SOTO ROSARIO HTG PK
ADJ	1981	3066	BELGRAVE AVE	MONJE ROBERTO HTG PK
ADJ	1981	3066	E 60TH PL	MIKE HTG PK
ADJ	1981	3061	E 60TH PL	GARCIA RICARDO HTG PK
ADJ	1981	3061	E 60TH PL	LLAMAS GREGORIO HTG PK
ADJ	1981	3061	E 60TH PL	TORRES JOSEFINA HTG PK
ADJ	1981	3060	BELGRAVE AVE	CANO ERNESTO HTG PK
ADJ	1981	3060	E 60TH PL	CARMEN HTG PK
ADJ	1981	3060	E 60TH PL	CONTRERAS EUSTOLIA HTG PK
ADJ	1981	3060	E 60TH PL	HERNANDEZ FERDINANDO HTG
ADJ	1981	3056	BELGRAVE AVE	DELATORRE MARIA HTG PK
ADJ	1981	3056	E 60TH PL	HIERRO GEO HTG PK
ADJ	1981	3054	E 60TH PL	PACHECO FRANCISCO HTG PK
ADJ	1981	3047	E 60TH PL	MARTINEZ FIDENCIA HTG PK
ADJ	1976	6071	STATE ST	Luly Sportswear
ADJ	1976	6069	STATE ST	Roscos Body Shop
ADJ	1976	6065	STATE ST	Hernandez Guadalupe
ADJ	1976	6057	STATE ST	Flame Hardening Co Of Calif
ADJ	1976	6057	STATE ST	FLAME HARDENING CO OF CALIF
ADJ	1976	6034	STATE ST	Anderson Porter L
ADJ	1976	6021	STATE ST	Machado Felipe
ADJ	1976	6015	STATE ST	Podegracz Plaster Molds
ADJ	1976	6013	STATE ST	Oedekerk Mold Co
ADJ	1976	6001	STATE ST	Belgrave Engine Repair
ADJ	1976	5955	STATE ST	BRUMLEY DONALDSON CO
ADJ	1976	5955	STATE ST	Public Scales
ADJ	1976	5950	S BOYLE AVE	LURIA BROTHERS & CO INC scrap
ADJ	1976	3081	60TH PL	Harrison Melvin L
ADJ	1976	3074	BELGRAVE AVE	Garcia Ann
ADJ	1976	3074	60TH PL	Brown Wm L
ADJ	1976	3073	60TH PL	Harris Jas
ADJ	1976	3073	61ST ST	Rodriguez Alejandrina
/ [0]	1970	5075	010101	nounguez mejanarina

ADJ	1976	3073	61ST ST	Corona Carlota
ADJ	1976	3072	60TH PL	Pimentel Ruben J
ADJ	1976	3072	60TH PL	Barlage Frank
ADJ	1976	3067	60TH PL	Ezcurra Jose
ADJ	1976	3067	60TH PL	Lopez Juventino
ADJ	1976	3067	60TH PL	Figueroa Guillermo
ADJ	1976	3066	60TH PL	De Leon Mike
ADJ	1976	3061	60TH PL	Espana Mario
ADJ	1976	3061	60TH PL	Aguirre Patricia
ADJ	1976	3061	60TH PL	Figueroa Agustin
ADJ	1976	3061	60TH PL	Torres Josefina
ADJ	1976	3061	60TH PL	Santana Miguel V
ADJ	1976	3060	60TH PL	Hernandez Ferdinando
ADJ	1976	3060	60TH PL	Contreras Eustolia
ADJ	1976	3060	BELGRAVE AVE	Cano Ernesto
ADJ	1976	3056	60TH PL	Hierro Geo
ADJ	1976	3056	BELGRAVE AVE	Bretado Febronio
ADJ	1976	3053	60TH PL	Hidalgo Hortensia
ADJ	1976	3053	60TH PL	Lacko Steven Geo
ADJ	1976	3047	60TH PL	Martinez Fidencia
ADJ	1976	3047	60TH PL	Ortega Rolando
ADJ	1971	6071	STATE	Johnnys Mobile Lubrication Servi
ADJ	1971	6071	STATE	Johnnys Fleet Service
ADJ	1971	6071	STATE	JOHNNYS FLEET SERVICE
ADJ	1971	6057	STATE	FLAME HARDENING CO OF Califo
ADJ	1971	6051	STATE	SPACIFIC GEARS & PRODUCTS CO
ADJ	1971	6015	STATE	State Pattern Co
ADJ	1971	6015	STATE	Podegracz Plaster Molds
ADJ	1971	6013	STATE	Oedekerk Mold Co
ADJ	1971	6001	STATE	Belgrave Engine Repair
ADJ	1971	5955	STATE	BRUMLEY DONALDSON CO Genl
ADJ	1971	5955	STATE	Public Scales
ADJ	1971	5950	S BOYLE AVE	LURIA BROTHERS & CO INC scrap
ADJ	1971	3081	E 60TH PL	Harrison Melvin L
ADJ	1971	3073	E 60TH PL	Cheng Shu Lin
ADJ	1971	3072	E 60TH PL	Pimentel Ruben J
ADJ	1971	3072	E 60TH PL	Barlage Frank
ADJ	1971	3072	E 61ST	Lee L H
ADJ	1971	3067	E 60TH PL	Fierro Arturo
ADJ	1971	3067	E 60TH PL	Marichalar Gabriel
ADJ	1971	3067	E 60TH PL	Fernandez Felipe
ADJ	1971	3067	E 60TH PL	Ezcurra Jose
ADJ	1971	3067	E 61ST	Barragan Leandro
ADJ	1971	3067	E 61ST	Greenfield Everett
ADJ	1971	3067	E 61ST	Clarke Lillie M
ADJ	1971	3066	E 60TH PL	De Leon Mike
ADJ	1971	3061	E 60TH PL	La Mantain Anne C
ADJ	1971	3061	E 60TH PL	Santana Miguel V

ADJ	1971	3060	E 60TH PL	Montijo Nancy
ADJ	1971	3060	E 60TH PL	Montijo Tony
ADJ	1971	3060	E 60TH PL	Hernandez Ferdinande
ADJ	1971	3060	E 60TH PL	Herrera Chris
ADJ	1971	3056	E 60TH PL	Morales Lou
ADJ	1971	3056	E 60TH PL	Hierro Geo
ADJ	1971	3053	E 60TH PL	Quesada Ana M
ADJ	1971	3053	E 60TH PL	Lacko Steven Geo
ADJ	1971	3053	E 60TH PL	Quesada Alcides R
ADJ	1971	3048	E 60TH PL	Mitchell Janice
ADJ	1971	3048	E 60TH PL	Pritchard Chas
ADJ	1971	3048	E 60TH PL	Pritchard Juanita
ADJ	1971	3047	E 60TH PL	Padilla Francisco
ADJ	1971	3047	E 60TH PL	Marrero Jorge
ADJ	1971	3047	E 60TH PL	Garcia Cevero
ADJ	1970	5950	S BOYLE AVE	LIPSETT STEEL PRODUCTS INC
ADJ	1970	5950	S BOYLE AVE	LIPSETT STEEL PRODUCTS INC
ADJ	1970	5950	S BOYLE AVE	LIPSETT STEEL PRODUCTS INC
ADJ	1970	6071	STATE	Johnnys Mobile Lubrication Serv
ADJ	1967	6071	STATE	Johnnys Fleet Serv
ADJ	1967	6071	STATE	JOHNNYS FLEET SERVICE
ADJ	1967	6057	STATE	FLAME HARDENING CO OF Califo
ADJ	1967 1067	6057 6051	STATE	
ADJ	1967	6051	STATE	SPACIFIC GEARS & PRODUCTS CO
ADJ	1967	6015	STATE	State Pattern Co
ADJ	1967	6015	STATE	Podegracz Plaster Molds
ADJ	1967	6013	STATE	Oedekerk Mold Co
ADJ	1967	6009	STATE	Rowlett Harry
ADJ	1967	6001	STATE	Belgrave Engine Repair
ADJ	1967	5955	STATE	BRUMLEY DONALDSON CO
ADJ	1967	5955	STATE	Public Scales
ADJ	1967	3083	E 60TH PL	Harrison Charlene A
ADJ	1967	3081	E 60TH PL	Harrison Melvin L
ADJ	1967	3080	E 61ST ST	Frawley M H
ADJ	1967	3075	E 61ST ST	Gonzalez Narciso
ADJ	1967	3073	E 60TH PL	Gallegos G W
ADJ	1967	3073	E 60TH PL	De Leon Manuel
ADJ	1967	3073	E 60TH PL	De Leon Inez
ADJ	1967	3072	E 60TH PL	Pimentel Ruben J
ADJ	1967	3072	E 60TH PL	Barlage F G
ADJ	1967	3067	60TH PL	Zapata Juan C
ADJ	1967	3067	E 60TH PL	Turpin Arthur
ADJ	1967	3067	E 60TH PL	Adams Ted J
ADJ	1967	3066	E 60TH PL	De Leon Mike
ADJ	1967	3061	E 60TH PL	Gonzalez Gerardo
ADJ	1967	3061	E 60TH PL	La Mantain Anne C
ADJ	1967	3061	E 60TH PL	Rodriguez Salvador
ADJ	1967	3061	E 60TH PL	Santana Miguel V

ADJ	1967	3061	E 60TH PL	Trujillo Robt
ADJ	1967	3060	60TH PL	Gomez David
ADJ	1967	3060	60TH PL	Garcia Vicente Q
ADJ	1967	3060	E 60TH PL	Peteque Frank A
ADJ	1967	3056	E 60TH PL	Minich Nick
ADJ	1967	3056	E 60TH PL	Chapa Mela
ADJ	1967	3054	E 60TH PL	Leplat Ernest E
ADJ	1967	3053	E 60TH PL	Lacko Stella
ADJ	1967	3048	E 60TH PL	Pritchard Chas
ADJ	1967	3048	E 60TH PL	Pritchard Juanita
ADJ	1967	3048	E 60TH PL	Rovirosa Jas
ADJ	1967	3047	E 60TH PL	Coin Nelson A
ADJ	1967	3047	E 60TH PL	Garcia Cevero
ADJ	1967	3047	E 60TH PL	Sanchez Justo A
ADJ	1967	3047	E 60TH PL	Sanchez Orlando
ADJ	1965	5950	S BOYLE AVE	LIPSETT STEEL PRODUCTS INC
ADJ	1964	6100	S BOYLE AVE	STEEL CASTING CO A DIV OF SHA
ADJ	1964	5950	S BOYLE AVE	LIPSETT STEET PRODUCTS INC
ADJ	1962	6100	S BOYLE AVE	STEEL CASTING CO A DIV OF SHA
ADJ	1962	6100	S BOYLE AVE	STEEL CASTING CO A DIV OF SHA
ADJ	1962	6100	S BOYLE AVE	STEEL CASTING CO A DIV OF SHA
ADJ	1962	6069	STATE	Baker L A pattrn makr
ADJ	1962	6057	STATE	COLUMBIA INDUSTRIES INC
ADJ	1962	6051	STATE	Bouffard Micro Mach Co
ADJ	1962	6015	STATE	State Pattern Co
ADJ	1962	6015	STATE	Podegracz Plaster Molds
ADJ	1962	6013	STATE	Oedekerk Mold Co
ADJ	1962	6009	STATE	Messenger Evelyn
ADJ	1962	6009	STATE	Messenger Carl
ADJ	1962	6009	STATE	Canizales Anthony G
ADJ	1962	6001	STATE	Belgrave Engine Repair
ADJ	1962	5955	STATE	BRUMLEY DONALDSON CO
ADJ	1962	5955	STATE	Public Seales
ADJ	1962	5950	S BOYLE AVE	Lipsett Steel Products Inc
ADJ	1962	5950	S BOYLE AVE	LSPSETT STEEL PRODUCTS INC
ADJ	1962	5950	S BOYLE AVE	Lipsett Div Luria Bros & Co Inc
ADJ	1962	5950	S BOYLE AVE	LIPSETT STEEL PRODUCTS INC
ADJ	1962	3081	E 60TH PL	Harrison Melvin L
ADJ	1962	3073	E 60TH PL	Hodges T R
ADJ	1962	3073	E 61ST	Costales Jean E
ADJ	1962	3072	E 60TH PL	Pimentel Jesus
ADJ	1962	3072	E 61ST	Lee L H
ADJ	1962	3067	E 60TH PL	Cakrian Hovsia
ADJ	1962	3067	E 60TH PL	Houck B A
ADJ	1962	3067	E 60TH PL	Weiss Jean E
ADJ	1962	3067	E 60TH PL	Wheeler Eve
ADJ	1962	3067	E 61ST	Seals Chas
ADJ	1962	3067	E 61ST	Barragan Leandro
, (0)	1302	5007	2 0101	Barragan Leanaro

ADJ	1962	3066	E 60TH PL	De Leon Mike
ADJ	1962	3066	E 60TH PL	Cartwright Paul R
ADJ	1962	3061	E 60TH PL	Elswick Lin
ADJ	1962	3061	E 60TH PL	Larsen F Randall
ADJ	1962	3061	E 60TH PL	Rodriguez Tony
ADJ	1962	3061	E 60TH PL	Shirley Frank L
ADJ	1962	3060	E 60TH PL	Estrada Lazara
ADJ	1962	3056	E 60TH PL	Figueroa Charleen N
ADJ	1962	3056	E 60TH PL	Figueroa Anthony E
ADJ	1962	3054	E 60TH PL	Simmons T E
ADJ	1962	3053	E 60TH PL	Klages Bertie M
ADJ	1962	3053	E 60TH PL	Lacko Stella
ADJ	1962	3048	E 60TH PL	Rice Wm B
ADJ	1962	3047	E 60TH PL	Justice E R Mrs
ADJ	1962	6100	S BOYLE AVE	L A STEEL CASTING CO
ADJ	1958	6100	S BOYLE AVE	L A STEEL CASTING CO
ADJ	1958	6100	S BOYLE AVE	L A STEEL CASTING CO
ADJ	1958	6077	STATE ST	Turner M F
ADJ	1958	6073	STATE ST	Rays Mach Shop
ADJ ADJ	1958	6069	STATE ST	Richardson Pattern & mfg Co
		6069		-
ADJ	1958		STATE ST	Baker L A pattrn makr
ADJ	1958	6065	STATE ST	Slavenski Jos
ADJ	1958	6057	STATE ST	COLUMBIA INDUSTRIES INC
ADJ	1958	6035	STATE ST	Halverson Theo
ADJ	1958	6025	STATE ST	Varenas Stanley
ADJ	1958	6025	STATE ST	Tillotson Ada
ADJ	1958	6015	STATE ST	State Pattern Co
ADJ	1958	6013	STATE ST	Oedekrek Mold Co
ADJ	1958	6009	STATE ST	Messenger Carl
ADJ	1958	6003	STATE ST	Freestone Radiator Serv
ADJ	1958	6001	STATE ST	Korsoft Engineering Co
ADJ	1958	6000	S BOYLE AVE	BETHLEHEM PACIFIC COAST STEE
ADJ	1958	6000	S BOYLE AVE	Genl Sales Ofcs
ADJ	1958	6000	S BOYLE AVE	BETHLEHEM PACIFIC COAST STEE
ADJ	1958	6000	S BOYLE AVE	Fabricating Sales
ADJ	1958	6000	S BOYLE AVE	BETHLEHEM PACIFIC COAST STEE
ADJ	1958	6000	S BOYLE AVE	Fabricated Steel Construction Div
ADJ	1958	5955	STATE ST	Brumley Donaldson Co
ADJ	1958	5955	STATE ST	Public Scales
ADJ	1958	5950	S BOYLE AVE	LIPSETT STEEL PRODUCTS INC
ADJ	1958	3083	E 60TH PL	Stephens Robt J
ADJ	1958	3081	E 60TH PL	Harrison Melvin L
ADJ	1958	3073	E 60TH PL	Hodges T R
ADJ	1958	3073	E 61ST ST	Self Vivian
ADJ	1958	3072	E 60TH PL	Pimentel Jesus
ADJ	1958	3066	BELGRAVE AVE	Summerfield R B
ADJ	1958	3066	E 60TH PL	Fiddler David H Sr
ADJ	1958	3066	E 60TH PL	Charpentier Alberta

ADJ	1958	3060	BELGRAVE AVE	Lewis Ada
ADJ	1958	3060	E 60TH PL	Mc Bride Melvin H
ADJ	1958	3056	E 60TH PL	Riffel Geo
ADJ	1958	3056	E 60TH PL	Delgado Miguel C
ADJ	1958	3054	BELGRAVE AVE	Brown Beryl
ADJ	1958	3054	E 60TH PL	Simmons T E
ADJ	1958	3054	E 60TH PL	Dillon Chas W
ADJ	1958	3053	E 60TH PL	Lacko Stella
ADJ	1958	3033	E 60TH PL	Pounds Geo W
ADJ	1958	3048	E 60TH PL	Justice E R Mrs
		6100		
ADJ	1957 1056		S BOYLE AVE	L A STEEL CASTING CO
ADJ	1956	6100	S BOYLE AVE	L A STEEL CASTING CO
ADJ	1951	6200	STATE ST	State HtgPrk Dodwell A D
ADJ	1951	6077	STATE ST	State HtgPrk Shaffer Dorothy M r
ADJ	1951	6077	STATE ST	State HtgPrk Shaffer Joe r
ADJ	1951	6073	STATE ST	State HtgPrk C A Mfg Co
ADJ	1951	6069	STATE ST	State HtgPrk Richardson Pattern
ADJ	1951	6063	STATE ST	State HtgPk Cain H F r
ADJ	1951	6061	STATE ST	State HtgPrk Fire Retardent Chen
ADJ	1951	6061	STATE ST	State HtgPrk Walder Zeke Fire Re
ADJ	1951	6057	STATE ST	State HtgPrk Columbia Industries
ADJ	1951	6051	STATE ST	State HtgPrk Gaiety Cafe
ADJ	1951	6025	STATE ST	State HtgPrk Tillotson Ada r
ADJ	1951	6023	STATE ST	State HtgPrk Gillespie Rex E r
ADJ	1951	6015	STATE ST	State HtgPrk State Pattern Co
ADJ	1951	6013	STATE ST	State HtgPk Anchor Mold Co
ADJ	1951	6003	STATE ST	State HtgPrk Freestone Radiator
ADJ	1951	3083	60TH PL E	E 60th Pl HtgPrk Stalker O J r
ADJ	1951	3081	60TH PL E	E 60th Pl HtgPrk Harrison Melvin
ADJ	1951	3074	BELGRAVE AVE	Belgrve Av HtgPrk West Alice W r
ADJ	1951	3073	60TH PL E	E 60th Pl HtgPk
ADJ	1951	3073	60TH PL E	Gallegos G W r
ADJ	1951	3073	60TH PL E	E 60th Pl HtgPrk Hodges T R r
ADJ	1951	3072	60TH PL E	E 60th Pl HtgPk Pimentel Jesus r
ADJ	1951	3067	60TH PL E	E 60th Pl HtgPrk Pugh Harry N rlt
ADJ	1951	3066	60TH PL E	E 60th Pl HtgPk De Mattia Maria
ADJ	1951	3066	BELGRAVE AVE	Belgrve Av HtgPrk Summerfield R
ADJ	1951	3060	60TH PL E	60th Pl HtgPrk Todd Ninn r
ADJ	1951	3060	60TH PL E	E 60th Pl HtgPrk Chiachi Jos M r
		3060	BELGRAVE AVE	-
ADJ	1951			Belgrave Av HtgPk Lewis Ada r
ADJ	1951	3056	60TH PL E	E 60th Pl HtgPrk Poyner Floyd r
ADJ	1951	3056	60TH PL E	E 60th Pl HtgPrk Saunders Ralph
ADJ	1951	3056	BELGRAVE AVE	Belgrave Av HtgPk Seger John B r
ADJ	1951	3054	60TH PL E	E 60th Pl HtgPrk Dillon Chas W r
ADJ	1951	3054	60TH PL E	E 60th Pl HtgPrk Simmons T E r
ADJ	1951	3054	BELGRAVE AVE	Belgrve Av HtgPrk Brown Beryl r
ADJ	1951	3053	60TH PL E	E 60th Pl HtgPrk Lacko S G r
ADJ	1942	6000	S BOYLE AV VERNON	Office

ADJ	1933	3081	E 60TH PL	Powers Alf locksmith
ADJ	1929	6005	S BOYLE AVE	SMITH Henry Ida gro

PUBLISHER

Cole Information Services Cole Information Services Haines Company, Inc **Cole Information Services Cole Information Services Cole Information Services Cole Information Services** Haines & Company Haines & Company **Cole Information Services Cole Information Services Cole Information Services** Cole Information Services **Cole Information Services Cole Information Services** Pacific Bell **Pacific Telephone** Los Angeles Directory Co. Los Angeles Directory Co. **Cole Information Services Cole Information Services** **Cole Information Services Cole Information Services** Cole Information Services **Cole Information Services Cole Information Services** Cole Information Services **Cole Information Services Cole Information Services** Cole Information Services **Cole Information Services Cole Information Services** **Cole Information Services Cole Information Services** Cole Information Services **Cole Information Services Cole Information Services** Cole Information Services **Cole Information Services Cole Information Services** Cole Information Services **Cole Information Services Cole Information Services** **Cole Information Services Cole Information Services** Haines Company, Inc Haines Company, Inc

Haines Company, Inc Haines Company, Inc Haines Company, Inc Haines Company, Inc Haines Company, Inc Haines Company, Inc Haines Company, Inc Haines Company, Inc Haines Company, Inc Haines Company, Inc Haines Company, Inc Haines Company, Inc Haines Company, Inc Haines Company, Inc Haines Company, Inc Haines Company, Inc Haines Company, Inc Haines Company, Inc Haines Company, Inc Haines Company, Inc Haines Company, Inc Haines Company, Inc Haines Company, Inc Haines Company, Inc Haines Company, Inc Haines Company, Inc Haines Company, Inc Haines Company, Inc Haines Company, Inc Haines Company, Inc Haines Company, Inc Haines Company, Inc Haines Company, Inc Haines Company, Inc Haines Company, Inc Haines Company, Inc Haines Company, Inc Haines Company, Inc Haines Company, Inc Haines Company, Inc Haines Company, Inc **Cole Information Services Cole Information Services** **Cole Information Services Cole Information Services** Cole Information Services **Cole Information Services Cole Information Services** Cole Information Services **Cole Information Services Cole Information Services** Cole Information Services **Cole Information Services Cole Information Services**

Cole Information Services Cole Information Services Cole Information Services Cole Information Services Cole Information Services Haines & Company Haines & Company

Haines & Company Haines & Company Haines & Company **Cole Information Services Cole Information Services Cole Information Services** Cole Information Services **Cole Information Services Cole Information Services** Cole Information Services **Cole Information Services Cole Information Services** **Cole Information Services Cole Information Services** Cole Information Services **Cole Information Services** Pacific Bell Pacific Bell

Pacific Bell Pacific Bell Pacific Bell Pacific Bell Pacific Bell Pacific Bell Pacific Bell Pacific Bell Pacific Bell Pacific Bell Pacific Bell Pacific Bell Pacific Bell Pacific Bell Pacific Bell Pacific Bell Pacific Bell Pacific Bell Pacific Bell Pacific Bell Pacific Bell Pacific Bell Pacific Bell Pacific Bell Pacific Bell Pacific Bell Pacific Bell Pacific Bell Pacific Bell Pacific Bell Pacific Bell Pacific Bell Pacific Bell Pacific Bell Pacific Bell Pacific Bell Pacific Bell Pacific Bell Pacific Bell Pacific Bell **Pacific Telephone** Pacific Telephone **Pacific Telephone Pacific Telephone Pacific Telephone Pacific Telephone** Pacific Telephone Pacific Telephone

Pacific Telephone Pacific Telephone Pacific Telephone **Pacific Telephone** Pacific Telephone & Telegraph Co. Los Angeles Directory Co.

Los Angeles Directory Co. Los Angeles Directory Co. **Raw Land Parcel**

Cottonwood Ave & Quincy St Moreno Valley, CA 92555

Inquiry Number: 6472033.5 May 03, 2021

The EDR-City Directory Image Report

6 Armstrong Road Shelton, CT 06484 800.352.0050 www.edrnet.com

Environmental Data Resources Inc

TABLE OF CONTENTS

SECTION

Executive Summary

Findings

City Directory Images

Thank you for your business. Please contact EDR at 1-800-352-0050 with any questions or comments.

Disclaimer - Copyright and Trademark Notice

This Report contains certain information obtained from a variety of public and other sources reasonably available to Environmental Data Resources, Inc. It cannot be concluded from this Report that coverage information for the target and surrounding properties does not exist from other sources. NO WARRANTY EXPRESSED OR IMPLIED, IS MADE WHATSOEVER IN CONNECTION WITH THIS REPORT. ENVIRONMENTAL DATA RESOURCES, INC. SPECIFICALLY DISCLAIMS THE MAKING OF ANY SUCH WARRANTIES, INCLUDING WITHOUT LIMITATION, MERCHANTABILITY OR FITNESS FOR A PARTICULAR USE OR PURPOSE. ALL RISK IS ASSUMED BY THE USER. IN NO EVENT SHALL ENVIRONMENTAL DATA RESOURCES, INC. BE LIABLE TO ANYONE, WHETHER ARISING OUT OF ERRORS OR OMISSIONS, NEGLIGENCE, ACCIDENT OR ANY OTHER CAUSE, FOR ANY LOSS OR DAMAGE, INCLUDING. WITHOUT LIMITATION, SPECIAL, INCIDENTAL, CONSEQUENTIAL, OR EXEMPLARY DAMAGES. ANY LIABILITY ON THE PART OF ENVIRONMENTAL DATA RESOURCES, INC. IS STRICTLY LIMITED TO A REFUND OF THE AMOUNT PAID FOR THIS REPORT. Purchaser accepts this Report "AS IS". Any analyses, estimates, ratings, environmental risk levels or risk codes provided in this Report are provided for illustrative purposes only, and are not intended to provide, nor should they be interpreted as providing any facts regarding, or prediction orforecast of, any environmental risk for any property. Only a Phase I Environmental Site Assessment performed by an environmental professional can provide information regarding the environmental risk for any property. Additionally, the information provided in this Report is not to be construed as legal advice.

Copyright 2020 by Environmental Data Resources, Inc. All rights reserved. Reproduction in any media or format, in whole or in part, of any report or map of Environmental Data Resources, Inc. or its affiliates is prohibited without prior written permission.

EDR and its logos (including Sanborn and Sanborn Map) are trademarks of Environmental Data Resources, Inc. or its affiliates. All other trademarks used herein are the property of their respective owners.

EXECUTIVE SUMMARY

DESCRIPTION

Environmental Data Resources, Inc.'s (EDR) City Directory Report is a screening tool designed to assist environmental professionals in evaluating potential liability on a target property resulting from past activities. EDR's City Directory Report includes a search of available city directory data at 5 year intervals.

RECORD SOURCES

EDR's Digital Archive combines historical directory listings from sources such as Cole Information and Dun & Bradstreet. These standard sources of property information complement and enhance each other to provide a more comprehensive report.

EDR is licensed to reproduce certain City Directory works by the copyright holders of those works. The purchaser of this EDR City Directory Report may include it in report(s) delivered to a customer. Reproduction of City Directories without permission of the publisher or licensed vendor may be a violation of copyright.

RESEARCH SUMMARY

an har age an artista entres o rate

The following research sources were consulted in the preparation of this report. A check mark indicates where information was identified in the source and provided in this report.

<u>Year</u>	Target Street	<u>Cross Street</u>	<u>Source</u>
2017	\checkmark		EDR Digital Archive
2014	\checkmark		EDR Digital Archive
2010	\checkmark		EDR Digital Archive
2005	\checkmark		EDR Digital Archive
2000	\checkmark		EDR Digital Archive
1995	\checkmark		EDR Digital Archive
1992	\checkmark		EDR Digital Archive
1985	\checkmark		Haines Criss-Cross Directory
1980	\checkmark		Haines Criss-Cross Directory
1976	\checkmark		Haines Criss-Cross Directory
1971			Haines Criss-Cross Directory

FINDINGS

TARGET PROPERTY STREET

Cottonwood Ave & Quincy St Moreno Valley, CA 92555

2010

2005

2000

1995

1992

1985

1980

1976

1971

pg A6

pg A8

pg A10

pg A12

pg A14

pg A16

pg A19

pg A21

_

<u>Year</u>	<u>CD Image</u>	<u>Source</u>	
COTTON	NOOD AVE		
2017	pg A1	EDR Digital Archive	
2014	pg A3	EDR Digital Archive	
2010	pg A5	EDR Digital Archive	
2005	pg A7	EDR Digital Archive	
2000	pg A9	EDR Digital Archive	
1995	pg A11	EDR Digital Archive	
1992	pg A13	EDR Digital Archive	
1985	pg A15	Haines Criss-Cross Directory	
1980	pg A17	Haines Criss-Cross Directory	
1980	pg A18	Haines Criss-Cross Directory	
1976	pg A20	Haines Criss-Cross Directory	
1971	-	Haines Criss-Cross Directory	Street not listed in Source
QUINCY S	<u>5T</u>		
2017	pg A2	EDR Digital Archive	
2014	pg A4	EDR Digital Archive	

EDR Digital Archive

Haines Criss-Cross Directory

Haines Criss-Cross Directory

Haines Criss-Cross Directory

Haines Criss-Cross Directory


Street not listed in Source

FINDINGS

CROSS STREETS

No Cross Streets Identified

City Directory Images



Cross Street

-

Source EDR Digital Archive

COTTONWOOD AVE 2017

26321	WHITAKER, MITCHELL B
26341	AGRAS, CONRADO O
26345	FELDON, CHRISTINE A
26401	FLORES, ADRIAN
26421	PORRAS, INGRID M
26481	RAPID ROOFING CO
26700	MORENO VALLEY UNIFIED SCHOOL DISTRIC
27020	COLLINS, LINDA B
27040	SCARFONE, CHRIS L
27041	BROWN, ANTWON
27089	VICTORIA, SILVIANO M
27115	MORELAND, KAREN L
27132	CORDENIS, ANTONIO J
27241	CARRILLO, HECTOR
27255	BROCKMUELLER, LARRY D
27289	SILVA, JONATHAN C
27293	PRECIADO, EMA
27305	GLOD, CAREN C
27315	BROWN, JAMES D
27331	ALATORRE, JAVIER R
27381	MENKE, ROBERT
27383	, -
27385	
27389	CORNELL, JAX
27395	WARD, PRINCE L
27499	PANTELAKIS, MICHAEL G
27520	BARKELY, JAROD V
27521	LASTER, EDUARD K
27530	KATZ, BARRY E
27591	GONZALEZ, OSCAR F
27603	CHACON, DENISE J
27634	ROMANDETTA, RICK
27640	JIMENEZ, FERNANDO
27764	DOUGHTY, WILLIAM C
27784	COOPER, BRUCE G



Cross Street

-

Source EDR Digital Archive

QUINCY ST 2017

11051 YOUNG, LLOYD A NAROG, MARCIA G 11151 11177 PENTONEY, MICHAEL L 11233 COVARRUBIAS, LUIS M 11285 LEOCADIO, LARRY T 11305 HALE, DARRYL O 11325 CASTILLO, JENNIFER 11345 RUIZ, RICHARD R 11365 SORIANO, RUBEN F 11405 OSHIA, JOSEPH L 11425 ROBINSON, JOHNNY M 11445 BESSERMIN, DAVID M 11465 BERRINGER, ALICE F 11485 RIVERO, ARNOLDO I



Cross Street

-

Source EDR Digital Archive

COTTONWOOD AVE 2014

26321	WHITAKER, MITCHELL B
26341	GRAHAM AIR CONDITIONING & HEATING
	LUCERO, KELCEE
26345	FELDON, DAVONA
26401	FLORES, ADRIAN
26421	PORRAS, I
26481	GONZALEZ, ROMULO R
	RAPID ROOFING CO
26700	MORENO VALLEY UNIFIED SCHOOL DISTRIC
27020	BAILEY, KAREN A
27027	OCCUPANT UNKNOWN,
27034	MONROY, JOSE L
27040	SCARFONE, DORIS M
27041	MCDONALD, EBONY
27089	MUNOZ, JOSE
27115	MORELAND, KAREN L
27130	HERNANDEZ, ANTONIO B
27132	CORDENIS, NEIL
27241	SERANO, HECTOR
27255	
27289) -
27293	OCCUPANT UNKNOWN,
27305	GLOD, CAREN C
27315	BROWN, JAMES D
27331	SALVADOR, ALATORRE
27381	,
27383	STEVENS, SONIA
27385	OCCUPANT UNKNOWN,
27389	CORNELL, JAX
27395	WARD, PRINCE L
27476	HAMILTON, VAL V
27499	-)
27520	
27521	LASTER, PERISH
27530	KATZ, BARRY E
27591	GONZALEZ, OSCAR F
27603	CHACON, R
27624	LINKE, HANNES M
27634	ROMANDETTA, RICK
27640	
27764	
27784	OCCUPANT UNKNOWN,
27826	NUTT, KENNETH D



_

Source EDR Digital Archive

QUINCY ST 2014

11051 YOUNG, ALLEN 11121 MCKINLEY, SCOTT E 11151 NAROG, MARCIA G 11177 PENTONEY, MICHAEL L 11233 COVARRUBIAS, LUIS M 11285 PRAX, LINDA 11305 HALE, DARRYL O 11325 CASTILLO, JENNIFER 11345 RUIZ, RICHARD R 11365 SORIANO, RUBEN F 11385 CORTEZ, EDWARD F 11405 OSHIA, JOSEPH L 11425 ROBINSON, JOHNNY M 11445 ABUGHOUSH, HANA 11465 BERRINGER, ALICE F 11485 ROMA, DAVID P



-


26321	WHITAKER, MITCHELL B
26341	VEGA, JESUS
26401	FLORES, ADRIAN
26421	OCCUPANT UNKNOWN,
26431	HOLT, RICHARD
26481	GONZALEZ, DIONISIO T
	RAINBOW ROOF CO
	RAPID ROOFING CO
26700	MORENO ELEMENTARY SCHOOL
27027	COSTA, RICARDO J
27034	MONROY, JOSE L
27040	SCARFONE, LAWRENCE L
27041	MCDONALD, LATEISHA
27089	MUNOZ, JOSE
27115	MORELAND, KAREN J
27130	HERNANDEZ, ANTONIO B
27132	CORDENIS, ANTONIO J
27293	MONROY, JOSE
27315	DWIGHT, LESLEY R
27331	ARELLANO, JAVIER
27381	WEAR, CHARLES R
27383	YURAKOVA, VITALINA
27385	OCCUPANT UNKNOWN,
27389	PRESTON, ERA M
27395	WARD, PRINCE L
27476	HAMILTON, VAL V
27499	PANTELAKIS, MICHAEL G
27520	,
27521	OCCUPANT UNKNOWN,
27530	,
27591	BARNUM, E
27603	,
27624	OCCUPANT UNKNOWN,
27634	ROMANDETTA, KYLE
27640	BELOTE, THOMAS R
27764	DOUGHTY, WILLIAM C
27784	COOPER, BRUCE G
27826	NUTT, KENNETH D



-

QUINCY ST 2010

11051 YOUNG, ALLEN 11121 MCKINLEY, DARYEL W 11151 MORTON, ELEANOR E 11177 PENTONEY, MICHAEL L 11233 COVARRUBIAS, LUIS M 11305 HALE, DARRYL O 11325 LIEBERMAN, FRANK D 11345 RUIZ, RICHARD R 11365 SORIANO, RUBEN F 11385 CORTEZ, EDWARD F 11405 OSHIA, JOSEPH L 11425 ROBINSON, JOHNNY M 11445 OCCUPANT UNKNOWN, 11465 BERRINGER, CHARLES A 11485 RIVERO, ARNOLDO I



-

Source EDR Digital Archive

26321	
26341	
26345 26421	
	RAINBOW ROOFING CO
20401	ZABALZA, DIANA
26700	
	MORAN, ESTER
27034	
27040	
27041	
27089	
27115	
27130	HERNANDEZ, ANTONIO B
27132	CORDENIS, ANTONIO J
27241	FERNANDEZ, FERDINAND F
27255	BROCKMUELLER, LARRY D
27289	SANCHEZ, JUAN C
27305	GLOD, RICHARD M
27331	SHAH, SUNITI
	SMITH, KAREN
	OCCUPANT UNKNOWN,
	WARD, PRINCE L
27476	MISSION VALLEY LLAMAS
	OCCUPANT UNKNOWN,
	PANTELAKIS, BERT E
27520	
27521	,
27530	
27591	BARNUM, E
27603	
27624	LINKE, HANNES M ROMANDETTA, DOMINICK N
	BELOTE, THOMAS R
27640	
	NUTT, KENNETH D
29260	KINDEL, JOHN N
20200	



-

Source EDR Digital Archive

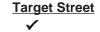
QUINCY ST 2005

MCKINLEY, DARYEL W
OCCUPANT UNKNOWN,
PENTONEY, MICHAEL L
SID, RAY J
TRAX, LINDA V
HALE, DARRYL O
HERNADEZ, RICHARD
RUIZ, RICHARD I
SORIANO, RUBEN F
CORTEZ, EDWARD F
OSHIA, JOSEPH L
ROBINSON, JOHNNY M
COLLINS, MINA
BERRINGER, CHARLES A
RIVERO, ARNOLDO



-

26321 26341	GREEN, NANCY
00045	HOLT, RICHARD
26345	
26401	
26421	,
26700	OCCUPANT UNKNOWN,
	OCCUPANT UNKNOWN,
	SCARFONE, L
27040	
	PEREA, JUAN
	JONES, JOHN
-	ANDERSON, CARL
	EDMISTON, ALICE
	HOFMAN, E T
27289	TYNDALL, DAVID L
27293	HACKER, RICHARD L
27315	BROWN, DOUG
27331	ONA, KENJI C
27381	SMITH, KAREN
27385	SONCRANT, FRED
27389	PRESTON, C E
	WARD, PRINCE
27476	HAMILTON, H
27499	OCCUPANT UNKNOWN,
27520	OCCUPANT UNKNOWN,
27521	CARLSON, BERGER
27530	BUCK, ROBERT D
27591	HEIL, RICHARD
27603	CHACON, JUAN
27624	MCNEIL, DAVID
27634	
27764 27784	DOUGHTY, WILLIAM C COOPER, BRUCE G
27784	NUTT, KENNETH D
	HUSTON FERGUSON APIARIES
21313	HOUTONT ENGUSON AFIARIES

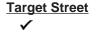


-

Source EDR Digital Archive

QUINCY ST 2000

11051 DUERR, GEORGIA11485 RIVERO, ARNOLDO



-

26285	-)
00004	ROBERT JACKSON
26321	WHITAKER, M
26341	
26345	- ,
26401	BOOTH, LONNIE J
26421	OCCUPANT UNKNOWNN
26481	
	MORENO ELEMENTARY SCHOOL
	ESQUIVEL, JEF
	MACIBOBA, BILL
27040	
27041	WAITD, NEWTON
27089	
27115	
	SENGER, KAREN
	GARTEN, FRED B
27241	EDMISTON, ALICE
	HOFMAN, E T
	VACE, KRISTY
27289	OCCUPANT UNKNOWNN
27293	OCCUPANT UNKNOWNN
27305	OCCUPANT UNKNOWNN
27315	MCKEE, STEPHEN G
27331	MUPO, PAUL J
27381	SCHULER, MARVIN
27383	OCCUPANT UNKNOWNN
27385	OCCUPANT UNKNOWNN
27389	PRESTON, CE E
27395	OCCUPANT UNKNOWNN
27476	OCCUPANT UNKNOWNN
27520	BARKELY, CINDY
27521	CARLSON, BERGER
27530	ANGELLEY, WENDY
27591	HEIL, RICHARD
27603	CHACON, JUAN
27624	MCNEIL, DAVID
27634	ROMANDETTA, D
27640	OCCUPANT UNKNOWNN
27764	DOUGHTY, WILLIAM C
27784	MECLEARY, LYNN
27826	NUTT, KENNETH D



-

QUINCY ST 1995

11121 BUSCHMAN, F 11151 BAILEY, WILLIAM M JR 11233 CARPENTER, JEFF 11325 RUIZ, RICHARD 11345 OCCUPANT UNKNOWNN 11365 OCCUPANT UNKNOWNN GREENBERG, HAROLD A 11385 11405 VALDIVIA, DOLORES R 11425 ROBINSON, HARDY 11445 OCCUPANT UNKNOWNN 11465 MAGNONE, KELLY 11485 RIVERO, ARNOLDO

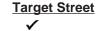


-

Source EDR Digital Archive

COTTONWOOD AVE 1992

26285 SUNNYMEAD POULTRY 26321 WHITAKER, M 26345 RODRIGUEZ, RALPH 26401 BOOTH, LONNIE J 26481 KIRK, M B 26700 MORENO VLY ELEM 27034 MACIBOBA, BILL 27040 SCARFONE, L 27041 WAITE, N R 27241 EDMISTON, A HOFMAN, E T 27331 DOUGHTON, C D 27389 PRESTON, C E 27476 CRAWFORD, BEN 27521 CARLSON, BERGER 27591 HEIL, RICHARD 27624 MCNEIL, DAVID 27634 ROMANDETTA, D 27764 DOUGHTY, WILLIAM C 28520 PLANT CLUB



-

Source EDR Digital Archive

QUINCY ST 1992

- 11151 BAILEY WM M JR COL BAILEY, WILLIAM M JR HUNTER, HARDOLD A
- 11385 GREENBERG, HAROLD A11485 RIVERO, ARNOLDO

Target Street Cross Street ✓

-

Source

Haines Criss-Cross Directory

	2 805 32 865	THE REAL
	NYMEAD	92388
23300	AIR FORCE JR ROTC	653-7585 2
	MORENO VLY HIGH SC	653-5464 1
	MORENO VLY SC ADULT	653-2714 2
	MORENO VLY SC PASS MORENO VLY SC POOL	656-4786 4 653-3311+5
	MORENO VLY SC WORK	653-7787
23481	XXXX	00
24250	XXXX	00
24280	DECORTE BEATRICE DECORTE JAS	653-9742 653-9742 3
24306	MUMAW SAM	656-2713 +5
24318	XXXX	00
24340	SWAIN GENE	924-1303 +5
24352	VENTURI RUTH	653-5408 7
24364	RINGROSE LLOYD BUSH TOM W	653-5498 653-4029 +5
24381	LINDSEY JAS R	653-3415 1
24395	XXXX	00
24435	XXXX	00
24451	BOUCHER RICHARD C	653-5472 9
24461 24685	DIDIO VINCENT J	653-5143 6 00
24830	XXXX TUCKER MICHAEL	653-4177 0
24850	REMY ALLAN M	653-3967
24854	XXXX	00
24858	MERDITH LINDA	653-6491 4
24862 24865	CARTWRIGHT JAS	924-4633 +5 00
24904	XXXX	00
24916	MCDONALD MICHAEL	924-5643 +5
24926	XXXX	00
24930	XXXX	00
24960	XXXX XXXX	00
25131 25165	MCCALLUM M	00 653-1247 4
25748	DAVIS FRANKIE G	653-8775 7
25750	XXXX	00
25752	HUTCHINSON KARL	653-3594 9
25754	XXXX	00
25756 25758	HUSETH NELIUS	653-6181 00
25941	SMITH DOYLE	653-8701 1
25947	WASS ROBT	653-2014
25961	XXXX	00
25981	XXXX	00
25991 26285	XXXX SUNNYMEAD POULTRY	00 924-1106+5
26321	WHITAKER MITCHELL	924-2745 +5
26341	BRADY NEIL	653-8677 9
26345	GRIEWE KENNETH	653-0383 9
26401	BRODY S W	653-0463 9
26421 26481	XXXX WARD JACK	00 653-3720 6
26700	MORENO ELEMENTRY SC	
	MORENO VLY SC GIFTD	924-2241+5
27027	FRANCIS GLENN	656-6001 4
27034	MACIBOBA BILL	656-7514 +5
27040	SCARFONE LAWRENCE WAITE N R	653-7036 0 653-1058
27130	XXXX	00
27132	XXXX	00
27212	BELL R C MRS	653-3067
27241	EDMISTON A	653-7634 3
27289	HOFMAN E T SMITH PHYLLIS	653-3068 924-2559 +5
27291	XXXX	00
27293	TYNDALL DAVID L	656-1833 3
27315	XXXX	00
27331	DOUGHTON C D	653-3802 9
27381	XXXX	00
27383 27385	XXXX XXXX	00
27389	PRESTON CLARENCE E	653-1906
27395	XXXX	00
27476	CRAWFORD BEN	653-3065
27520	ERICKSON LLOYD	924-2652 +5
27521	CARLSON BERGER	653-3942 3
27591 27603	BRADLEY S E XXXX	653-2931 00
27624	MCNEIL DAVID	653-0758 +5
27634	CARLSON DAVID	653-1738 1
27640	NUKAYA JACK	653-1802 0
27764	DOUGHTY WILLIAM C	653-6213 9
27784 27913	WAGGONER CLARENCE CARRILLO FRANCISCO	653-5275 1 924-2707 +5
27913	RAMIREZ JUAN	653-4061 1
	PRIVOT RENEE	924-4132 +5
29260		

		Target Street ✓	Cross Street		Source Haines Criss-Cross Directory		
_		(QUINCY ST	1985			
			2388 AD				
23 4 2	11121 11151 12265 *		WM M JR R JOHN	COL	656-6880 653-9257 653-2980 0 NEW	4	

-

Haines Criss-Cross Directory

		TONWOOD AV 9 NYMEAD	2388
	23300*	SC MORENO VLY ADULT SC MORENO VLY WORK	653-7787+0
1	23481 24250		00 653-1784 7
1		SNYDER LEON	
L	24280 24318	XXXX DECORTE BEATRICE	00
1	04000	DECORTE JAS TALLANT K	653-3289 7
l		BARBER JERRY	
	24340	VENTURI DUTH	000-0202 +0
	24352	VENTURI RUTH RINGROSE LLOYD	653-5400 /
1	24304	XXXX	003-0490
1		XXXX	
ł			653-9454 +0
		XXXX	00
L		BOUCHER RICHARD C	
1	24461		653-5143 6
l	24685	XXXX	00
	24830	TUCKER DOYL	653-4177+0
I		TUCKER HENRY A	653-8663 8
	24850	REMY ALLAN M	653-3967
	24854	XXXX	00
	24858	EDWARDS BILLY	653-6491 7
ŀ	24862	GARRETT ROBT	653-0866 +0
I	24894	PARKER JAS N 2D	653-3279 +0
I	24904	YOUNG TOM	653-6524 9
L	24916	XXXX	00
L	24926	COONS MELVIN	653-2054 9
1		COONS POLLIE	653-2054 9
L	24930	ALMQUIST ELIZABETH	653-4090+0
L	24936	FRANKLIN WM L	653-3884 8
L	24960	WARN MICHAEL E	653-7404 +0
L	25131	TATE HAZEL	653-6260 6
L	25165	EDMISTON M	653-1247 8
L	25183	XXXX	00
l	25241*	CO RVRSD RD SNNYMD	
ŀ		FAWCETT MEL	
	25632	XXXX	00
ł	25642	XXXX	00
1	25644	XXXX	00
L	25648	PYLE RHONDA L	653-3524 7
	25650		00 653-4102+0
	25658	HEIM FRANK BENOIT ALLEN	053-4102 +0
L	25710		653-6527 9
E	20110	BUNKER JOSEPH L	
l	25746	ORTEGA PETER	653-3991 5
L	25748		653-8775 7
L	25750	THEFT PROPERTY AND AND AND	653-2387 5
l	25752	HUTCHINSON KARL	653-3594 9
1	25754	COOK J	653-9709 9
	25756	HUSETH NELIUS	653-6181
	25901	DAVIS DAVID W	653-7286 8
	25941	SHERMAN ROBT	653-4949+0
	25947	WASS ROBT	653-2014
	25961	· XXXX	00
	25981	HUSSEY M H	653-2012
	25991	XXXX	00
	26285	MERCHANT DOUGLAS	653-2848 7
	26321	TANNER ROBERT CAPT	653-4361 9
	26341	BRADY NEIL J	653-8677 9
	26345	GRIEWE KENNETH	653-0383 9
	26401	BRODY S W	653-0463 9
	26421	ALLEN JOSEPH	653-5815 9
	26481	WARD JACK	653-3720 6
	26700*	MORENO ELEMENTRY SC	653-6464
	*	MORENO ELEMENTRY SC	653-2614
	27027	XXXX	00
	27040	SCARFONE LAWRENCE	653-7036 +0
	27041	WAITE N R	653-1058
	27130	GUNNELS GARY L TSGT	653-0394 +0
	27132	BOLWAIRE DON	653-9208 +0
	27212	BELL A C MAS	653-3067
	27241	HOFMAN E T	653-3068
	27289	XXXX	00
	27291	ARAIS ANTONIO	653-7041 9
	27293	HIGGINS CHAS E	653-9431 8

Target StreetCross Street \checkmark

-

Source Haines Criss-Cross Directory

1000
8 CONT - 3802 9 - 3702 9 - 8293 + 0 - 5463 + 0 - 1906 4 - 3065 - 3492 + 0 - 2933 5 - 2931 - 6636 4 - 2385 + 0 - 1802 + 0 - 1802 + 0 - 6213 9 - 7937 9 NEW
33333

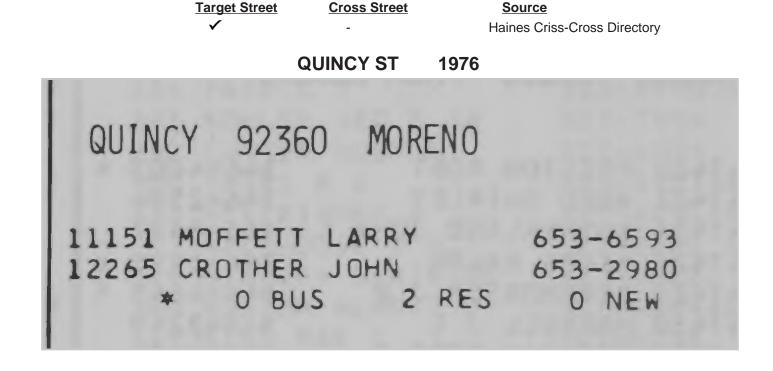
	Target Street	Cross Street	<u> </u>	Source	
	\checkmark	-	Ha	ines Criss-Cross Directory	
	(QUINCY ST	1980		
OLIN	CY 9	2360	MO	RENO	
GOIN		2000			
11051	DAWKIN	IS SHIRLI	EY	653-6747 +	-0
11151	BAILEY	WM M JF	RCOL	653-9257 +	-0
12265	CROTH	ER JOHN		653-2980	
*	0 BUS	3	RES	2 NEW	



-

Source Haines Criss-Cross Directory

	and a second second second
COTTONWOOD AV 92388	SUNNYMEAD
23300*MORENO VLY HIGH	SCH653-8464+6
*MORENO VLY SC AD	
24352 FITCH EARL RAY	653-8192+6
24364 RINGROSE LLOYD	653-5498
24381 GODINA CONNIE	653-7051+6
24421*BARSTOW MAINTENA	
24461 DIDIO VINCENT J	653-5143+6
24685 XXXX	00
24830 CREASEY Y D	653-4177 4
TUCKER HENRY A	653-2213
24850 REMY ALLAN M	653-3967
24854 XXXX	00
24858 EDWARDS BILLY	653-5231+6
24862 JOHNSON JOHN M	653-5151+6
	653-7065 4
24894 GOODWIN SADIE	
24904 RICH DAVID	653-6169+6
24916 LOVETT RICHARD L	
24926 SCHUETTNER JAS M	
24930 WOOD JEANNETTE L	
24936 MANUEL REGINALD	
24960 KNUPFER GRANT E	
25131 TATE HAZEL	653-6260+6
25165 EDMISTON ORVAL	
*VALLEY SEWER SER	V 653-3348+6
25183 XXXX	00
25241 FAWCETT MEL	653-1779 5
*RIVERSD CO ROAD	DPT653-3426 4
25632 XXXX	00
25642 XXXX	00
25644 XXXX	00
25650 RAY DENNIS ALLEN	653-7797+6
25658 MYNATT BETTY	653-6382+6
25666 BENOIT ALLEN	653-1331
25746 ORTEGA PETER	653-3991 5
25748 HANES BEN	653-2029
25750 THERRIEN JOS U	653-2387 5
25752 DAWSON LARRY	
25754 WALKER JIMMIE E	653-5958
25756 HUSETH NELIUS	653-6181
25901 BACHAR C J	653-3505+6
25941 COTTICK RONALD	653-5718+6
25947 WASS ROBT	653-2014
25961 XXXX	00
	653-2012
Enclosed and the second s	00
26481 WARD JACK	653-3720+6
26700*MORENO SCHOOL	653-2614
*MORENO SCHOOL KT	
27027 JENKINS CHAS N	
	653-1058
27130 STAGER JAS E	
27132 VAUGHN LAWRENCE	
27212 BELL R C MRS	653-3067
27241 HOFMAN E T	
27289 KIRTLEY BILL	653-4068+6
27293 XXXX	00
27315 TRIMBLE PAUL	
27381 HINDMAN ALBERT H	
27385 PERRY RICHARD P	
27389 PRESTON CLARENCE	
27476 CRAWFORD BEN	653-3065
27521 BURNS N	653-2933 5
27591 BRADLEY S E	653-2931
27603 CHACON JUAN 27764 HOFFMAN CURTIS A	653-6636 4
27913 XXXX	00
* 7 BUS 59 RES	S 25 NEW
	the second s



Raw Land Parcel

Cottonwood Ave & Quincy St Moreno Valley, CA 92555

Inquiry Number: 6472033.2s May 4, 2021

EDR Vapor Encroachment Screen

Prepared using EDR's Vapor Encroachment Worksheet



6 Armstrong Road, 4th floor Shelton, CT 06484 Toll Free: 800.352.0050 www.edrnet.com

TABLE OF CONTENTS

SECTION

PAGE

Executive Summary	ES1
Primary Map	2
Secondary Map	3
Map Findings	4
Record Sources and Currency	GR-1

Thank you for your business. Please contact EDR at 1-800-352-0050 with any questions or comments.

	Disclaimer - Copyright and Trademark Notice
	The EDR Vapor Encroachment Worksheet enables EDR's customers to make certain online modifications that effects maps, text and calculations contained in this Report. As a result, maps, text and calculations contained in this Report may have been so modified. EDR has not taken any action to verify any such modifications, and this report and the findings set forth herein must be read in light of this fact. Environmental Data Resources shall not be responsible for any customer's decision to include or not include in any final report any records determined to be within the relevant minimum search distances.
I	

This report contains information obtained from a variety of public and other sources reasonably available to Environmental Data Resources, Inc. It cannot be concluded from this Report that coverage information for the target and surrounding properties does not exist from other sources. NO WARRANTY EXPRESSED OR IMPLIED, IS MADE WHATSOEVER IN CONNECTION WITH THIS REPORT. ENVIRONMENTAL DATA RESOURCES, INC. SPECIFICALLY DISCLAIMS THE MAKING OF ANYSUCH WARRANTIES, INCLUDING WITHOUT LIMITATION, MERCHANTABILITY OR FITNESS FOR A PARTICULAR USE OR PURPOSE. ALL RISK IS ASSUMED BY THE USER. IN NO EVENT SHALL ENVIRONMENTAL DATA RESOURCES, INC. BE LIABLE TO ANYONE, WHETHER ARISING OUT OF ERRORS OR OMISSIONS, NEGLIGENCE, ACCIDENT OR ANY OTHER CAUSE, FOR ANY LOSS OR DAMAGE, INCLUDING, WITHOUT LIMITATION, SPECIAL, INCIDENTAL, CONSEQUENTIAL, OR EXEMPLARY DAMAGES.ANY LIABILITY ON THE PART OF ENVIRONMENTAL DATA RESOURCES, INC. IS STRICTLY LIMITED TO A REFUND OF THE AMOUNT PAID FOR THIS REPORT. Purchaser accepts this report "AS IS". Any analyses, estimates, ratings, or risk codes provided in this report are provided for illustrative purposes only, and are not intended to provide, nor should they be interpreted as providing any facts regarding, or prediction or forecast of, any environmental risk for any property. Only a Phase I Environmental Site Assessment performed by an environmental professional can produce information regarding the environmental risk for any property. Additionally, the information provided in this Report is not to be construed as legal advice.

Copyright 2021 by Environmental Data Resources, Inc. All rights reserved. Reproduction in any media or format, in whole or in part, of any report or map of Environmental Data Resources, Inc., or its affiliates, is prohibited without prior written permission.

EDR and its logos (including Sanborn and Sanborn Map) are trademarks of Environmental Data Resources, Inc. or its affiliates. All other trademarks used herein are the property of their respective owners.

A search of available environmental records was conducted by EDR. The report was designed to assist parties seeking to meet the search requirements of the ASTM Standard Practice for Assessment of Vapor Encroachment into Structures on Property Involved in Real Estate Transactions (E 2600).

STANDARD ENVIRONMENTAL RECORDS	Default Area of Concern (Miles)*	property	1/10	> 1/10
Federal NPL site list	1.0	0	0	0
Federal Delisted NPL site list	1.0	0	0	0
Federal CERCLIS list	0.5	0	0	0
Federal CERCLIS NFRAP site list	0.5	0	0	0
Federal RCRA CORRACTS facilities list	1.0	0	0	0
Federal RCRA non-CORRACTS TSD facilities list	0.5	0	0	0
Federal RCRA generators list	0.25	0	0	0
Federal institutional controls / engineering controls registries	0.5	0	0	0
Federal ERNS list	property	0	-	-
State- and tribal - equivalent NPL	1.0	0	0	0
State- and tribal - equivalent CERCLIS	1.0	0	0	0
State and tribal landfill and/or solid waste disposal site lists	0.5	0	0	0
State and tribal leaking storage tank lists	0.5	0	0	0
State and tribal registered storage tank lists	0.25	0	0	0
State and tribal institutional control / engineering control registries	not searched	-	-	-
State and tribal voluntary cleanup sites	0.5	0	0	0
State and tribal Brownfields sites	0.5	0	0	0

ADDITIONAL ENVIRONMENTAL RECORDS

Local Brownfield lists	0.5	0	0	0
Local Lists of Landfill / Solid Waste Disposal Sites	0.5	0	0	0
Local Lists of Hazardous waste / Contaminated Sites	1.0	0	0	0
Local Lists of Registered Storage Tanks	0.25	0	0	0
Local Land Records	0.5	0	0	0
Records of Emergency Release Reports	0.5	0	0	0
Other Ascertainable Records	1.0	0	0	0

EDR HIGH RISK HISTORICAL RECORDS

EDR Exclusive Records	1.0	0	0	0	
Exclusive Recovered Govt. Archives	not searched	-	-	-	

EDR RECOVERED GOVERNMENT ARCHIVES

EDR Exclusive Records	1.0	0	0	0	
Exclusive Recovered Govt. Archives	not searched	-	-	-	

*The Default Area of Concern may be adjusted by the environmental professional using experience and professional judgement. Each category may include several databases, and each database may have a different distance. A list of individual databases is provided at the back of this report.

TARGET PROPERTY INFORMATION

ADDRESS

RAW LAND PARCEL COTTONWOOD AVE & QUINCY ST MORENO VALLEY, CA 92555

COORDINATES

Latitude (North):	33.922803 - 33° 55′ 22.087097″
Longitude (West):	117.164269 - 117° 9′ 51.366577″
Elevation:	1652 ft. above sea level

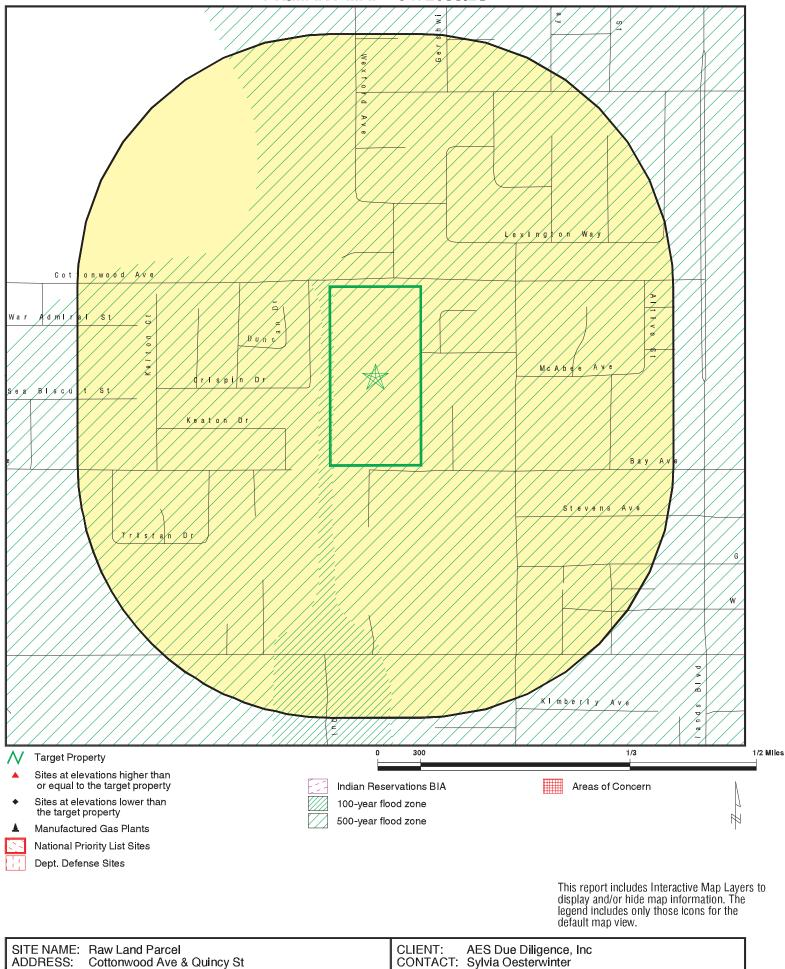
SEARCH RESULTS

Unmappable (orphan) sites are not considered in the foregoing analysis.

STANDARD ENVIRONMENTAL RECORDS

Name	Address	Dist/Dir	Map ID	Page
Not Reported				
ADDITIONAL ENVIRONMENTAL RECORDS				
Name	Address	Dist/Dir	Map ID	Page
Not Reported				
EDR HIGH RISK HISTORICAL RECORDS				
Name	Address	Dist/Dir	Map ID	Page
Not Reported				
EDR RECOVERED GOVERNMENT ARCHIVES				
Name	Address	Dist/Dir	Map ID	Page
Not Reported				

PRIMARY MAP - 6472033.2S



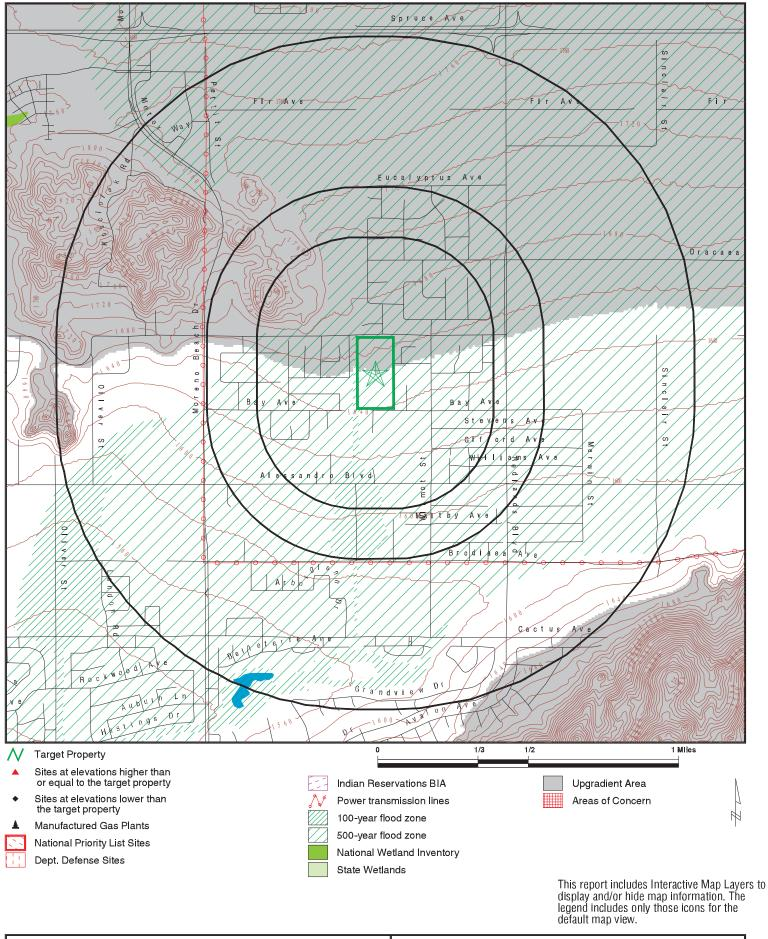
INQUIRY #:	6472033.2s April 29, 2021		
Copyrig	1ht © 2021 EDR, Inc. © 20	15 TomTom Rel. 2015	i.

Moreno Valley CA 92555

33.922803 / 117.164269

LAT/LONG:

SECONDARY MAP - 6472033.2S



SITE NAME:	Raw Land Parcel	CLIENT:	AES Due Diligence, Inc
ADDRESS:			Sylvia Oesterwinter
			6472033.2s
LAT/LONG:	33.922803 / 117.164269	DATE:	April 29, 2021 3:19 pm
		<u> </u>	

LEGEND

FACILITY NAME FACILITY ADDRESS, CITY, ST, ZIP EDR SITE ID NUMBER						
♦ MAP ID#	Direction Distance Range Relative Elevation	(Distance feet / miles) Feet Above Sea Level	ASTM 2600 Record Sources found in this report. Each database searched has been assigned to one or more categories. For detailed information about categorization, see the section of the report Records Searched and Currency.			
Worksheet: Comments:						

Comments may be added on the online Vapor Encroachment Worksheet.

DATABASE ACRONYM: Applicable categories (A hoverbox with database description).

St	Acronym	Full Name	Government Agency	Gov Date	Arvl. Date	Active Date
EN\	/IRONMENTAL RECORDS					
Federal NPL site list						
US		National Priority List	EPA	12/30/2020	01/14/2021	02/09/2021
US	•	Proposed National Priority List Sites	EPA	12/30/2020	01/14/2021	02/09/2021
US	NPL LIENS	Federal Superfund Liens	EPA	10/15/1991	02/02/1994	03/30/1994
	leral CERCLIS list					
US	SEMS	Superfund Enterprise Management System	EPA	12/30/2020	01/14/2021	02/18/2021
Fea	leral RCRA CORRACTS facilities lis	st				
US	CORRACTS	Corrective Action Report	EPA	12/14/2020	12/17/2020	12/22/2020
Fea	leral RCRA TSD facilities list					
US	RCRA-TSDF	RCRA - Treatment, Storage and Disposal	Environmental Protection Agency	12/14/2020	12/17/2020	12/22/2020
Fea	leral RCRA generators list					
	RCRA-LQĞ	RCRA - Large Quantity Generators	Environmental Protection Agency	12/14/2020	12/17/2020	12/22/2020
US	RCRA-SQG	RCRA - Small Quantity Generators	Environmental Protection Agency	12/14/2020	12/17/2020	12/22/2020
US	RCRA-VSQG	RCRA - Very Small Quantity Generators (Formerly Conditionall	Environmental Protection Agency	12/14/2020	12/17/2020	12/22/2020
			<u> </u>			
	leral institutional controls / enginee		Demonstrated the News	00/00/0004	00/44/0004	00/00/0004
		Land Use Control Information System	Department of the Navy	02/09/2021	02/11/2021	03/22/2021
	US ENG CONTROLS	Engineering Controls Sites List	Environmental Protection Agency	10/28/2020	11/05/2020	11/18/2020
US	US INST CONTROLS	Institutional Controls Sites List	Environmental Protection Agency	10/28/2020	11/05/2020	11/18/2020
Fea	leral ERNS list					
US	ERNS	Emergency Response Notification System	National Response Center, United States Coast	12/14/2020	12/15/2020	12/22/2020
Sta	te and tribal - equivalent NPL					
	RESPONSE	State Response Sites	Department of Toxic Substances Control	01/25/2021	01/26/2021	04/13/2021
Sta	te and tribal - equivalent CERCLIS					
	ENVIROSTOR	EnviroStor Database	Department of Toxic Substances Control	01/25/2021	01/26/2021	04/13/2021
Cto	to and tribal landfill (calid waata di	innered (
	te and tribal landfill / solid waste di	•	Department of Decourses Decusives and Decours	44/00/0000	44/40/2020	04/44/0004
CA	SWF/LF (SWIS)	Solid Waste Information System	Department of Resources Recycling and Recover	11/09/2020	11/10/2020	01/14/2021
	te and tribal leaking storage tank li					
CA	LUST	Leaking Underground Fuel Tank Report (GEOTRACKER)	State Water Resources Control Board	03/08/2021	03/09/2021	03/30/2021
CA	LUST REG 4	Underground Storage Tank Leak List	California Regional Water Quality Control Boa	09/07/2004	09/07/2004	10/12/2004
CA	LUST REG 3	Leaking Underground Storage Tank Database	California Regional Water Quality Control Boa	05/19/2003	05/19/2003	06/02/2003
CA	LUST REG 2	Fuel Leak List	California Regional Water Quality Control Boa	09/30/2004	10/20/2004	11/19/2004
CA	LUST REG 1	Active Toxic Site Investigation	California Regional Water Quality Control Boa	02/01/2001	02/28/2001	03/29/2001
CA		Leaking Underground Storage Tank Case Listing	California Regional Water Quality Control Boa	06/07/2005	06/07/2005	06/29/2005
CA	LUST REG 6L	Leaking Underground Storage Tank Case Listing	California Regional Water Quality Control Boa	09/09/2003	09/10/2003	10/07/2003

St	Acronym	Full Name	Government Agency	Gov Date	Arvl. Date	Active Date
	LUST REG 7	Leaking Underground Storage Tank Case Listing	California Regional Water Quality Control Boa	02/26/2004	02/26/2004	03/24/2004
	LUST REG 8	Leaking Underground Storage Tanks	California Regional Water Quality Control Boa	02/14/2005	02/15/2005	03/28/2005
	LUST REG 9	Leaking Underground Storage Tank Report	California Regional Water Quality Control Boa	03/01/2001	04/23/2001	05/21/2001
	LUST REG 5	Leaking Underground Storage Tank Database	California Regional Water Quality Control Boa	07/01/2008	07/22/2008	07/31/2008
US	INDIAN LUST R10	Leaking Underground Storage Tanks on Indian Land	EPA Region 10	11/12/2020	12/16/2020	03/12/2021
US	INDIAN LUST R5	Leaking Underground Storage Tanks on Indian Land	EPA, Region 5	10/07/2020	12/16/2020	03/12/2021
US	INDIAN LUST R9	Leaking Underground Storage Tanks on Indian Land	Environmental Protection Agency	10/01/2020	12/16/2020	03/12/2021
US	INDIAN LUST R8	Leaking Underground Storage Tanks on Indian Land	EPA Region 8	10/09/2020	12/16/2020	03/12/2021
US	INDIAN LUST R7	Leaking Underground Storage Tanks on Indian Land	EPA Region 7	09/30/2020	12/22/2020	03/12/2021
US	INDIAN LUST R4	Leaking Underground Storage Tanks on Indian Land	EPA Region 4	10/02/2020	12/18/2020	03/12/2021
US	INDIAN LUST R1	Leaking Underground Storage Tanks on Indian Land	EPA Region 1	10/01/2020	12/16/2020	03/12/2021
US	INDIAN LUST R6	Leaking Underground Storage Tanks on Indian Land	EPA Region 6	04/08/2020	05/20/2020	08/12/2020
CA	CPS-SLIC	Statewide SLIC Cases (GEOTRACKER)	State Water Resources Control Board	03/08/2021	03/09/2021	03/30/2021
CA	SLIC REG 1	Active Toxic Site Investigations	California Regional Water Quality Control Boa	04/03/2003	04/07/2003	04/25/2003
CA		Spills, Leaks, Investigation & Cleanup Cost Recovery Listing	Regional Water Quality Control Board San Fran	09/30/2004	10/20/2004	11/19/2004
CA	SLIC REG 3	Spills, Leaks, Investigation & Cleanup Cost Recovery Listing	California Regional Water Quality Control Boa	05/18/2006	05/18/2006	06/15/2006
CA	SLIC REG 4	Spills, Leaks, Investigation & Cleanup Cost Recovery Listing	Region Water Quality Control Board Los Angele	11/17/2004	11/18/2004	01/04/2005
CA		Spills, Leaks, Investigation & Cleanup Cost Recovery Listing	Regional Water Quality Control Board Central	04/01/2005	04/05/2005	04/21/2005
CA	SLIC REG 6V	Spills, Leaks, Investigation & Cleanup Cost Recovery Listing	Regional Water Quality Control Board, Victorv	05/24/2005	05/25/2005	06/16/2005
CA	SLIC REG 6L	SLIC Sites	California Regional Water Quality Control Boa	09/07/2004	09/07/2004	10/12/2004
CA	SLIC REG 7	SLIC List	California Regional Quality Control Board, Co	11/24/2004	11/29/2004	01/04/2005
CA	SLIC REG 8	Spills, Leaks, Investigation & Cleanup Cost Recovery Listing	California Region Water Quality Control Board	04/03/2008	04/03/2008	04/14/2008
CA	SLIC REG 9	Spills, Leaks, Investigation & Cleanup Cost Recovery Listing	California Regional Water Quality Control Boa	09/10/2007	09/11/2007	09/28/2007
	te and tribal registered storage tan					
	UST	Active UST Facilities	SWRCB	03/08/2021	03/09/2021	03/31/2021
	UST CLOSURE	Proposed Closure of Underground Storage Tank (UST) Cases	State Water Resources Control Board	03/05/2021	03/09/2021	04/01/2021
	MILITARY UST SITES	Military UST Sites (GEOTRACKER)	State Water Resources Control Board	03/08/2021	03/09/2021	03/30/2021
	AST	Aboveground Petroleum Storage Tank Facilities	California Environmental Protection Agency	07/06/2016	07/12/2016	09/19/2016
US	INDIAN UST R1	Underground Storage Tanks on Indian Land	EPA, Region 1	10/01/2020	12/16/2020	03/12/2021
US	INDIAN UST R4	Underground Storage Tanks on Indian Land	EPA Region 4	10/02/2020	12/18/2020	03/12/2021
US	INDIAN UST R10	Underground Storage Tanks on Indian Land	EPA Region 10	11/12/2020	12/16/2020	03/12/2021
US	INDIAN UST R6	Underground Storage Tanks on Indian Land	EPA Region 6	04/08/2020	05/20/2020	08/12/2020
US	INDIAN UST R8	Underground Storage Tanks on Indian Land	EPA Region 8	10/09/2020	12/16/2020	03/12/2021
US	INDIAN UST R9	Underground Storage Tanks on Indian Land	EPA Region 9	10/01/2020	12/16/2020	03/12/2021
US	INDIAN UST R7	Underground Storage Tanks on Indian Land	EPA Region 7	09/30/2020	12/22/2020	03/12/2021
US	INDIAN UST R5	Underground Storage Tanks on Indian Land	EPA Region 5	10/07/2020	12/16/2020	03/12/2021
US	FEMA UST	Underground Storage Tank Listing	FEMA	01/29/2021	02/17/2021	03/22/2021
Stat	e and tribal voluntary cleanup site	s				
	INDIAN VCP R1	Voluntary Cleanup Priority Listing	EPA, Region 1	07/27/2015	09/29/2015	02/18/2016
US	INDIAN VCP R7	Voluntary Cleanup Priority Lisitng	EPA, Region 7	03/20/2008	04/22/2008	05/19/2008
	VCP	Voluntary Cleanup Program Properties	Department of Toxic Substances Control	01/25/2021	01/26/2021	04/13/2021
			• • • • • • • • • • • • • • •			

St	Acronym	Full Name	Government Agency	Gov Date	Arvl. Date	Active Date	
State and tribal Brownfields sites							
	BROWNFIELDS	Considered Brownfieds Sites Listing	State Water Resources Control Board	12/17/2020	12/17/2020	03/09/2021	
-		3					
Oth	er Records						
US	CONSENT	Superfund (CERCLA) Consent Decrees	Department of Justice, Consent Decree Library	12/31/2020	01/13/2021	03/22/2021	
US	ROD	Records Of Decision	EPA	12/30/2020	01/14/2021	02/18/2021	
US	LIENS 2	CERCLA Lien Information	Environmental Protection Agency	12/30/2020	01/14/2021	02/18/2021	
CA	HIST CAL-SITES	Calsites Database	Department of Toxic Substance Control	08/08/2005	08/03/2006	08/24/2006	
US	DEBRIS REGION 9	Torres Martinez Reservation Illegal Dump Site Locations	EPA, Region 9	01/12/2009		09/21/2009	
CA	SWRCY	Recycler Database	Department of Conservation	03/09/2021	03/09/2021	03/31/2021	
CA	CA FID UST	Facility Inventory Database	California Environmental Protection Agency	10/31/1994	09/05/1995	09/29/1995	
CA	HIST UST	Hazardous Substance Storage Container Database	State Water Resources Control Board	10/15/1990	01/25/1991	02/12/1991	
CA	SAN FRANCISCO AST	Aboveground Storage Tank Site Listing	San Francisco County Department of Public Hea	11/05/2020	11/06/2020	01/26/2021	
CA	SWEEPS UST	SWEEPS UST Listing	State Water Resources Control Board	06/01/1994	07/07/2005	08/11/2005	
US	LEAD SMELTER 1	Lead Smelter Sites	Environmental Protection Agency	12/30/2020	01/14/2021	02/09/2021	
US	2020 COR ACTION	2020 Corrective Action Program List	Environmental Protection Agency	09/30/2017	05/08/2018	07/20/2018	
US	LEAD SMELTER 2	Lead Smelter Sites	American Journal of Public Health	04/05/2001	10/27/2010	12/02/2010	
US	COAL ASH DOE	Steam-Electric Plant Operation Data	Department of Energy	12/31/2019	12/01/2020	02/09/2021	
US	PCB TRANSFORMER	PCB Transformer Registration Database	Environmental Protection Agency	09/13/2019	11/06/2019	02/10/2020	
US	COAL ASH EPA	Coal Combustion Residues Surface Impoundments List	Environmental Protection Agency	01/12/2017	03/05/2019	11/11/2019	
US	SCRD DRYCLEANERS	State Coalition for Remediation of Drycleaners Listing	Environmental Protection Agency	01/01/2017	02/03/2017	04/07/2017	
US	US AIRS (AFS)	Aerometric Information Retrieval System Facility Subsystem (EPA	10/12/2016	10/26/2016	02/03/2017	
US	US AIRS MINOR	Air Facility System Data	EPA	10/12/2016	10/26/2016	02/03/2017	
US	US FIN ASSUR	Financial Assurance Information	Environmental Protection Agency	12/14/2020	12/17/2020	03/12/2021	
US	EPA WATCH LIST	EPA WATCH LIST	Environmental Protection Agency	08/30/2013	03/21/2014	06/17/2014	
US	FUSRAP	Formerly Utilized Sites Remedial Action Program	Department of Energy	08/08/2017	09/11/2018	09/14/2018	
US	US HIST CDL	National Clandestine Laboratory Register	Drug Enforcement Administration	12/07/2020	12/09/2020	03/02/2021	
US	Delisted NPL	National Priority List Deletions	EPA	12/30/2020	01/14/2021	02/09/2021	
US	SEMS-ARCHIVE	Superfund Enterprise Management System Archive	EPA	12/30/2020	01/14/2021	02/18/2021	
US	RCRA NonGen / NLR	RCRA - Non Generators / No Longer Regulated	Environmental Protection Agency	12/14/2020	12/17/2020	12/22/2020	
US	HMIRS	Hazardous Materials Information Reporting System	U.S. Department of Transportation	12/16/2020	12/17/2020	03/12/2021	
US	DOT OPS	Incident and Accident Data	Department of Transporation, Office of Pipeli	01/02/2020	01/28/2020	04/17/2020	
US	US CDL	Clandestine Drug Labs	Drug Enforcement Administration	12/07/2020	12/09/2020	03/02/2021	
US	US BROWNFIELDS	A Listing of Brownfields Sites	Environmental Protection Agency		12/11/2020		
		Department of Defense Sites	USGS		11/10/2006		
	FEDLAND	Federal and Indian Lands	U.S. Geological Survey	04/02/2018			
	FUDS	Formerly Used Defense Sites	U.S. Army Corps of Engineers	02/11/2021	02/17/2021	04/05/2021	
US	UMTRA	Uranium Mill Tailings Sites	Department of Energy		11/15/2019	01/28/2020	
US	ODI	Open Dump Inventory	Environmental Protection Agency		08/09/2004		
US	MINES VIOLATIONS	MSHA Violation Assessment Data	DOL, Mine Safety & Health Admi		11/30/2020		
US	US MINES	Mines Master Index File	Department of Labor, Mine Safety and Health A		11/23/2020		
US		Ferrous and Nonferrous Metal Mines Database Listing	USGS	05/06/2020		08/13/2020	
US	US MINES 3	Active Mines & Mineral Plants Database Listing	USGS	04/14/2011			
US	PRP	Potentially Responsible Parties	EPA	12/30/2020		03/05/2021	
US	TRIS	Toxic Chemical Release Inventory System	EPA	12/31/2018	08/14/2020	11/04/2020	
US	TSCA	Toxic Substances Control Act	EPA	12/31/2016	06/17/2020	09/10/2020	

St	Acronym	Full Name	Government Agency	Gov Date	Arvl. Date	Active Date
	FTTS	FIFRA/ TSCA Tracking System - FIFRA (Federal Insecticide, Fu	EPA/Office of Prevention, Pesticides and Toxi	04/09/2009	04/16/2009	05/11/2009
US	FTTS INSP	FIFRA/ TSCA Tracking System - FIFRA (Federal Insecticide, Fu	EPA	04/09/2009	04/16/2009	05/11/2009
US	HIST FTTS	FIFRA/TSCA Tracking System Administrative Case Listing	Environmental Protection Agency	10/19/2006	03/01/2007	04/10/2007
US	HIST FTTS INSP	FIFRA/TSCA Tracking System Inspection & Enforcement Case Lis	Environmental Protection Agency	10/19/2006	03/01/2007	04/10/2007
US	SSTS	Section 7 Tracking Systems	EPA	01/20/2021	01/21/2021	03/22/2021
US	ICIS	Integrated Compliance Information System	Environmental Protection Agency	11/18/2016	11/23/2016	02/10/2017
	PADS	PCB Activity Database System	EPA	11/19/2020	01/08/2021	03/22/2021
US	MLTS	Material Licensing Tracking System	Nuclear Regulatory Commission	08/05/2020	08/10/2020	10/08/2020
US	RADINFO	Radiation Information Database	Environmental Protection Agency	07/01/2019	07/01/2019	09/23/2019
US	FINDS	Facility Index System/Facility Registry System	EPA	02/03/2021	03/03/2021	04/05/2021
US	RAATS	RCRA Administrative Action Tracking System	EPA	04/17/1995	07/03/1995	08/07/1995
US	RMP	Risk Management Plans	Environmental Protection Agency	11/02/2020	11/12/2020	01/25/2021
US	BRS	Biennial Reporting System	EPA/NTIS	12/31/2017	06/22/2020	11/20/2020
US	PWS	Public Water System Data	EPA	12/17/2013	01/09/2014	10/15/2014
US	INDIAN RESERV	Indian Reservations	USGS	12/31/2014	07/14/2015	01/10/2017
US	INDIAN ODI	Report on the Status of Open Dumps on Indian Lands	Environmental Protection Agency	12/31/1998	12/03/2007	01/24/2008
US	IHS OPEN DUMPS	Open Dumps on Indian Land	Department of Health & Human Serivces, Indian	04/01/2014	08/06/2014	01/29/2015
US	ABANDONED MINES	Abandoned Mines	Department of Interior	12/11/2020	12/11/2020	03/02/2021
CA	CA BOND EXP. PLAN	Bond Expenditure Plan	Department of Health Services	01/01/1989	07/27/1994	08/02/1994
CA	CDL	Clandestine Drug Labs	Department of Toxic Substances Control	12/31/2019	01/20/2021	04/08/2021
CA	CHMIRS	California Hazardous Material Incident Report System	Office of Emergency Services	12/31/2020	01/20/2021	04/08/2021
CA	CORTESE	"Cortese" Hazardous Waste & Substances Sites List	CAL EPA/Office of Emergency Information	12/17/2020	12/17/2020	03/09/2021
CA	CUPA LIVERMORE-PLEASANTON		Livermore-Pleasanton Fire Department	05/01/2019	05/14/2019	07/17/2019
CA	DEED	Deed Restriction Listing	DTSC and SWRCB	11/30/2020	12/01/2020	02/12/2021
CA	DRYCLEAN AVAQMD	Antelope Valley Air Quality Management District Drycleaner L	Antelope Valley Air Quality Management Distri	11/23/2020	11/24/2020	02/10/2021
CA	DRYCLEANERS	Cleaner Facilities	Department of Toxic Substance Control	11/23/2020	11/25/2020	02/10/2021
CA	DRYCLEAN SOUTH COAST	South Coast Air Quality Management District Drycleaner Listi	South Coast Air Quality Management District	11/17/2020	11/18/2020	02/04/2021
CA	EMI	Emissions Inventory Data	California Air Resources Board	12/31/2018	06/16/2020	08/28/2020
CA	ENF	Enforcement Action Listing	State Water Resoruces Control Board	12/31/2020	01/20/2021	04/09/2021
CA	Financial Assurance 1	Financial Assurance Information Listing	Department of Toxic Substances Control	01/25/2021	01/26/2021	04/13/2021
CA	Financial Assurance 2	Financial Assurance Information Listing	California Integrated Waste Management Board	11/12/2020	11/13/2020	01/29/2021
CA	HAULERS	Registered Waste Tire Haulers Listing	Integrated Waste Management Board	11/23/2020	11/23/2020	02/08/2021
CA	HAZNET	Facility and Manifest Data	California Environmental Protection Agency	12/31/2019	04/15/2020	07/02/2020
CA	HIST CORTESE	Hazardous Waste & Substance Site List	Department of Toxic Substances Control	04/01/2001	01/22/2009	04/08/2009
CA	HWP	EnviroStor Permitted Facilities Listing	Department of Toxic Substances Control	11/13/2020	11/13/2020	02/01/2021
CA	HWT	Registered Hazardous Waste Transporter Database	Department of Toxic Substances Control	01/05/2021	01/05/2021	03/18/2021
CA	ICE	ICE	Department of Toxic Subsances Control	11/13/2020	11/13/2020	02/01/2021
CA	LDS	Land Disposal Sites Listing (GEOTRACKER)	State Water Qualilty Control Board	03/08/2021	03/09/2021	03/31/2021
CA	LIENS	Environmental Liens Listing	Department of Toxic Substances Control	11/24/2020	11/30/2020	02/10/2021
CA	MCS	Military Cleanup Sites Listing (GEOTRACKER)	State Water Resources Control Board	03/08/2021	03/09/2021	03/31/2021
CA	MINES	Mines Site Location Listing	Department of Conservation	03/08/2021	03/09/2021	03/30/2021
CA	MWMP	Medical Waste Management Program Listing	Department of Public Health	10/30/2020	12/01/2020	02/12/2021
CA	NPDES	NPDES Permits Listing	State Water Resources Control Board	11/09/2020	11/10/2020	01/27/2021
CA	PEST LIC	Pesticide Regulation Licenses Listing	Department of Pesticide Regulation	11/30/2020	12/01/2020	02/12/2021
CA	PROC	Certified Processors Database	Department of Conservation	03/09/2021	03/09/2021	03/31/2021
CA	NOTIFY 65	Proposition 65 Records	State Water Resources Control Board	12/07/2020	12/09/2020	12/10/2020
CA	SCH	School Property Evaluation Program	Department of Toxic Substances Control	01/25/2021	01/26/2021	04/13/2021

CA CUPA GLENN

CA CUPA HUMBOLDT

CA CUPA IMPERIAL

CUPA Facility List

CUPA Facility List

CUPA Facility List

St	Acronym	Full Name	Government Agency	Gov Date	Arvl. Date	Active Date
CA		SPILLS90 data from FirstSearch	FirstSearch	06/06/2012	01/03/2013	02/22/2013
CA	TOXIC PITS	Toxic Pits Cleanup Act Sites	State Water Resources Control Board	07/01/1995	08/30/1995	09/26/1995
CA	UIC	UIC Listing	Deaprtment of Conservation	03/08/2021	03/09/2021	03/31/2021
CA	WASTEWATER PITS	Oil Wastewater Pits Listing	RWQCB, Central Valley Region	11/19/2019	01/07/2020	03/09/2020
CA	WDS	Waste Discharge System	State Water Resources Control Board	06/19/2007	06/20/2007	06/29/2007
CA	WIP	Well Investigation Program Case List	Los Angeles Water Quality Control Board	07/03/2009	07/21/2009	08/03/2009
CA	WMUDS/SWAT	Waste Management Unit Database	State Water Resources Control Board	04/01/2000	04/10/2000	05/10/2000
US	MINES MRDS	Mineral Resources Data System	USGS	04/06/2018	10/21/2019	10/24/2019
CA	HWTS	Hazardous Waste Tracking System	Department of Toxic Substances Control	04/08/2021	04/09/2021	04/20/2021
CA	OTHER OIL GAS	Other Oil & Gas Projects Sites (GEOTRACKER)	State Water Resources Control Board	03/08/2021	03/09/2021	03/30/2021
CA	NON-CASE INFO	Non-Case Information Sites (GEOTRACKER)	State Water Resources Control Board	03/08/2021	03/09/2021	03/30/2021
CA	PROD WATER PONDS	Produced Water Ponds Sites (GEOTRACKER)	State Water Resources Control Board	03/08/2021	03/09/2021	03/30/2021
CA	SAMPLING POINT	Sampling Point ? Public Sites (GEOTRACKER)	State Water Resources Control Board	03/08/2021	03/09/2021	03/30/2021
CA	PROJECT	Project Sites (GEOTRACKER)	State Water Resources Control Board	03/08/2021	03/09/2021	03/30/2021
CA	CERS	CalEPA Regulated Site Portal Data	California Environmental Protection Agency	01/20/2021	01/20/2021	04/08/2021
CA	UIC GEO	Underground Injection Control Sites (GEOTRACKER)	State Water Resource Control Board	03/08/2021	03/09/2021	03/30/2021
CA	WELL STIM PROJ	Well Stimulation Project (GEOTRACKER)	State Water Resources Control Board	03/08/2021	03/09/2021	03/30/2021
CA	CERS TANKS	California Environmental Reporting System (CERS) Tanks	California Environmental Protection Agency	01/20/2021	01/20/2021	04/08/2021
CA	WDR	Waste Discharge Requirements Listing	State Water Resources Control Board	03/09/2021	03/09/2021	03/31/2021
US	FUELS PROGRAM	EPA Fuels Program Registered Listing	EPA	02/17/2021	02/17/2021	03/22/2021
US	DOCKET HWC	Hazardous Waste Compliance Docket Listing	Environmental Protection Agency	11/03/2020	11/17/2020	02/09/2021
US	ECHO	Enforcement & Compliance History Information	Environmental Protection Agency	01/02/2021	01/08/2021	03/22/2021
CA	CIWQS	California Integrated Water Quality System	State Water Resources Control Board	11/30/2020	12/01/2020	02/12/2021
US	UXO	Unexploded Ordnance Sites	Department of Defense	12/31/2018	07/02/2020	09/17/2020
CA	MILITARY PRIV SITES	Military Privatized Sites (GEOTRACKER)	State Water Resources Control Board	03/08/2021	03/09/2021	03/30/2021
CA	CERS HAZ WASTE	CERS HAZ WASTE	CalEPA	01/20/2021	01/20/2021	04/08/2021
CA	PFAS	PFAS Contamination Site Location Listing	State Water Resources Control Board	12/07/2020	12/08/2020	02/22/2021
HIS	TORICAL USE RECORDS					
US	EDR MGP	EDR Proprietary Manufactured Gas Plants	EDR, Inc.			
US	EDR Hist Auto	EDR Exclusive Historical Auto Stations	EDR, Inc.			
US	EDR Hist Cleaner	EDR Exclusive Historical Cleaners	EDR, Inc.			
cou	JNTY RECORDS					
CA		Contaminated Sites	Alameda County Environmental Health Services	01/09/2019	01/11/2019	03/05/2019
CA	UST ALAMEDA	Underground Tanks	Alameda County Environmental Health Services	03/17/2021	03/18/2021	03/25/2021
-	CUPA AMADOR	CUPA Facility List	Amador County Environmental Health	02/02/2021	02/04/2021	04/23/2021
CA		CUPA Facility Listing	Public Health Department	04/21/2017	04/25/2017	08/09/2017
CA	CUPA CALVERAS	CUPA Facility Listing	Calveras County Environmental Health	12/15/2020	12/16/2020	12/24/2020
CA	CUPA COLUSA	CUPA Facility List	Health & Human Services	04/06/2020	04/23/2020	07/10/2020
CA	SL CONTRA COSTA	Site List	Contra Costa Health Services Department	01/25/2020	01/26/2021	04/16/2021
	CUPA DEL NORTE	CUPA Facility List	Del Norte County Environmental Health Divisio	12/17/2020	01/28/2021	04/16/2021
CA	CUPA EL DORADO	CUPA Facility List	El Dorado County Environmental Management Dep	10/22/2020	11/03/2020	01/20/2021
-	CUPA FRESNO	CUPA Resources List	Dept. of Community Health	01/14/2021	01/15/2021	04/05/2021
04				01/17/2021	01/10/2021	0-100/2021

01/22/2018 01/24/2018 03/14/2018

11/18/2020 11/19/2020 02/04/2021

01/19/2021 01/20/2021 04/08/2021

Glenn County Air Pollution Control District

Humboldt County Environmental Health

San Diego Border Field Office

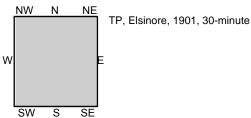
St	Acronym	Full Name	Government Agency	Gov Date	Arvl. Date	Active Date
CA	CUPA INYO	CUPA Facility List	Inyo County Environmental Health Services	04/02/2018	04/03/2018	06/14/2018
CA	CUPA KERN	CUPA Facility List	Kern County Public Health	10/29/2020	10/30/2020	01/15/2021
CA	UST KERN	Underground Storage Tank Sites & Tank Listing	Kern County Environment Health Services Depar	01/19/2021	01/21/2021	01/28/2021
CA	CUPA KINGS	CUPA Facility List	Kings County Department of Public Health	12/03/2020	01/26/2021	04/14/2021
CA	CUPA LAKE	CUPA Facility List	Lake County Environmental Health	02/10/2021	02/12/2021	03/11/2021
	CUPA LASSEN	CUPA Facility List	Lassen County Environmental Health	07/31/2020	08/21/2020	11/09/2020
	AOCONCERN	Key Areas of Concerns in Los Angeles County	·····	03/30/2009	03/31/2009	10/23/2009
CA	HMS LOS ANGELES	HMS: Street Number List	Department of Public Works	01/11/2021	01/12/2021	03/25/2021
CA	LF LOS ANGELES	List of Solid Waste Facilities	La County Department of Public Works	01/11/2021	01/12/2021	03/26/2021
CA	LF LOS ANGELES CITY	City of Los Angeles Landfills	Engineering & Construction Division	12/31/2019	08/17/2020	11/05/2020
CA	LOS ANGELES AST	Active & Inactive AST Inventory	Los Angeles Fire Department	06/01/2019	06/25/2019	08/22/2019
CA	LOS ANGELES CO LF METHANE	Methane Producing Landfills	Los Angeles County Department of Public Works	02/04/2021	04/16/2021	04/21/2021
CA	LOS ANGELES HM	Active & Inactive Hazardous Materials Inventory	Los Angeles Fire Department	06/01/2019	06/25/2019	08/22/2019
CA	LOS ANGELES UST	Active & Inactive UST Inventory	Los Angeles Fire Department	06/01/2019	06/25/2019	08/22/2019
CA	SITE MIT LOS ANGELES	Site Mitigation List	Community Health Services	10/19/2020	01/12/2021	03/26/2021
CA	UST EL SEGUNDO	City of El Segundo Underground Storage Tank	City of El Segundo Fire Department	01/21/2017		05/10/2017
CA	UST LONG BEACH	City of Long Beach Underground Storage Tank	City of Long Beach Fire Department	04/22/2019	04/23/2019	06/27/2019
-	UST TORRANCE	City of Torrance Underground Storage Tank	City of Torrance Fire Department	09/11/2020	10/07/2020	12/23/2020
CA	CUPA MADERA	CUPA Facility List	Madera County Environmental Health	08/10/2020	08/12/2020	10/23/2020
	UST MARIN	Underground Storage Tank Sites	Public Works Department Waste Management	09/26/2018	10/04/2018	11/02/2018
CA	UST MENDOCINO	Mendocino County UST Database	Department of Public Health	12/21/2020	12/21/2020	03/10/2021
	CUPA MERCED	CUPA Facility List	Merced County Environmental Health	02/04/2021	02/09/2021	02/18/2021
CA	CUPA MONO	CUPA Facility List	Mono County Health Department	11/16/2020	11/23/2020	02/08/2021
CA	CUPA MONTEREY	CUPA Facility Listing	Monterey County Health Department	01/08/2021	01/12/2021	03/25/2021
CA	LUST NAPA	Sites With Reported Contamination	Napa County Department of Environmental Manag	01/09/2017		03/02/2017
CA	UST NAPA	Closed and Operating Underground Storage Tank Sites	Napa County Department of Environmental Manag	09/05/2019	09/09/2019	10/31/2019
CA	CUPA NEVADA	CUPA Facility List	Community Development Agency	02/03/2021	02/04/2021	04/23/2021
CA	IND_SITE ORANGE	List of Industrial Site Cleanups	Health Care Agency	02/01/2021	02/04/2021	04/23/2021
CA	LUST ORANGE	List of Underground Storage Tank Cleanups	Health Care Agency	09/01/2020	11/06/2020	01/26/2021
CA	UST ORANGE	List of Underground Storage Tank Facilities	Health Care Agency	02/01/2021	02/02/2021	04/20/2021
CA	MS PLACER	Master List of Facilities	Placer County Health and Human Services	11/24/2020	11/24/2020	11/25/2020
CA	CUPA PLUMAS	CUPA Facility List	Plumas County Environmental Health	03/31/2019	04/23/2019	06/26/2019
CA	LUST RIVERSIDE	Listing of Underground Tank Cleanup Sites	Department of Environmental Health	01/13/2021	01/14/2021	03/10/2021
CA	UST RIVERSIDE	Underground Storage Tank Tank List	Department of Environmental Health	01/13/2021	01/14/2021	03/10/2021
CA	CS SACRAMENTO	Toxic Site Clean-Up List	Sacramento County Environmental Management	02/18/2020	03/31/2020	06/15/2020
CA	ML SACRAMENTO	Master Hazardous Materials Facility List	Sacramento County Environmental Management	02/24/2020	03/31/2020	06/17/2020
CA	CUPA SAN BENITO	CUPA Facility List	San Benito County Environmental Health	10/28/2020	10/30/2020	01/15/2021
CA	PERMITS SAN BERNARDINO	Hazardous Material Permits	San Bernardino County Fire Department Hazardo	11/16/2020	11/18/2020	02/04/2021
CA	HMMD SAN DIEGO	Hazardous Materials Management Division Database	Hazardous Materials Management Division	11/30/2020	12/01/2020	02/16/2021
CA	LF SAN DIEGO	Solid Waste Facilities	Department of Health Services	10/01/2020	11/23/2020	02/08/2021
CA	SAN DIEGO CO LOP	Local Oversight Program Listing	Department of Environmental Health	07/14/2020	07/16/2020	09/29/2020
CA	SAN DIEGO CO SAM	Environmental Case Listing	San Diego County Department of Environmental	03/23/2010	06/15/2010	07/09/2010
CA	CUPA SAN FRANCISCO CO	CUPA Facility Listing	San Francisco County Department of Environmen	11/05/2020	11/06/2020	01/27/2021
CA	LUST SAN FRANCISCO	Local Oversite Facilities	Department Of Public Health San Francisco Cou	09/19/2008	09/19/2008	09/29/2008
CA	UST SAN FRANCISCO	Underground Storage Tank Information	Department of Public Health	11/05/2020	11/06/2020	01/26/2021
CA	UST SAN JOAQUIN	San Joaquin Co. UST	Environmental Health Department	06/22/2018	06/26/2018	07/11/2018
CA	CUPA SAN LUIS OBISPO	CUPA Facility List	San Luis Obispo County Public Health Departme	11/12/2020	11/13/2020	02/01/2021

St	Acronym	Full Name	Government Agency	Gov Date	Arvl. Date	Active Date
CA	BI SAN MATEO	Business Inventory	San Mateo County Environmental Health Service	02/20/2020	02/20/2020	04/24/2020
CA	LUST SAN MATEO	Fuel Leak List	San Mateo County Environmental Health Service	03/29/2019	03/29/2019	05/29/2019
CA	CUPA SANTA BARBARA	CUPA Facility Listing	Santa Barbara County Public Health Department	09/08/2011	09/09/2011	10/07/2011
CA	CUPA SANTA CLARA	Cupa Facility List	Department of Environmental Health	11/20/2020	11/23/2020	02/05/2021
CA	HIST LUST SANTA CLARA	HIST LUST - Fuel Leak Site Activity Report	Santa Clara Valley Water District	03/29/2005	03/30/2005	04/21/2005
CA	LUST SANTA CLARA	LOP Listing	Department of Environmental Health	03/03/2014	03/05/2014	03/18/2014
CA	SAN JOSE HAZMAT	Hazardous Material Facilities	City of San Jose Fire Department	11/03/2020	11/05/2020	01/26/2021
CA	CUPA SANTA CRUZ	CUPA Facility List	Santa Cruz County Environmental Health	01/21/2017	02/22/2017	05/23/2017
CA	CUPA SHASTA	CUPA Facility List	Shasta County Department of Resource Manageme	06/15/2017	06/19/2017	08/09/2017
CA	LUST SOLANO	Leaking Underground Storage Tanks	Solano County Department of Environmental Man	06/04/2019	06/06/2019	08/13/2019
CA	UST SOLANO	Underground Storage Tanks	Solano County Department of Environmental Man	12/03/2020	12/03/2020	02/18/2021
CA	CUPA SONOMA	Cupa Facility List	County of Sonoma Fire & Emergency Services De	12/15/2020	12/16/2020	12/23/2020
CA	LUST SONOMA	Leaking Underground Storage Tank Sites	Department of Health Services	01/05/2021	01/06/2021	03/18/2021
CA	CUPA STANISLAUS	CUPA Facility List	Stanislaus County Department of Ennvironmenta	10/01/2020	10/06/2020	12/22/2020
CA	UST SUTTER	Underground Storage Tanks	Sutter County Environmental Health Services	11/23/2020	11/24/2020	02/10/2021
CA	CUPA TEHAMA	CUPA Facility List	Tehama County Department of Environmental Hea	01/13/2021	01/14/2021	04/06/2021
CA	CUPA TRINITY	CUPA Facility List	Department of Toxic Substances Control	01/19/2021	01/20/2021	04/08/2021
CA	CUPA TULARE	CUPA Facility List	Tulare County Environmental Health Services D	02/02/2021	02/04/2021	04/23/2021
CA	CUPA TUOLUMNE	CUPA Facility List	Divison of Environmental Health	04/23/2018	04/25/2018	06/25/2018
CA	BWT VENTURA	Business Plan, Hazardous Waste Producers, and Operating Unde	Ventura County Environmental Health Division	12/28/2020	01/29/2021	04/22/2021
CA	LF VENTURA	Inventory of Illegal Abandoned and Inactive Sites	Environmental Health Division	12/01/2011	12/01/2011	01/19/2012
CA	LUST VENTURA	Listing of Underground Tank Cleanup Sites	Environmental Health Division	05/29/2008	06/24/2008	07/31/2008
CA	MED WASTE VENTURA	Medical Waste Program List	Ventura County Resource Management Agency	03/29/2021	04/21/2021	04/23/2021
CA	UST VENTURA	Underground Tank Closed Sites List	Environmental Health Division	03/01/2021	03/09/2021	03/31/2021
CA	UST YOLO	Underground Storage Tank Comprehensive Facility Report	Yolo County Department of Health	12/21/2020	12/23/2020	01/04/2021
CA	CUPA YUBA	CUPA Facility List	Yuba County Environmental Health Department	01/26/2021	01/28/2021	02/03/2021

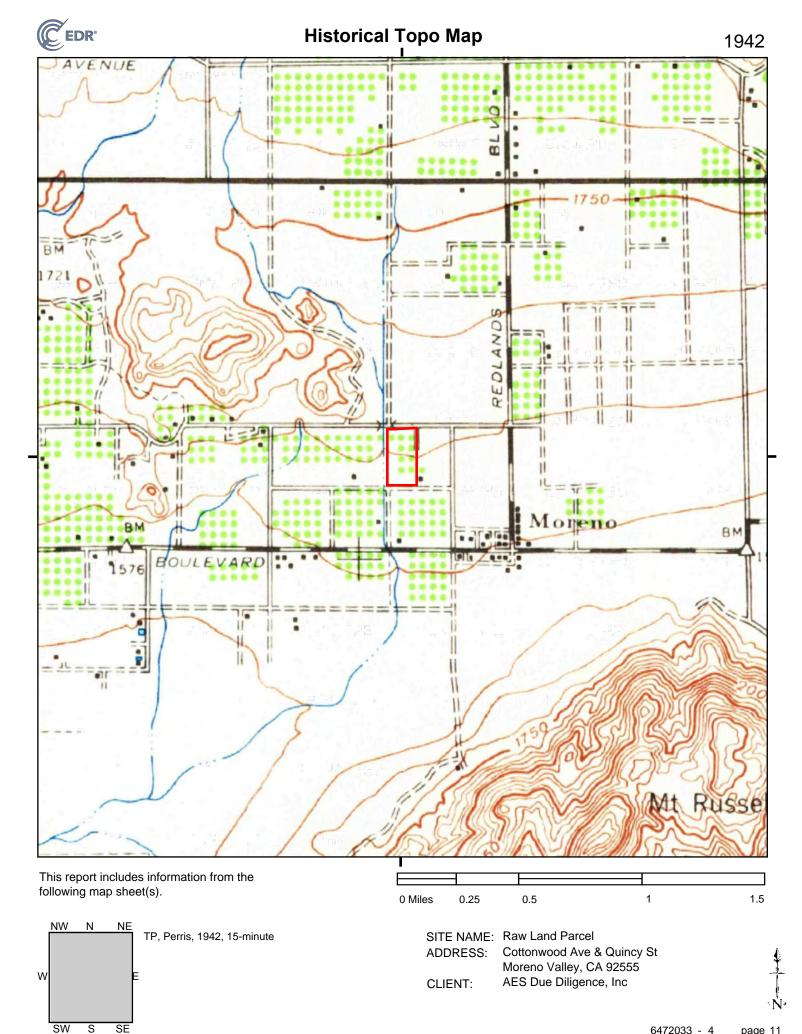
STREET AND ADDRESS INFORMATION

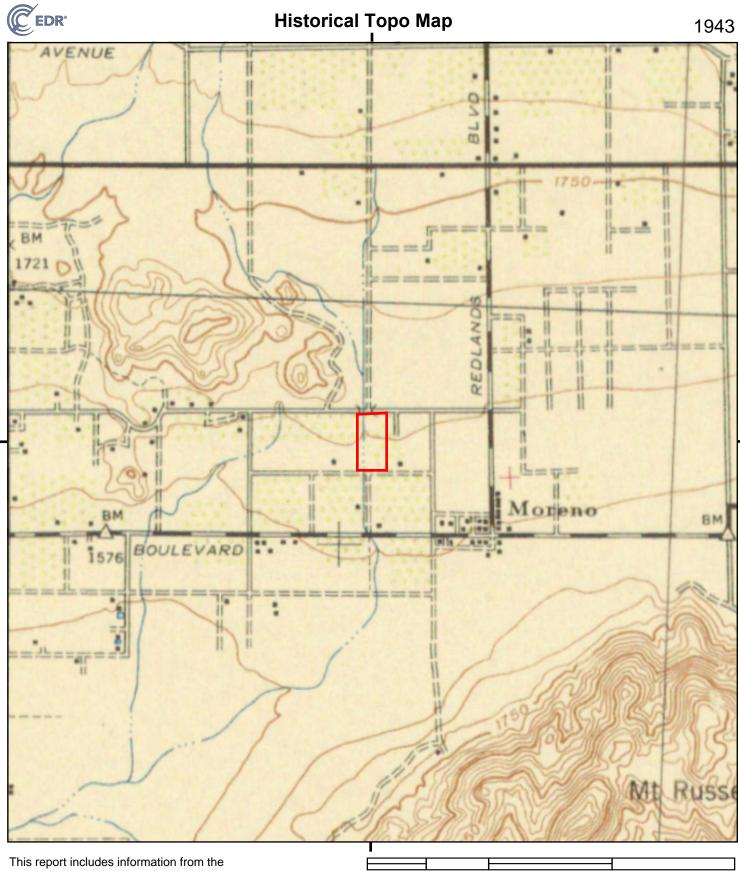
© 2015 TomTom North America, Inc. All rights reserved. This material is proprietary and the subject of copyright protection and other intellectual property rights owned by or licensed to Tele Atlas North America, Inc. The use of this material is subject to the terms of a license agreement. You will be held liable for any unauthorized copying or disclosure of this material.

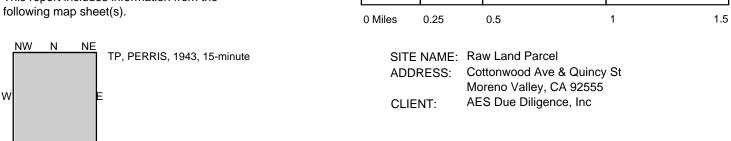










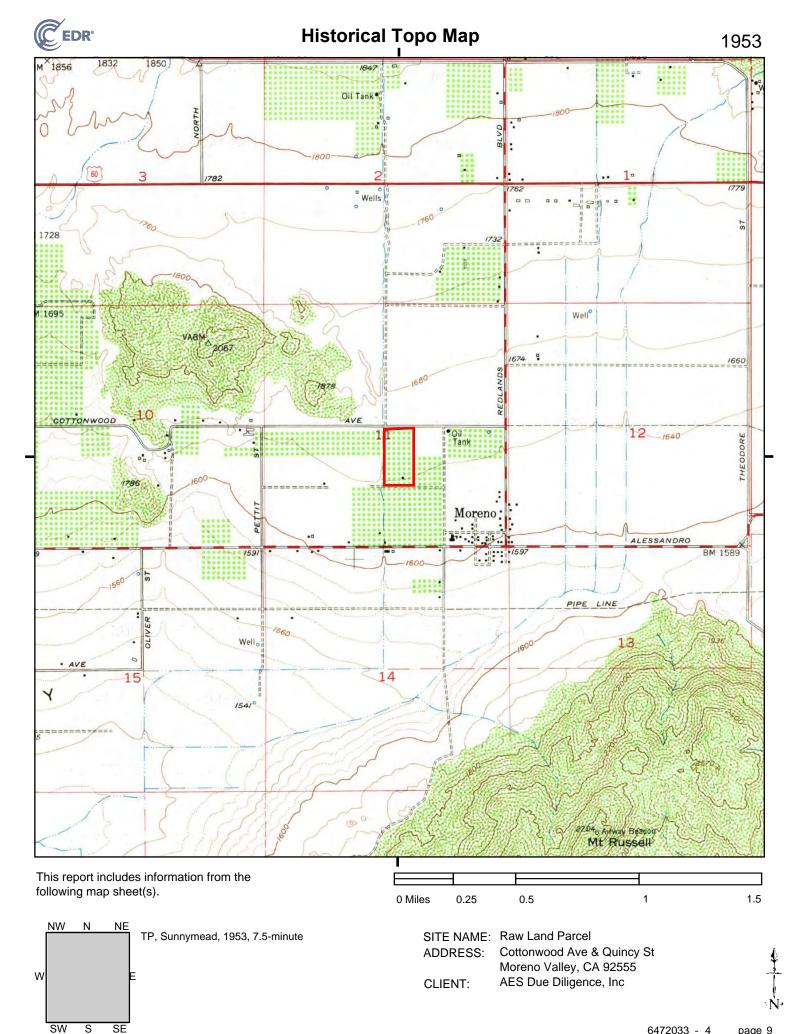


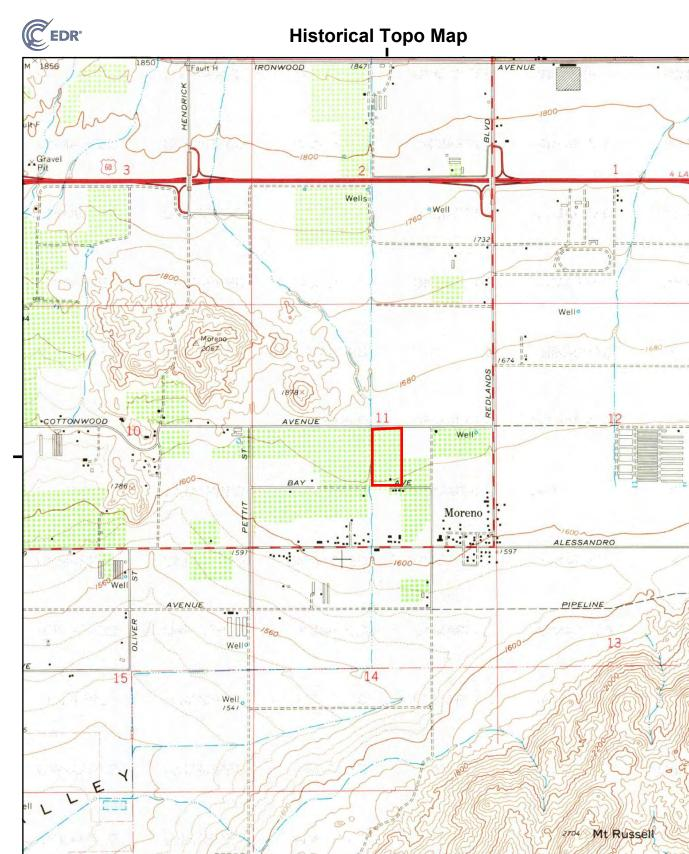
W

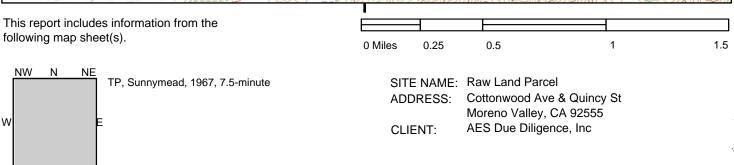
SW

S

SE







SW

S

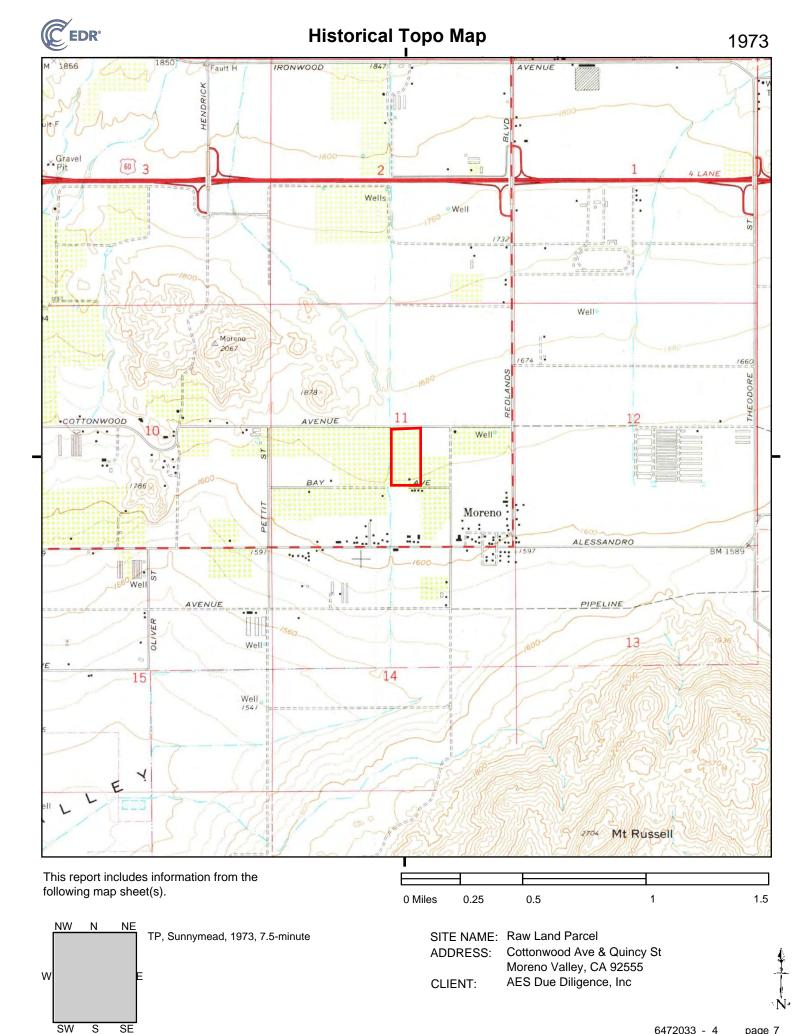
SE

1967

660

THEODORE

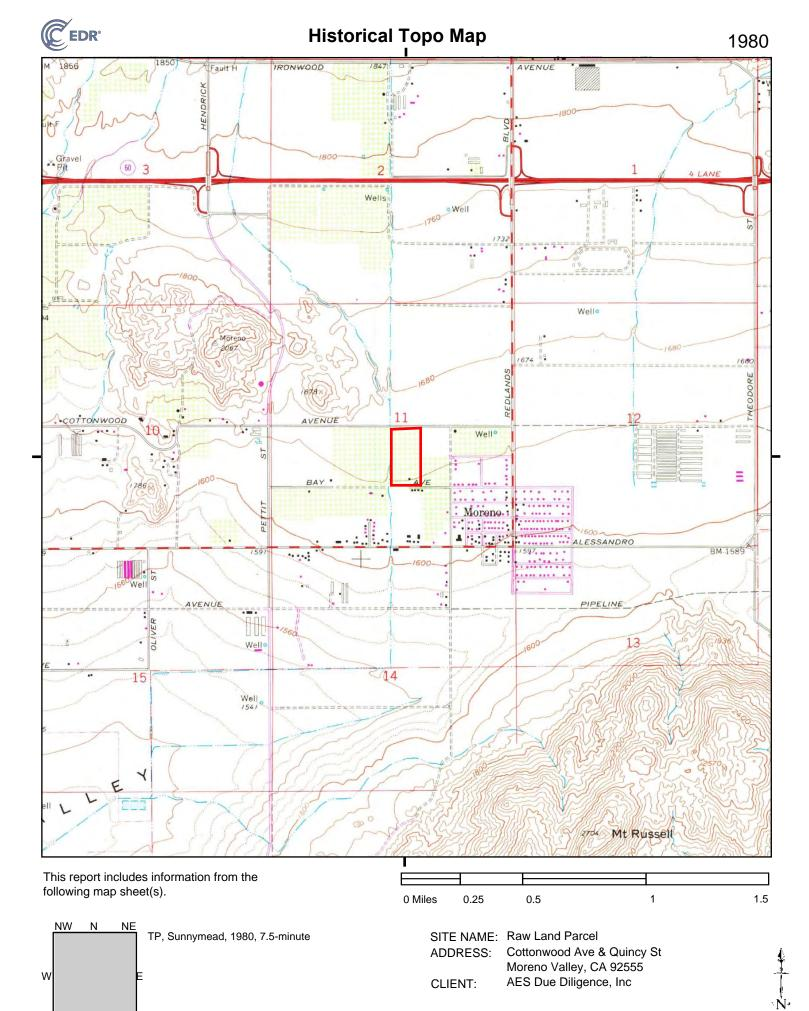
BM 1589



S

SE

6472033 - 4 page 7

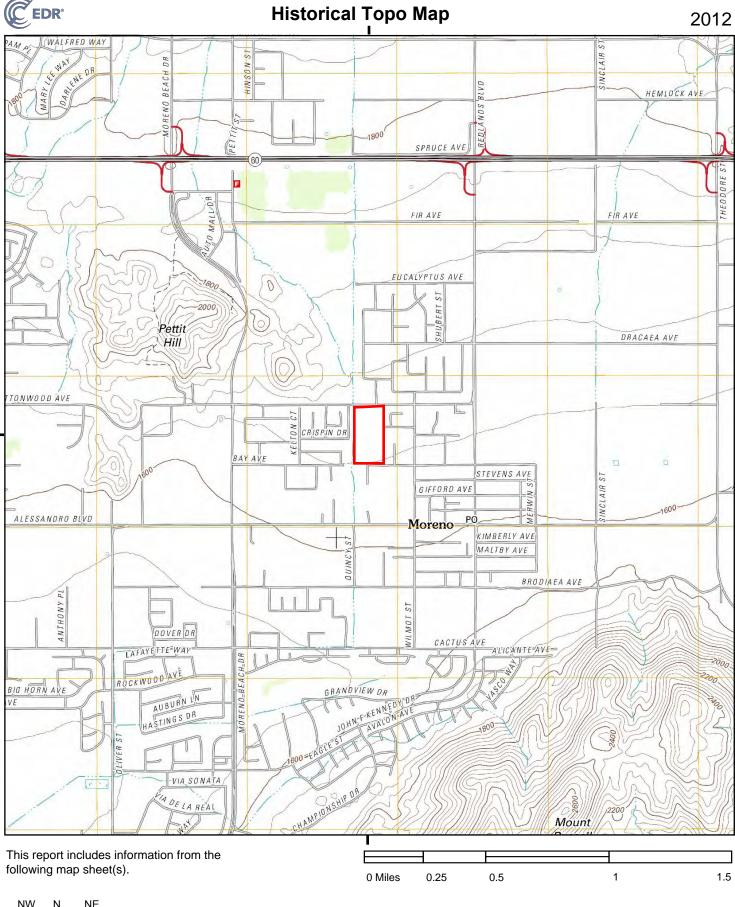


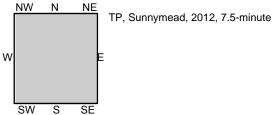
SW

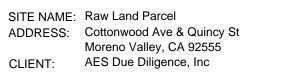
S

SE

6472033 - 4 page 6











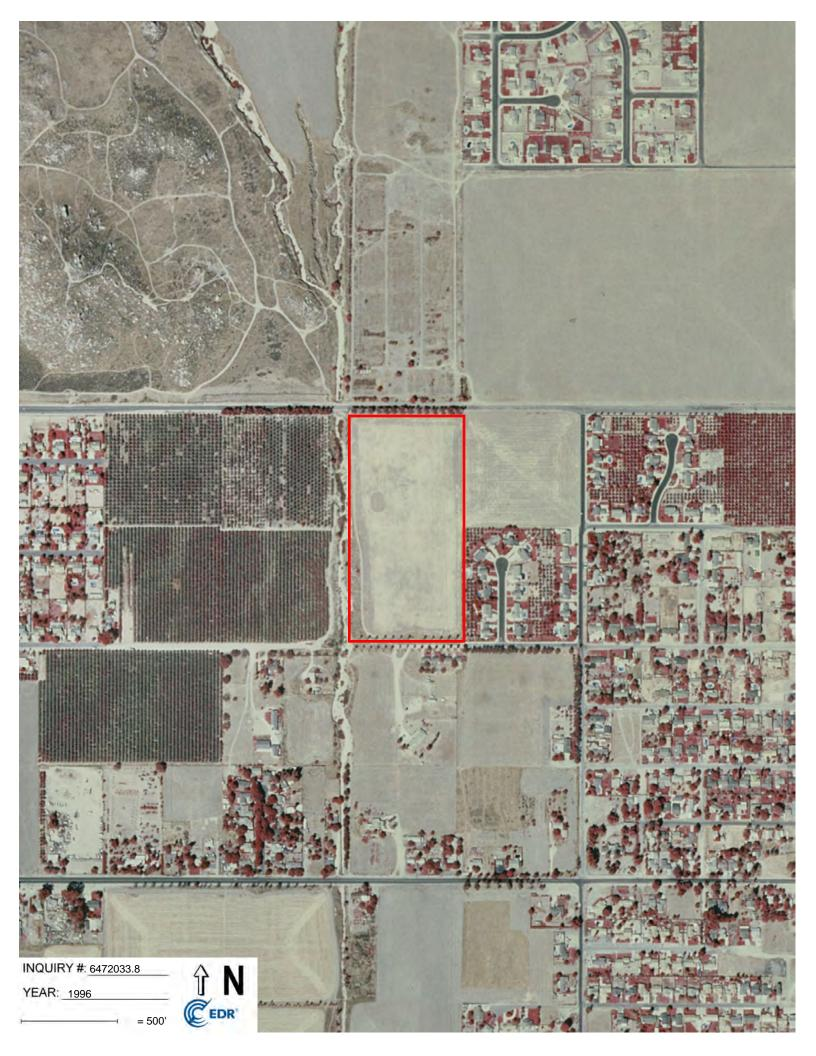


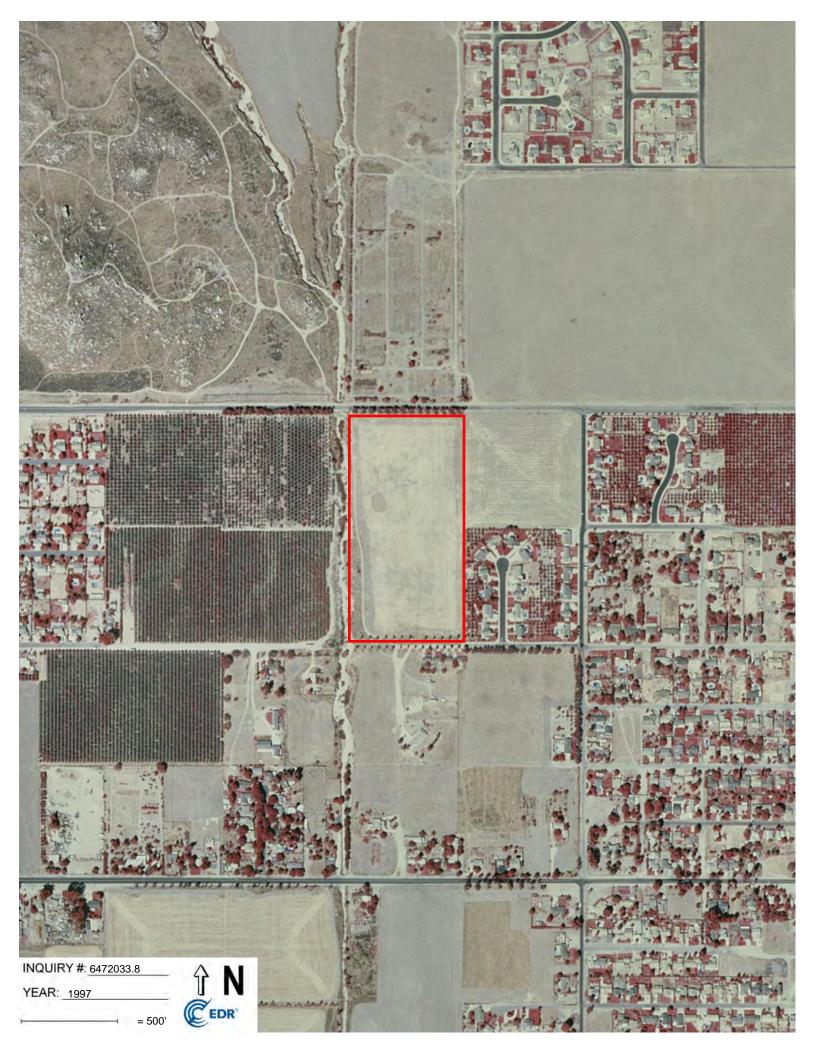






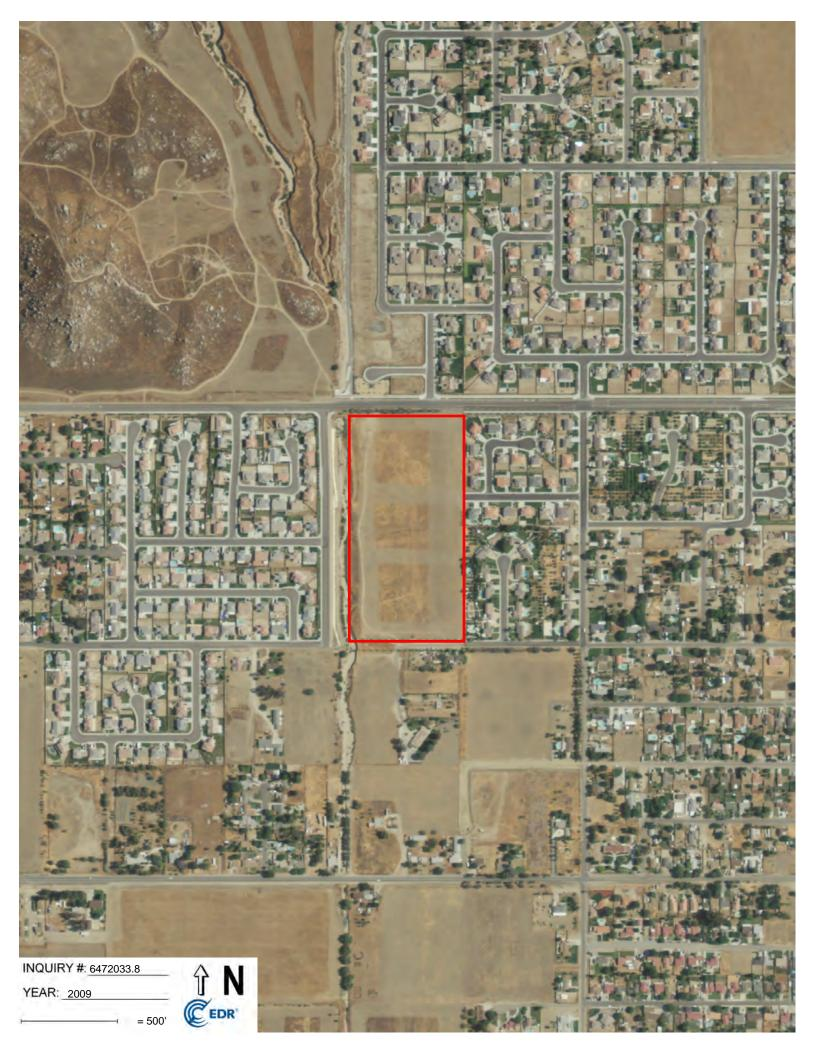


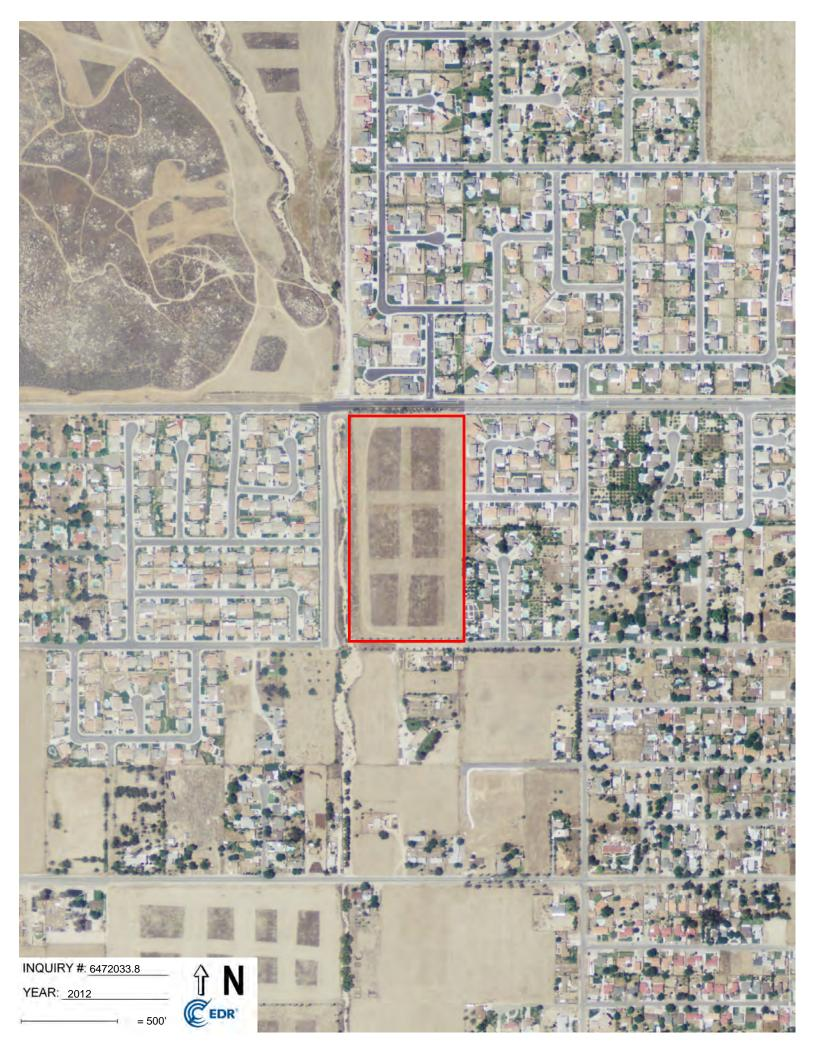




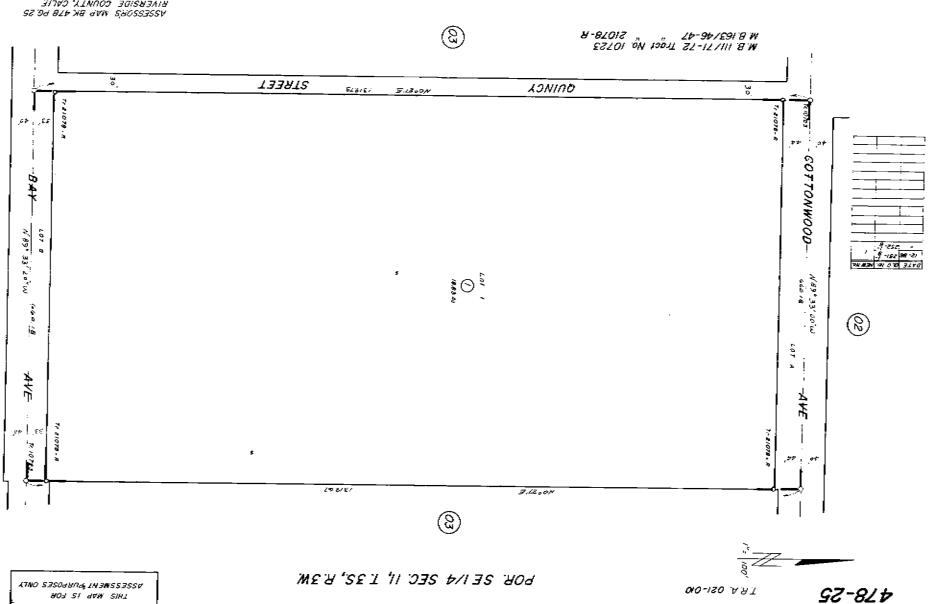












F

MЭ ALL CALLE COUNTY, CALIF RIVERSIDE COUNTY, CALIF ASSESSOR'S MAP BK 478 PC.25

 $\binom{0}{4}$

5

£0-82\$

Ŧ

F 1

OBEL HONAM

Client#: 1251793								303AESDUE					
ACORD _™ CERT				FIFICATE OF LIAB								DATE (MM/DD/YYYY) 1/04/2021	
THIS CERTIFICATE IS ISSUED AS A MATTER OF INFORMATION ONLY AND CONFERS NO RIGHTS UPON THE CERTIFICATE HOLDER. THIS CERTIFICATE DOES NOT AFFIRMATIVELY OR NEGATIVELY AMEND, EXTEND OR ALTER THE COVERAGE AFFORDED BY THE POLICIES BELOW. THIS CERTIFICATE OF INSURANCE DOES NOT CONSTITUTE A CONTRACT BETWEEN THE ISSUING INSURER(S), AUTHORIZED REPRESENTATIVE OR PRODUCER, AND THE CERTIFICATE HOLDER.													
lf	IMPORTANT: If the certificate holder is an ADDITIONAL INSURED, the policy(ies) must have ADDITIONAL INSURED provisions or be endorsed. If SUBROGATION IS WAIVED, subject to the terms and conditions of the policy, certain policies may require an endorsement. A statement on this certificate does not confer any rights to the certificate holder in lieu of such endorsement(s).												
PRO	DUCE	R					CONTA NAME:	CONTACT Tonya Moceri					
McGriff Insurance Services								PHONE (A/C, No, Ext): 619 525-2859 FAX (A/C, No): 888 328-1312					
750 B Street Suite 2400								E-MAIL ADDRESS: tonya.moceri@mcgriff.com					
San Diego, CA 92101								INSURER(S) AFFORDING COVERAGE					
619 231-1010								INSURER A : Travelers Property Casualty Co of Amer 2					
INSURED								INSURER B : Travelers Indemnity Co of CT					
AES Due Diligence Inc. 4542 Ruffner Street, Suite 330								INSURER C : Evanston Insurance Company					
		San Diego, C		330		-	INSURER D :						
		San Diego, C	JA 92111				INSURER E :						
							INSURER F :						
		AGES				NUMBER:	REVISION NUMBER:						
THIS IS TO CERTIFY THAT THE POLICIES OF INSURANCE LISTED BELOW HAVE BEEN ISSUED TO THE INSURED NAMED ABOVE FOR THE POLICY PERIOD INDICATED. NOTWITHSTANDING ANY REQUIREMENT, TERM OR CONDITION OF ANY CONTRACT OR OTHER DOCUMENT WITH RESPECT TO WHICH THIS CERTIFICATE MAY BE ISSUED OR MAY PERTAIN, THE INSURANCE AFFORDED BY THE POLICIES DESCRIBED HEREIN IS SUBJECT TO ALL THE TERMS, EXCLUSIONS AND CONDITIONS OF SUCH POLICIES. LIMITS SHOWN MAY HAVE BEEN REDUCED BY PAID CLAIMS.													
INSR LTR		TYPE OF INSU	RANCE	ADDL INSR		POLICY NUMBER		POLICY EFF (MM/DD/YYYY)	POLICY EXP (MM/DD/YYYY)	LI	MITS		
Α	Χ	COMMERCIAL GENER				6805H959585		01/01/2021	01/01/2022	EACH OCCURRENCE	\$1,00	0,000	
В		CLAIMS-MADE	X OCCUR			6805H959500		01/01/2021	01/01/2022	DAMAGE TO RENTED PREMISES (Ea occurrence)	\$1,00	0,000	
										MED EXP (Any one person)	\$10,0	00	
										PERSONAL & ADV INJURY	\$1,00	0,000	
	GEN									GENERAL AGGREGATE	\$2,00	0,000	
		POLICY PRO- JECT	X LOC							PRODUCTS - COMP/OP AG		0,000	
		OTHER:									\$		
Α	AUTOMOBILE LIABILITY ANY AUTO OWNED SCHEDULED				6805H959585	01/01/2021		01/01/2022	COMBINED SINGLE LIMIT (Ea accident) BODILY INJURY (Per persor	IJURY (Per person) \$			
	X	OWNED AUTOS ONLY HIRED AUTOS ONLY	AUTOS NON-OWNED AUTOS ONLY							BODILY INJURY (Per accide PROPERTY DAMAGE (Per accident)	nt) \$ \$ \$		
Α	Х	UMBRELLA LIAB	X OCCUR			CUP7617Y771		01/01/2021	01/01/2022	EACH OCCURRENCE	•	0,000	
~	~	EXCESS LIAB	CLAIMS-MADE					01/01/2021	01/01/2022	AGGREGATE		0,000	
			ON \$10,000							AGOREGATE	\$0,00	0,000	
Α	WORKERS COMPENSATION AND EMPLOYERS' LIABILITY ANY PROPRIETOR/PARTNER/EXECUTIVE OFFICER/MEMBER EXCLUDED?		N (A		UB9J126746	01/01/2021	01/01/2022	X PER OT STATUTE EF					
									E.L. EACH ACCIDENT \$1,000,000		0,000		
	(Mandatory in NH)		N/A	N/A					E.L. DISEASE - EA EMPLOYEE \$1,000,000				
	If yes, describe under DESCRIPTION OF OPERATIONS below									E.L. DISEASE - POLICY LIMIT \$1,000,000			
C Prof E&O Liab					MKLV7PL0004021	02/01/2020	02/01/2020	02/01/2021	\$2,000,000 Each (laim			
	Claims Made					\$2,000,000 Aggregate							
	Lin	nit Incl Defens								\$25,000 Ded/Clain	n		
DESCRIPTION OF OPERATIONS / LOCATIONS / VEHICLES (ACORD 101, Additional Remarks Schedule, may be attached if more space is required) This certificate has been issued as Evidence of Insurance. Coverage only and is not to be reproduced.													
CEF	TIF	ICATE HOLDER					CANCELLATION						
AES Due Diligence Inc. 4542 Ruffner Street, Suite 330 San Diego, CA 92111								SHOULD ANY OF THE ABOVE DESCRIBED POLICIES BE CANCELLED BEFORE THE EXPIRATION DATE THEREOF, NOTICE WILL BE DELIVERED IN ACCORDANCE WITH THE POLICY PROVISIONS.					
							AUTHORIZED REPRESENTATIVE						
							John S. Kill						

© 1988-2015 ACORD CORPORATION. All rights reserved.
The ACORD name and logo are registered marks of ACORD TOMOC



CORPORATE OFFICE 4542 Ruffner Street Suite 330 San Diego, CA 92111

Phone: (858) 569-0211 Fax: (858) 569-0275 dallen@aesdd.com bpresta@aesdd.com

Southern California Phone: (949) 363-0058 Fax: (949) 363-0059 swilliams@aesdd.com

Northern California Phone (707) 996-5529 Fax: (707) 996-5534 rsawyer@aesdd.com

 Mountain States

 Phone/Fax: (303) 648-9897

 Cell:
 (303) 506-0076

 rffillmore@aesdd.com

Midwest Region Phone: (847) 498-4780 Fax: (847) 498-5079 wpeden@aesdd.com

Northwest Region

rdonnelly@aesdd.com Phone: (503) 296-0711 Fax: (503) 296-0712

Texas Region

bmckenzie@aesdd.com Phone: (972) 754-0673 Fax: (972) 937-3096 Due Diligence, Inc.

Architectural/Environmental/Seismic Consultants

April 29, 2021

Mr. Oscar Graham Pacifica Investments 333 City Boulevard West Suite 1700 Orange, CA 92868

Letter of Engagement

Project Number 21004025 Undeveloped Land parcel SEC of Quincy and Cottonwood Streets Moreno Valley, CA

Dear Mr. Graham :

In accordance with your request we hereby submit this Letter of Engagement for a Phase 1 Environmental Site Assessment for and upon an undeveloped land parcel at the above named coordinates. Such parcel being 18 acres in size. If acceptable we hereby agree to furnish all required services to complete the above-referenced reports in accordance with current ASTM and Industry Standards. It is agreed that the information provided by AES Due Diligence (AES) is for the exclusive use of Pacifica Investments and a possible lending institution to be named and no other party shall have the right to rely on any services provided by AES without prior written consent. No assignment of this Letter of Engagement and the resulting Reports can be made to any persons or entities not expressly named in this document without the written consent of AES Due Diligence, Inc.

Our Compensation for the services shall be:

- Phase 1 Environmental Site Assessment
- One Lump Sum Fee.....\$2,100.00

Scope of Work Attached*

*During the COVID-19 health care emergency the following changes have been made to our methodology. Please make sure your lender will approve of our approach during this challenging time.

- All interviews will be conducted by telephone.

- Inspection of the building(s) will be with only one knowledgeable person and all social distancing protocols will be observed.

- All municipal records will be researched online and therefore may not be available in a timely manner.

Project Number - 21004025 Undeveloped Land Parcel – Moreno Valley, CA

The indicated fees are based upon the information provided to AES at the time this Letter of Engagement was prepared. Additional services not included in the scope of work will be billed at \$125 per hour. Authorization will be requested prior to undertaking any additional services. Our fees are based upon acceptance of all indicated services and full payment is required 30 days after receipt of the Reports.

Upon receipt of the signed Letter of Engagement, we will proceed to perform the scope of services requested and provide a verbal phone conference within 24 hours of our site visit and follow up with formal written ESA report within 10-12 business days via electronic copy to Pacifica Investments.

AES Due Diligence maintains Professional Liability Insurance in the amount of \$2,000.000.00. AES agrees not to limit or decrease their professional liability under \$2,000,000.00 in their terms & conditions.

The addressee is considered to be the responsible party for payment of our services. If the AES invoice is to be assigned to another party, please have the assignee acknowledge acceptance of the assignment of indebtedness and the subject matter of the project and its subsequent Reports shall not be reassigned, transferred or commuted in any manner to any party without the expressed written consent of AES.

Very truly yours,

AES Due Diligence, Inc.

furalla

Richard M. Allen

Accepted:

By: Oscar Graham

Date: 4-29-21

Oscar Graham, Principal

Professional Profile

Robert Presta Licensed Architect President

EDUCATION

Bachelor of Architecture Magna Cum Laude, University of Houston

Master of Business Administration Pepperdine University

REGISTRATION

Licensed Architect State of California

Licensed Contractor State of California

CONTINUING EDUCATION

Asbestos and Lead Control Hazard

Conduction Historical Research According ASTM Standards & AAI Standards

PROFESSIONAL SUMMARY

- Robert Presta brings over 25 years experience in architecture and real estate to AES Due Diligence.
- Former Regional Manager for a national architectural and engineering consulting firm.
- Due diligence physical surveys of existing properties to determine quality and condition of the structure, equipment, finishes and fixtures, identify items requiring repair or replacement, ADA compliance status; and estimate associated costs.
- Phase One Environmental Site Assessments following ASTM 1527-05 or client standards, including federal and state database searches, on-site observations and screening tests for hazardous materials.
- Review and analysis of construction documents, schedules and budgets for proposed projects.
- On-site monitoring of new construction, renovation and repair work for conformance to documents, quality of workmanship, acceptability of requisition requests and adequacy of remaining funds.
- Held rank of Captain in the U.S. Marine Corps, flew on board F-4B jet fighter aircraft as Radar Intercept Officer.



Professional Profile

STEPHEN J. BAKER HYDROGEOLOGIST

EDUCATION

Bachelor of Art in Geology Ohio State University

REGISTRATION

Registered Geologist States of California and Washington

Certified Hydrogeologist States of California and Washington

CONTINUING EDUCATION

Recycled Water as Drinking Water: Exploring Direct Potable Reuse, April 2017.

Sustainable Groundwater Act and Impacts to the Central Valley of California, February 2017

California Groundwater Law, December 2015

Fractured Rock Conference: State of the Science and Measuring Success in Remediation, September 2004

DNAPLs in Fractured Geologic Media: Monitoring, Remediation & Natural Attenuation, December 1999, National Groundwater Association

Professional Summary

- Founded HydroSolutions of California, Inc. in 1985 as a high tech environmental consulting company that focused on pollution liabilities impacting real estate.
- Developed HydroSolutions of California Baseline programs, copyrighted the Enhanced Pollution Awareness Survey utilized by corporate personnel.
- Contributed to developing the environmental policy for the Federal Home Loan Bank Board that included the tiered environmental phase I and II approach to establishing a base level of due diligence in the lending industry.
- Founding Advisory Board Member of the Cooperative Solution Program, Board of Director for the Institute of Environmental Solutions. Represented environmental consulting for the Program's pilot project assigned by California Governor Wilson during the early 1990s. Worked with four national laboratories, California Department of Toxic Substances, Regional Water Quality Control Board, the land development company and the lender. The property was located in Antioch, California.
- Mr. Baker managed approximately 400 projects of the firm. Potential responsible party investigations, groundwater monitoring programs, site characterization of petroleum, solvents and metals, vapor extraction and bioremediation of soils, well head protection programs, aquifer analysis were some projects performed by Mr. Baker.
- Mr. Baker also supported the company by presenting over three hundred presentations, workshops, classes and seminars for the banking, real estate, academia and land development industries.

Professional Profile

Clay Tudor Associate LICENSED PROFESSIONAL ARCHITECT

EDUCATION

M.S. – Architecture University of California at Los Angeles B.A. – Design Southern Illinois University

REGISTRATION

Licensed Professional Architect State of California

PROFESSIONAL SUMMARY

- Clay Tudor brings over 25 years of experience in architecture and real estate matters to AES Due Diligence.
- Completed over 500 Property Condition Assessments all over the United States.
- Worked on projects over two million square feet.
- Phase One Environmental Site Assessments following ASTM 1527-05 or client standards, including federal and state database searches, on-site observations and screening tests for hazardous materials.

